# Crawley 2024 – 2040: Duty to Cooperate Statement

July 2023



Page Intentionally Left Blank

## Contents

| Acı | ony | ms and Abbreviations   | 6  |
|-----|-----|--|----|
| 1.  | E   | Background   | 7  |
| 1   | .1  | Purpose  | 7  |
| 1   | .2  | Framework for Cooperation  | 7  |
|     |     | Table 1.1: Framework for Cooperation   | 7  |
| 1   | .3  | Adopted Crawley Borough Local Plan 2015 – 2030   | 10 |
|     |     | Table 1.2: Crawley Development Needs 2015 – 2030                                       | 11 |
| 1   | .4  | Progress since 2015  | 12 |
|     | Me  | eeting Crawley's Unmet Housing Needs   | 12 |
|     |     | Table 1.3: Northern West Sussex adopted Local Plan Housing Needs and Housing Provision | 13 |
|     |     | Table 1.4: Meeting Crawley's Total Objectively Assessed Housing Needs 2015 2030        |    |
|     | Me  | eeting Crawley's Unmet Employment Needs  | 14 |
| 2.  | (   | Crawley Local Plan Review  | 15 |
| 2   | 2.1 | Crawley Local Plan Review Context  | 15 |
|     |     | Table 2.1: Local Plan Review Timetable & Key Duty to Cooperate Milestones              | 15 |
| 2   | 2.2 | Framework for Cooperation  | 17 |
| 2   | 2.3 | Crawley Local Plan Review: Updated Housing and Employment Needs                        | 18 |
|     |     | Table 2.2: Change in Objectively Assessed Development Needs for Crawley                | 18 |
|     | Up  | odated Unmet Housing and Employment Needs  | 19 |
|     |     | Table 2.3: Crawley Local Plan Review Anticipated Unmet Needs 2024 – 2040.              | 19 |
|     | Un  | met Infrastructure Needs   | 20 |
|     |     | Table 2.4: Crawley Local Plan Review Anticipated Unmet Infrastructure Needs            | 20 |
|     | Otl | her Key Strategic Matters:   | 21 |
| 3.  | Str | rategic Issues   | 23 |
| 3   | 3.1 | Issue A: Meeting Housing Needs   | 23 |
|     | Ex  | tent of the Issue  | 23 |
|     | (   | Overall Housing Need and Housing Supply  | 23 |
|     | 1   | Needs of Specific Communities within the Borough                                       | 23 |
|     |     | Affordable Housing   | 24 |
|     |     | Table 3.1: Housing and Affordable Housing Needs  | 24 |
|     |     | Self and Custom Build Homes  | 24 |
|     |     | Strategic Housing Provision  | 24 |
|     | Na  | ture of Cooperation  | 26 |
|     |     | Table 3.2: Housing Needs Cooperation   | 27 |
|     | Ou  | utstanding Issues & Ongoing Cooperation  | 30 |

| 3.2 Issue B: Gypsy, Travellers and Travelling Showpeople   | 31            |
|--|---------------|
| Extent of the Issue  | 31            |
| Nature of Cooperation                                      | 31            |
| Table 3.3: Gypsy, Traveller and Travelling Showpeople      | Cooperation31 |
| Outstanding Issues & Ongoing Cooperation                   | 32            |
| 3.3 Issue C: Economic Growth                               | 32            |
| Extent of the Issue  | 32            |
| Nature of Cooperation                                      | 33            |
| Table 3.4: Economic Growth Cooperation                     | 35            |
| Outstanding Issues & Ongoing Cooperation                   | 36            |
| 3.4 Issue D: Gatwick Airport                               | 36            |
| Extent of the Issue  | 36            |
| Nature of Cooperation                                      | 36            |
| Impacts of COVID-19  | 37            |
| Potential Growth of the Airport (Development Consent Order | ·) 37         |
| Airport Parking  | 37            |
| Table 3.5: Gatwick Airport Cooperation                     | 38            |
| Outstanding Issues & Ongoing Cooperation                   | 38            |
| 3.5 Issue E: Key Transport Routes and Sustainable Movemen  | ıt39          |
| Extent of the Issue  | 39            |
| Key Transport Routes                                       | 39            |
| Sustainable Movement                                       | 39            |
| Nature of Cooperation                                      | 39            |
| Table 3.6: Key Transport Routes Cooperation                | 40            |
| Outstanding Issues & Ongoing Cooperation                   | 42            |
| 3.6 Issue F: Flooding and Flood Risk                       | 42            |
| Extent of the Issue  | 42            |
| Nature of Cooperation                                      | 42            |
| Table 3.7: Flooding and Flood Risk Cooperation             | 43            |
| Outstanding Issues & Ongoing Cooperation                   | 44            |
| 3.7 Issue G: Water Resources and Infrastructure            | 44            |
| Extent of the Issue  | 44            |
| Water Supply   | 44            |
| Waste Water Treatment                                      | 44            |
| Nature of Cooperation                                      | 45            |
| Water Supply   | 45            |
| Waste Water Treatment                                      | 46            |

| Tab            | le 3.8: Water Resources Cooperation  | 47  |
|----------------|--|-----|
| Outstandir     | g Issues & Ongoing Cooperation   | 47  |
| 3.8 Issue      | H: Green Infrastructure and Biodiversity   | 48  |
| Extent of the  | ne Issue   | 48  |
| Nature of 0    | Cooperation  | 48  |
| Tab            | le 3.9: Green Infrastructure Cooperation   | 49  |
| Outstandir     | g Issues & Ongoing Cooperation   | 50  |
| • •            | st of Prescribed Bodies and Statutory Consultees   |     |
| • •            | aps  |     |
| Appendix C: St | rategic Joint Working Mechanisms   | 61  |
|                | MR Summary Extracts and Duty to Cooperate Milestone Timelines 201 additional information from 2021 – 2023) |     |
|                | orthern West Sussex Housing Market Area Combined Housing Trajecto  |     |
| Appendix F: Su | ımmary of Joint Evidence Base Documents  | 112 |
|                |  |     |
| Table of Addit | ional Appendices   |     |
| Appendix G:    | Responses from Prescribed Bodies to the Local Plan Review  |     |
| Appendix H:    | Crawley Borough Council Unmet Needs Letter (January 2020)  |     |
| Appendix I:    | Responses to Unmet Needs Letter (January 2020)   |     |
| Appendix J:    | Crawley Borough Council Duty to Cooperate Statement and Unmet Needs Letter (April 2023)                    |     |
| Appendix K:    | Responses to Crawley Borough Council April 2023 Letter   |     |
| Appendix L:    | Signed Statements of Common Ground (separate document)   |     |

## Acronyms and Abbreviations

AMR Authority's Monitoring Report

AONB Area of Outstanding Natural Beauty

CBC Crawley Borough Council

EA Environment Agency

EGA Economic Growth Assessment

dpa Dwellings per Annum
DtC Duty to Cooperate

GAL Gatwick Airport Limited
HDC Horsham District Council
HMA Housing Market Area

HRA Habitats Regulations Assessment

LEP Local Enterprise Partnership

l/p/d Litres per Person per Day

LSS Local Strategic Statement

MoU Memorandum of Understanding

MSDC Mid Sussex District Council

NPPF National Planning Policy Framework

NWS Northern West Sussex

PPG (National) Planning Practice Guidance
RBBC Reigate and Banstead Borough Council

SA Sustainability Appraisal

SEA Strategic Environmental Assessment SFRA Strategic Flood Risk Assessment

SHMA Strategic Housing Market Assessment

SoCG Statement of Common Ground WSCC West Sussex County Council

## 1. Background

## 1.1 Purpose

- 1.1.1 The Duty to Cooperate establishes a need to plan for cross-boundary strategic issues and places a requirement on planning authorities to work together on such matters. The Duty applies to all local planning authorities, national park authorities and county councils in England, and to a number of other public bodies. The Prescribed Bodies relevant to strategic planning for Crawley are listed in Appendix A.
- 1.1.2 The National Planning Policy Framework (NPPF) provides further guidance on meeting the Duty to Cooperate in plan-making. Effective and on-going joint working should be demonstrated through the preparation and maintenance of Statements of Common Ground (SoCG).
- 1.1.3 Effective cooperation with neighbouring authorities is critical for Crawley because of its primary economic role at the heart of the sub-region and the wider economic and environmental implications relating to Gatwick Airport.
- 1.1.4 Equally cooperation is essential, as due to its compact size, tight borough boundary around the existing urban area, significant physical constraints such as flooding and Area of Outstanding Natural Beauty (AONB), and restrictions due to airport noise and possible future airport expansion, Crawley cannot meet the housing needs of its growing population within its own boundaries in full.
- 1.1.5 This Duty to Cooperate Statement documents the approach the council has taken in meeting the Duty and demonstrates its commitment to effective and on-going joint working as part of the Local Plan Review.

## 1.2 Framework for Cooperation

- 1.2.1 The framework within which cooperation takes place has evolved over the period prior to, during and since the adoption of the existing Local Plan and continues to evolve throughout the Local Plan Review to reflect the particular issues which Crawley Borough Council (CBC) and neighbouring authorities face. References to the different components of this framework and the way they have contributed to the cooperation between CBC and other bodies are included in the main body of this Duty to Cooperate Statement.
- 1.2.2 The following table sets out the main groups and mechanisms in which CBC is an active member in securing a framework in which to address strategic needs and achieve cooperation. Maps indicating the different geographic areas are provided in Appendix B and details of meetings and outcomes from the key cross-boundary strategic groups are set out in Appendix C.

Table 1.1: Framework for Cooperation

|                  |  | •                                      |
|------------------|--|--|
| Group            | Scope  | Members                                |
| Coast to Capital | This is a network of functional economic hubs,   | Business-led partnership between       |
| Local Enterprise | with Gatwick Airport (in the centre of the area) | local authorities and businesses,      |
| Partnership      | and Brighton and Hove (in the south of the       | across the geographic area from East   |
|                  | area) identified as key drivers of economic      | Surrey in the north to Brighton in the |
|                  | activity.  | south and west to Chichester.          |
| Gatwick          | Gatwick Diamond Initiative was established in    | Epsom & Ewell District Council         |
| Diamond Local    | 2003 as a business-led private/public sector     | Crawley Borough Council                |
| Authorities      | partnership.                                     | Horsham District Council               |
|                  | The Gatwick Diamond Local Authorities            | Mid Sussex District Council            |
|                  | continue to meet separately from the Initiative  | Mole Valley District Council           |
|                  | as part of discussing cross-boundary and         | Reigate & Banstead Borough Council     |
|                  | strategic issues.                                | Surrey County Council                  |
|                  |  | Tandridge District Council             |

| Group                                  | Scope   | Members  |
|--|---|--|
| Group West Sussex and Greater Brighton | There are a number of very well established West Sussex county wide groupings, as well as groups which include Greater Brighton. Of particular relevance to the Local Plan has been:  Leaders and Chief Executives of West Sussex County Council and District and Borough Councils.  Greater Brighton Economic Board.  West Sussex and Greater Brighton Strategic Planning Board – consists of Cabinet members responsible for planning and senior officers, and acts as a political forum to discuss issues relating to Duty to Cooperate and other joint planning issues.  West Sussex and Greater Brighton Planning Officers Group – support the work of the Strategic Planning Board and the agenda reflects that of the member group.  Planning Policy Officers Group – shares good practice and updates on Planning | Adur & Worthing Councils Arun District Council Brighton & Hove City Council Chichester District Council Crawley Borough Council East Sussex County Council Horsham District Council Lewes & Eastbourne Councils Mid Sussex District Council South Downs National Park Authority West Sussex County Council   |
| Northern West<br>Sussex<br>Authorities | Policy preparation.  There is a long history of joint working between the three Local Authorities located in the Strategic Housing Market Area which has been identified as covering the northern half of West Sussex.  Meetings and discussions have taken place between Leaders, Chief Executives, Portfolio Holders, Chief Planning Officers and Planning Officers. These include the involvement of West Sussex County Council in its critical infrastructure and countywide planning role.  A number of joint evidence studies have been commissioned and updated over a number of years, including: Strategic Housing Market Area Assessment and its updates and Economic Growth Assessment.  | Crawley Borough Council Horsham District Council Mid Sussex District Council West Sussex County Council  |
| High Weald<br>AONB<br>Partnership      | A partnership which seeks to conserve and enhance the natural beauty of the High Weald Area of Outstanding Natural Beauty. Prepares and maintains the High Weald Management Plan.   | Ashford Borough Council Crawley Borough Council East Sussex County Council Hastings Borough Council Horsham District Council Kent County Council Mid Sussex District Council Rother District Council Sevenoaks District Council Surrey County Council Tandridge District Council Tonbridge & Malling Borough Council Tunbridge Wells Borough Council Wealden District Council West Sussex District Council Natural England |

| Group            | Scope   | Members                             |
|------------------|---|-------------------------------------|
| Sussex Local     | To support a consistent understanding and                     | East Sussex County Council          |
| Nature           | application of Local Nature Recovery across                   | West Sussex County Council          |
| Partnership:     | pan-Sussex Counties. In particular, the                       | Brighton and Hove City Council      |
| Local            | implementation of Biodiversity Net Gain and                   | Adur & Worthing Councils            |
| Authorities      | the development of the two Sussex Local                       | Arun District Council               |
| Network          | Nature Recovery Strategies.                                   | Chichester District Council         |
|                  | , 3   | Crawley Borough Council             |
|                  |   | Eastbourne and Lewes Councils       |
|                  |   | Hastings Borough Council            |
|                  |   | Horsham District Council            |
|                  |   | Mid Sussex District Council         |
|                  |   | Rother District Council             |
|                  |   | South Downs National Park Authority |
|                  |   | Wealden District Council            |
| Groupings        | Gatwick Joint Local Authorities and                           | Crawley Borough Council             |
| established to   | Gatwick Officers Group  | East Sussex County Council          |
| address specific | Gatwick officers droup  | Horsham District Council            |
| issues           |   | Mid Sussex District Council         |
| These include:   |   | Mole Valley District Council        |
| These include.   |   | Reigate & Banstead Borough Council  |
|                  |   | Surrey County Council               |
|                  |   | Tandridge District Council          |
|                  |   | West Sussex County Council          |
|                  |   | Kent County Council (GOG only)      |
|                  |   | (Gatwick Airport Limited)           |
|                  | Ashdown Forest Working Group:                                 | Brighton & Hove City Council        |
|                  | Ashdown Forest Working Group;                                 | Eastbourne Borough Council          |
|                  |   | East Sussex County Council          |
|                  |   | Crawley Borough Council             |
|                  |   | Hastings Borough Council            |
|                  |   | Lewes District Council              |
|                  |   | Mid Sussex District Council         |
|                  |   | Rother District Council             |
|                  |   | South Downs National Park Authority |
|                  |   | Tandridge District Council          |
|                  |   | Tonbridge & Malling Borough Council |
|                  |   | Tunbridge Wells Borough Council     |
|                  |   | Sevenoaks District Council          |
|                  |   | Wealden District Council            |
|                  |   | West Sussex County Council          |
|                  | Lippor Molo Croup & Caturial Water Cycle                      | Natural England                     |
|                  |   | Crawley Borough Council             |
|                  | Upper Mole Group & Gatwick Water Cycle     Study authorities: | Horsham District Council            |
|                  | Study authorities;  | Mid Sussex District Council         |
|                  |   | Reigate & Banstead Borough Council  |
|                  | Cussoy North Mater Pessures 7ens                              | Chichester District Council         |
|                  | Sussex North Water Resource Zone     Executive Reards         | Crawley Borough Council             |
|                  | Executive Board;  | Horsham District Council            |
|                  |   | South Downs National Park Authority |
|                  |   | -                                   |
|                  |   | West Sussex County Council          |
|                  |   | Mid Sussex District Council         |
|                  |   | Environment Agency                  |
|                  |   | Natural England                     |
|                  |   | Southern Water                      |
|                  | <u> </u>  | Defra                               |

| Group            | Scope  | Members                            |
|------------------|--|------------------------------------|
|                  |  | DLUHC                              |
|                  |  | Ofwat                              |
|                  | Arun Valley Rail Station group;                      | Crawley Borough Council            |
|                  |  | Horsham District Council           |
|                  |  | West Sussex County Council Network |
|                  |  | Rail                               |
|                  |  | Department for Transport           |
|                  |  | GTR                                |
|                  |  | Coast to Capital LEP               |
|                  | <ul> <li>West of Crawley strategic sites;</li> </ul> | Crawley Borough Council            |
|                  |  | Horsham District Council           |
|                  |  | West Sussex County Council         |
|                  |  | Homes England                      |
|                  | Gatwick Greenspace partnership.                      | Crawley Borough Council            |
|                  |  | Horsham District Council           |
|                  |  | Mole Valley District Council       |
|                  |  | Reigate & Banstead Borough Council |
|                  |  | Surrey County Council              |
|                  |  | West Sussex County Council         |
|                  |  | Horley Town Council                |
|                  |  | Sussex Wildlife Trust              |
|                  |  | Gatwick Airport Limited            |
| One-to-One       | As required.   | Chichester District Council        |
| discussions      |  | Horsham District Council           |
| with other local |  | Mid Sussex District Council        |
| authorities,     |  | Mole Valley District Council       |
| prescribed       |  | Reigate & Banstead Borough Council |
| bodies and       |  | Tandridge District Council         |
| other            |  | West Sussex County Council         |
| infrastructure   |  | Natural England                    |
| providers        |  | Highways England                   |
|                  |  | Thames Water                       |
|                  |  | Southern Water                     |
|                  |  | SES Water                          |
|                  |  | South East Water                   |
|                  |  | Metrobus                           |
|                  |  | Gatwick Airport<br>NHS             |
|                  |  |                                    |
|                  |  | Network Rail                       |

- 1.3 Adopted Crawley Borough Local Plan 2015 2030
- 1.3.1 The Crawley Borough Local Plan was adopted in December 2015 having been found legally compliant and sound by an independent Planning Inspector following its examination. This included meeting the legal and soundness tests of Duty to Cooperate<sup>1</sup>. In particular, the Inspector noted that:

"Ultimately, Crawley is reliant on others if its needs are to be met in full. As Planning Practice Guidance (PPG) makes clear, the duty to cooperate is not a duty to agree: the decision on whether to accommodate Crawley's unmet need is for neighbouring authorities to make, having regard to the policies of the NPPF and their own particular circumstances. The evidence shows that Crawley has been persistent in identifying the scale of its

<sup>&</sup>lt;sup>1</sup> Report on the Examination into Crawley Borough Local Plan 2015 – 2030, paragraphs 6 – 11, 34, 82, and 115-116 (November 2015)

unmet needs and in asking neighbouring authorities to make appropriate provision..." (paragraph 10), and

"Overall Crawley has adopted a process of continuous engagement with neighbouring authorities in seeking to meet its strategic needs. Whilst is has not yet been able to secure in full the future provision of its unmet needs, there is no compelling evidence that such failure has resulted from the Council not promoting its case with sufficient vigour..." (paragraph 11).

- 1.3.2 The Plan was supported, in its preparation and examination, by a Duty to Cooperate Statement which set out the areas of cross-boundary and strategic importance, and the work done in order to address these across administrative boundaries. These key areas were found to be:
  - Meeting Housing Needs
  - Gypsy, Travellers and Travelling Showpeople
  - Economic Growth
  - Gatwick Airport
  - Key Transport Routes
  - Flooding and Flood Risk
  - Climate Change and Low Carbon Economy
  - Broadband Infrastructure
  - Green Infrastructure
  - Water and Wastewater Infrastructure
- 1.3.3 The Local Plan was found sound despite it not being possible for the borough's full development needs to be accommodated within Crawley's administrative boundaries. Table 1.2 below sets out the planned growth associated with the adopted Plan, and the remaining unmet need at the time of adoption, within the context of Crawley's overall objectively assessed need for the Plan period 2015 to 2030.

|                    | rable 1.2. Gravitey bevelopment recease 2015 |                 |                 |
|--------------------|--|-----------------|-----------------|
|                    | Total Objectively Assessed                   | Local Plan      | Unmet Need      |
|                    | Need over the Plan period                    | Development     | Remaining       |
|                    | (2015 – 2030)                                | Requirement     |                 |
| Housing            | 10,125 dwellings                             | 5,100 dwellings | 5,000 dwellings |
| Employment (B-Use) | 58 hectares                                  | 23 hectares     | 35 hectares     |

Table 1.2: Crawley Development Needs 2015 – 2030

1.3.4 In order to provide clearer indication of how the council intended to address the unmet need, a modification was made to the Plan to insert the following additional wording into Policy H1: Housing Provision:

There will be a remaining unmet housing need, of approximately 5,000 dwellings, arising from Crawley over the Plan period. The council will continue to work closely with its neighbouring authorities, particularly those which form the Northern West Sussex Housing Market Area, in exploring opportunities and resolving infrastructure and environmental constraints in order to meet this need in sustainable locations. This will include continued assessment of potential urban extensions to Crawley.

- 1.3.5 In relation to employment, severe constraints on the availability of developable land in Crawley meant that even the borough's baseline B-class employment needs could not be met. The Local Plan Inspector accepted that the approach with meeting employment needs differed from meeting the borough's housing needs, confirming that:
  - "...I do not accept the argument that the council should be more active at this stage in engaging with other authorities to seek provision of

employment sites outside the borough. If Gatwick remains a single runway airport and safeguarding is lifted, the available land to the south and/or east of the airport is best placed to meet the medium and longer term employment needs of the borough and the wider Gatwick Diamond. This is different to the housing situation, where the amount of land suitable for new homes would not meet the identified needs even if safeguarded is lifted. Clearly the council may have to look to its neighbours to satisfy its employment needs if Gatwick gets a second runway or safeguarding is not lifted, but that is a matter for the review of the Plan following the government's decision."

The Inspector also endorsed the Plan's strategy of protecting and maximising the use of existing employment sites, subject to modified wording that would also support delivery of new employment land as extensions to Manor Royal on land outside of safeguarding.

- 1.4 Progress since 2015
- 1.4.1 The council's continual Duty to Cooperate is monitored and key progress is summarised annually in the Authority's Monitoring Reports<sup>2</sup>. AMR extracts are combined in Appendix D to outline the key Duty to Cooperate Milestones between 2016 and 2022, along with the milestones beyond the published AMRs to July 2023.

Meeting Crawley's Unmet Housing Needs

- 1.4.2 As part of the examinations into the other Local Plans for the Housing Market Area, CBC secured commitments through which the unmet need of Crawley has been accounted for, thereby ensuring Crawley's 2015-2030 anticipated housing need will be accommodated in full within the Northern West Sussex (NWS) Housing Market Area (HMA):
  - Reigate and Banstead Core Strategy, paragraphs 7.4.1 7.4.4 (2013) Reigate and Banstead Borough Council<sup>3</sup>;
  - Horsham District Planning Framework, paragraph 6.3 (2015) Horsham District Council<sup>4</sup>;
  - Mid Sussex District Plan 2014 2031, Policy DP4: Housing and Policy DP5: Planning to Meet Future Housing Need (2018) Mid Sussex District Council<sup>5</sup>.
- 1.4.3 The Planning Inspector for the Horsham District Planning Framework concluded Horsham should try to accommodate roughly half of Crawley's unmet needs<sup>6</sup>. In assessing the overlap between the NWS HMA and that of the coastal authorities to the south and London to the north, he remained unconvinced of any considerable degree of overlap<sup>7</sup> and therefore concluded that there were no additional needs arising from these authorities to be met by the Horsham District Plan.
- 1.4.4 The Planning Inspector for the Mid Sussex District Plan provides a detailed summary of the most up-to-date position in relation to meeting the needs of the HMA, including Coastal West Sussex and Brighton, Surrey and London, and concluded that the first

<sup>&</sup>lt;sup>2</sup> Authority's monitoring report | Crawley GOV

<sup>&</sup>lt;sup>3</sup> http://www.reigate-banstead.gov.uk/download/downloads/id/3073/adopted\_core\_strategy\_july\_2014.pdf

<sup>&</sup>lt;sup>4</sup> https://www.horsham.gov.uk/ data/assets/pdf file/0016/60190/Horsham-District-Planning-Framework-November-2015.pdf

<sup>&</sup>lt;sup>5</sup> https://www.midsussex.gov.uk/media/3406/mid-sussex-district-plan.pdf

<sup>&</sup>lt;sup>6</sup> Report on the Examination into Horsham District Planning Framework, paragraphs 40 and 43 (8 October 2015) Geoff Salter: <a href="https://www.horsham.gov.uk/">https://www.horsham.gov.uk/</a> data/assets/pdf file/0005/80672/HDPF-Inspectors-Report.pdf

<sup>&</sup>lt;sup>7</sup> Report on the Examination into Horsham District Planning Framework, paragraphs 41 and 42 (8 October 2015) Geoff Salter

- priority should be the unmet need arising in the same HMA as Mid Sussex<sup>8</sup> (i.e. the NWS HMA).
- 1.4.5 Table 1.3 below sets out the three authorities' respective adopted Local Plan housing requirements against the adopted objectively assessed housing needs. The table shows that the NWS HMA is close to meeting its own objectively assessed housing needs in full for the adopted Plan periods. Against the annual Plan figure there is a shortfall of 97dwellings per annum (dpa), but when this is considered over full anticipated delivery across the Plan periods, due to the different lengths involved<sup>9</sup>, it results in a total outstanding amount of 527 dwellings, which equates to 35dpa.

| Table 1.3: Northern West Sussex  | adopted Local Plan Hou    | ising Needs and Housi  | ng Provision |
|----------------------------------|---------------------------|------------------------|--------------|
| Table 1.3. Not the H Mest 3033eV | auduleu eucai Fiaii i iuu | ising inccus and nious | HE FIUVISIUH |

|                               | Mid Sussex<br>(Plan Period: 2014<br>– 2031)       | Crawley<br>(Plan Period:<br>2015 – 2030) | Horsham<br>(Plan Period: 2011<br>– 2031) | TOTAL            |
|-------------------------------|---|--|--|------------------|
| Annual Adopted Plan OAN       | 876dpa  | 675dpa                                   | 650dpa                                   | 2,201dpa         |
| Full Adopted Plan<br>OAN      | 14,892 dwellings                                  | 10,125 dwellings                         | 13,000 dwellings                         | 38,017 dwellings |
| Annual Adopted Plan<br>Figure | 876dpa (14/24)<br>1,090dpa (24/31)<br>Ave: 964dpa | 340dpa                                   | 800dpa                                   | 2,104dpa         |
| Full Adopted Plan<br>Figure   | 16,390 dwellings                                  | 5,100 dwellings                          | 16,000 dwellings                         | 37,490 dwellings |

1.4.6 It was recognised through the Mid Sussex District Plan examination that this outstanding amount could be monitored against potential over-delivery in any of the three authority areas. As it is anticipated a shortfall would occur only in the latter part of the Plan period, this would be addressed through the District and Local Plan reviews. Table 1.4 shows how this is currently being anticipated as being addressed through planned over-delivery within Crawley's borough boundaries.

Table 1.4: Meeting Crawley's Total Objectively Assessed Housing Needs 2015 – 2030

|  | Dwellings            |                          |
|--|----------------------|--------------------------|
|  | Local Plan Provision | Crawley AMR<br>Provision |
| OAN for period 2015 – 2030                                   | 10,125               | 10,125                   |
| Crawley Local Plan 2015 – 2030                               | 5,100                |                          |
| Projected Provision in Crawley AMR 2015 – 2030 <sup>10</sup> |                      | 6,538                    |
| Contribution from Mid Sussex District Plan                   | 1,498                | 1,498                    |
| Contribution from Horsham Planning Policy Framework          | 3,000                | 3,000                    |
| Totals   | 9,598                | 10,036                   |
| Shortfall/Surplus against OAN 2015 – 2030                    | -527                 | +911                     |

1.4.7 Through the examination processes, the timetables for delivery across the housing market area were considered and resulted in complementary housing trajectories and allowed for stepped delivery: for Crawley, the frontloading of housing delivery and, for Mid Sussex, the 'stepping up' of delivery after the first ten years of the District Plan (see Appendix E).

<sup>&</sup>lt;sup>8</sup> Report on the Examination of the Mid Sussex District Plan 2014-2031, paragraphs 21 – 28 (12 March 2018) Jonathan Bore Inspector's Report on the District Plan (179kB PDF)

<sup>&</sup>lt;sup>9</sup> Specific Plan Periods relate to: Crawley Local Plan 2015 – 2030 (the backlog immediately prior to 2015, 2012-2015, is included in the projection over the Plan period); Horsham District Planning Framework 2011 – 2031; Mid Sussex District Plan 2014 - 2031

<sup>&</sup>lt;sup>10</sup> Crawley Borough Local Plan Authority Monitoring Report 2018/19: Housing Trajectory, page 49: <u>Crawley Authority Monitoring Report 2018/19</u>

- 1.4.8 On this basis, the full adopted housing need across the housing market area for the current Local Plans was being met, and Crawley's unmet need figure was accounted for within the adopted Local Plans for Mid Sussex and Horsham districts.
- 1.4.9 Crawley has a five year land supply of housing and has continually exceeded the Housing Delivery Test in 2018<sup>11</sup>, 2019<sup>12</sup>, 2020<sup>13</sup> and 2021<sup>14</sup> at 181%, 235%, 252% and 406% respectively.

Meeting Crawley's Unmet Employment Needs

- 1.4.10 The government accepted the conclusions of the Airports Commission work and published the Airports National Policy Statement supporting a new runway at Heathrow in June 2018. However, this was legally challenged and uncertainty remained over the requirement for continued safeguarding at Gatwick so there has been no opportunity to review this until the current Local Plan Review.
- 1.4.11 In 2019, Reigate and Banstead Borough Council (RBBC) adopted their Development Management Plan, which allocated the site at Land west of Balcombe Road, Horley as a Strategic Business Park. This 31ha site is anticipated to provide approximately 200,000sqm employment floorspace, and was allocated for predominantly B1a, with limited B1b, B1c, B8 and non-B Classes including appropriate airport-related Sui Generis, uses. Whilst the site will contribute to the employment needs of Reigate and Banstead (as RBBC's priority is to meet the needs of its borough), the site's prime function is to provide jobs for the wider Gatwick Diamond economic sub region. It will provide around 75% of the office floorspace shortfall from Crawley's 2015 Local Plan<sup>15</sup>.

<sup>&</sup>lt;sup>11</sup> Housing Delivery Test: 2018 measurement (2019) MHCLG

https://www.gov.uk/government/publications/housing-delivery-test-2018-measurement

<sup>&</sup>lt;sup>12</sup> Housing Delivery Test 2019 measurement (2020) MHCLG

https://www.gov.uk/government/publications/housing-delivery-test-2019-measurement

<sup>&</sup>lt;sup>13</sup> Housing Delivery Test 2020 measurement (2021) MHCLG

https://www.gov.uk/government/publications/housing-delivery-test-2020-measurement

<sup>&</sup>lt;sup>14</sup> Housing Delivery Test 2021 measurement (2022) DLUHC <u>Housing Delivery Test: 2021 measurement - GOV.UK (www.gov.uk)</u>

<sup>&</sup>lt;sup>15</sup> Northern West Sussex Economic Growth Assessment, para. 10.52 (2020) Lichfields: Northern West Sussex Economic Growth Assessment

- 2. Crawley Local Plan Review
- 2.1 Crawley Local Plan Review Context
- 2.1.1 Following the publication of the government's consultation draft of the National Planning Policy Framework and accompanying practice guidance which provided greater guidance in relation to the maintenance of an-up-to-date plan and the five-year review process, the council began the review of the Local Plan in August 2018.
- 2.1.2 The Local Plan Review did not start from a blank page. In many cases, the principles and policies of the adopted Crawley Borough Local Plan 2015 remain up-to-date and 'sound'. Therefore, for some topic areas, progress is well advanced and there may be little change proposed to the current approach. For other areas, the review has provided the opportunities for proposing a change or a new approach to be considered.
- 2.1.3 The draft Local Plan Review identifies the following cross-boundary strategic issues relating to the future development of Crawley over the Local Plan period<sup>16</sup>:
  - Meeting housing needs
  - Economic growth
  - Gatwick Airport
  - Gypsy, Travellers and Travelling Showpeople
  - Key transport routes
  - High quality communications connectivity
  - Low carbon economy
  - Water resources
  - Flooding and flood risk.

Section 3 of this document identifies the key joint working and cooperation which has been undertaken to address each of these matters as part of this Local Plan Review. In relation to Low Carbon Economy and High Quality Communications Connectivity – these are picked up as part of Economic Growth. In addition to the issues set out in the list above, Green Infrastructure and biodiversity is also considered below in relation to meeting the Duty to Cooperate.

2.1.4 The Local Plan Review has been through the formal processes of Early Engagement and two Publication Consultations, along with the other on-going work the council has continued in order to address the emerging issues as they have arisen. The timetable for the Local Plan is set out in Table 2.1 below, along with the Key Duty to Cooperate Milestones.

Table 2.1: Local Plan Review Timetable & Key Duty to Cooperate Milestones

| Stage  | Date              |
|--|-------------------|
| Adopted Crawley Borough Local Plan   | December 2015     |
| Gatwick Diamond Memorandum of Understanding Update   | 27 July 2016      |
| Publication of Gatwick 360 Infrastructure Report   | 27 July 2016      |
| Publication of Joint Housing Market Mix Study for Crawley and Horsham                      | 7 December 2016   |
| Publication of Joint Starter Homes Study for Crawley and Horsham                           | 7 December 2016   |
| Crawley join West Sussex and Greater Brighton Strategic Planning Board in 'Observing' role | 14 April 2017     |
| Gatwick Diamond Local Strategic Statement 2016 Update agreed                               | 26 June 2017      |
| Crawley response to Mid Sussex draft Position Statement and proposed modifications         | 27 September 2017 |

<sup>&</sup>lt;sup>16</sup> Crawley Borough Submission Draft Local Plan, paragraph 1.30 (January 2023) CBC

| Stage  |                                | Date                |
|--|--------------------------------|---------------------|
| Joint Submission of Bid to DCLG as part of West Sussex<br>Planning Board to support LSS3                               | and Greater Brighton Strategic | 11 January 2018     |
| Crawley join West Sussex and Greater Brighton Strateg<br>Member  | ic Planning Board as Full      | 18 January 2018     |
| Crawley response to Reigate and Banstead Developme<br>19 Consultation and Duty to Cooperate Statement                  | nt Management Plan Regulation  | 28 February 2018    |
| Signed Ashdown Forest Statement of Common Ground   |                                | 16 April 2018       |
| Crawley response to Horsham Local Plan Review Issues consultation: Employment, Tourism and Sustainable Ru              |                                | 1 June 2018         |
| Publication of Gatwick 360 Strategic Economic Plan   |                                | 23 July 2018        |
| Commenced Local Plan Review  |                                | August 2018         |
| Signed Statement of Common Ground between Crawle   | ey and Tandridge               | 10 December 2018    |
| Adoption of High Weald AONB Management Plan  |                                | 8 March 2019        |
| Completion of Eco-Serv GIS Joint Report for Crawley an   | nd Horsham                     | March 2019          |
| Early Engagement consultation  | 15 July 2019                   | – 16 September 2019 |
| Publication of Joint Northern West Sussex Strategic Housing Market Assessment for Crawley and Horsham (and Mid Sussex) |                                | 29 November 2019    |
| Signed PPA between Horsham, Crawley, West Sussex a<br>West of Ifield site  | nd Homes England relating to   | 8 January 2020      |
| Initial Publication Consultation Commenced   |                                | 20 January 2020     |
| Formal Letter to all Neighbouring Authorities to clarify<br>Unmet Needs  | Crawley Borough Level of       | 21 January 2020     |
| Publication of Joint Northern West Sussex Economic G<br>Horsham and Mid Sussex   | rowth Assessment for Crawley,  | 27 January 2020     |
| Initial Publication Consultation End   |                                | 2 March 2020        |
| Signed West Sussex Statement of Common Ground  |                                | April 2020          |
| Signed Statement of Common Ground between Mid Su<br>Sussex Site Allocations Plan                                       | issex and Crawley for the Mid  | 6 May 2020          |
| Signed Northern West Sussex Statement of Common G  | round                          | 2 June 2020         |
| Publication of Joint Gatwick Water Cycle Study   |                                | 28 August 2020      |
| Publication of Joint Strategic Flood Risk Assessment for   | Crawley and Horsham            | 14 September 2020   |
| Additional Publication Consultation Commenced  |                                | 6 January 2021      |
| Publication of Draft Habitats Regulations Assessment   |                                | 19 January 2021     |
| Signed Statement of Common Ground between Crawle   | ey and Mole Valley             | 25 January 2021     |
| Signed Statement of Common Ground between Crawle   | ey and Reigate and Banstead    | 5 February 2021     |
| Circulation of draft Crawley Duty to Cooperate Stateme   | ent to Prescribed Bodies       | 25 February 2021    |
| Draft Crawley Duty to Cooperate Statement Published  | for Consultation               | 31 March 2021       |
| Signed Statement of Common Ground between Worth  | ing and Crawley                | 13 May 2021         |
| Publication of Transport Modelling Study   |                                | 18 May 2021         |
| Additional Publication Consultation End  |                                | 30 June 2021        |
| Signed Statement of Common Ground between Arun a   | nd Crawley                     | 22 July 2021        |

| Stage  |                                 | Date                 |
|--|---------------------------------|----------------------|
| Publication of Water Neutrality Study: Part A – Individu   | ual Local Authority Areas       | July 2021            |
| Publication of Water Neutrality Study: Part B – In Coml  | bination                        | April 2022           |
| Publication of Final Transport Modelling Study   |                                 | June 2022            |
| Publication of Water Neutrality Study: Part C – Mitigat  | ion Strategy                    | December 2022        |
| Submission of Habitats Regulations Assessment to Nat   | ural England                    | 20 January 2023      |
| Formal Letter to Neighbouring Authorities regarding U<br>Common Ground   | nmet Needs and Statements of    | 14 April 2023        |
| Circulation of draft Crawley Duty to Cooperate Stateme   | ent to Prescribed Bodies        | 14 April 2023        |
| Publication of Joint Water Neutrality Topic Paper  | 9 May 202                       |                      |
| Further Publication Submission Consultation  |                                 | 9 May – 20 June 2023 |
| Signed Statement of Common Ground between Crawle   | ey, Adur and Worthing Councils  | 26 May 2023          |
| Signed Statement of Common Ground between the No   | orthern West Sussex Authorities | 24 July 2023         |
| Signed Housing Needs Statement of Common Ground between Crawley, Horsham and Mid Sussex Councils   |                                 | 24 July 2023         |
| Shared draft Statement of Common Ground between G  | Crawley and Highways England    | 24 July 2023         |
| Signed Statement of Common Ground between Crawley and Horsham Councils   |                                 | 25 July 2023         |
| Signed Water Neutrality Statement of Common Ground between Sussex North Water Resource Zone Authorities and Endorsed by Natural England, Environment Agency and Southern Water |                                 | 25 July 2023         |
| Signed Statement of Common Ground between Crawle   | ey and Mid Sussex Councils      | 27 July 2023         |
| Publish Duty to Cooperate Statement  |                                 | 31 July 2023         |
| Submission   |                                 | 31 July 2023         |
| Examination in Public (anticipated)  |                                 | Autumn 2023          |
| Adoption (anticipated)   |                                 | July 2024            |

## 2.2 Framework for Cooperation

- 2.2.1 As set out in Table 1.1, the strategic issues which extend beyond the borough's administrative boundaries are being discussed in the following forms:
  - Individual discussions on a one-to-one basis with neighbouring authorities.
  - Meetings at a NWS Authorities level, with Mid Sussex District Council (MSDC), Horsham District Council (HDC) and West Sussex County Council (WSCC); and commissioning joint evidence base such as the Strategic Housing Market Assessment (SHMA) and the Economic Growth Assessment (EGA).
  - Participating at a Gatwick Diamond level, with the Gatwick Diamond Authorities (crossing the County authority areas of West Sussex and Surrey). Jointly updating and signing up to the Gatwick Diamond Memorandum of Understanding and Local Strategic Statement, as well as being jointly involved as part of the Gatwick Diamond Local Authorities in responding and participating in the London Plan Examination in Public.
  - Considering County-wide issues, through meeting with West Sussex and Greater Brighton Authorities at officer and member levels and participating in the preparations for a West Sussex and Greater Brighton Local Strategic Statement.
  - Involvement on a river basin management level in preparing the Brief, reviewing and jointly agreeing the updated Water Cycle Study.

- Working across the water supply zone on Water Neutrality evidence, strategy, Local Plan policy, governance, resourcing and the implementation and offsetting scheme.
- Meeting as Gatwick Airport Joint Local Authorities at officer and member level to jointly consider the implication of current and future Gatwick Airport operations.
- Participating as a member of the Greater Brighton Economic Board.
- Participating as a member of the Ashdown Forest Working Group in relation to Habitats Regulations Requirements associated with the Ashdown Forest Special Area of Conservation. Joint signatories to the Ashdown Forest Statement of Common Ground.
- Working with National Highways and West Sussex County Council to jointly consider Local Plan and cumulative impacts on the strategic road network.
   The different strategic joint working mechanisms in place within which Crawley has undertaken the Duty to Cooperate are set out in Appendix C, and Appendix B provides maps illustrating the geographies of these.
- 2.2.2 Evidence to support the Local Plan has been carried out at a variety of levels, depending on the appropriate scale of the information required and the issue being considered. Joint working on evidence studies has long been recognised as the most appropriate form in many cases. This includes:
  - NWS SHMA;
  - NWS EGA;
  - Gatwick Water Cycle Study;
  - Water Neutrality Study;
  - Joint Strategic Flood Risk Assessment (SFRA).

    Details of the joint evidence studies are set out in Appendix F.
- 2.3 Crawley Local Plan Review: Updated Housing and Employment Needs
- 2.3.1 The national standardised Methodology has been applied in a Crawley-context as part of the Local Plan Review in order to establish the starting point for considering housing need. This has increased the housing need figure compared to the adopted Local Plan. The updated Economic Growth Assessment has reassessed the economic need for employment (particularly business) land. Table 2.2 sets out the changes in identified objectively assessed development needs from the adopted Local Plan.

Table 2.2: Change in Objectively Assessed Development Needs for Crawley

|   | Crawley 2030 Adopted Local<br>Plan 2015 – 2030 (December<br>2015) | Submission Crawley Local Plan<br>Review 2024 – 2040 (May 2023) |
|---|---|--|
| Housing Need (dwellings per annum)        | 675dpa  | 755dpa   |
| Housing Need (over the full Plan periods) | 10,125 dwellings  | 12,080 dwellings   |
| Employment (Business) Land –<br>Hectares  | 58ha  | 26.2ha   |

2.3.2 Alongside understanding the development needs of the borough, further work has been carried out to maximise the amount of development that can be accommodated within Crawley's administrative boundaries, including seeking to maximise capacity by introducing high density targets for residential development in the Town Centre and other accessible locations (Policy CL5) and a series of housing typology policies to positively influence development opportunities within the borough (Policies H3, and H3a-H3f). This has increased the anticipated minimum supply of housing from the Early Engagement stage of the Local Plan Review (July 2019), of 4,806 net

dwellings, to 5,030 net dwellings. However, due to the extended Plan period over 16 years and the reliance on windfalls towards the end of the Plan period, the annualised average is slightly less than anticipated at Regulation 18 consultation (now 314dpa compared to 320dpa). In addition, due to the delivery of known supply having taken place in years 2019/2020, 2020/21, 2021/22 and 2022/23, it is also lower than the earlier Regulation 19 consultation Local Plan housing supply levels. These were: 5,355 dwellings (annualised average of 357dpa) between 2020 and 2035 (January 2020) and 5,320 dwellings (annualised average of 332.5dpa) between 2021 and 2037 (January 2021).

- 2.3.3 The extent of land required to be safeguarded for a potential future southern runway at Gatwick Airport has also been assessed, facilitating the identification of a Strategic Employment Location to meet Crawley's employment land needs.
- 2.3.4 The conclusions of this work are set out in Table 2.3 below.

Updated Unmet Housing and Employment Needs

|   | Objectively<br>Assessed Need                    | Submission Draft Crawley Local Plan Supply   | Unmet<br>Needs     |
|---|---|--|--------------------|
| Housing Need<br>(dwellings per<br>annum)                      | 755dpa  | 314dpa   | 441dpa             |
| Housing Need<br>(2024– 2040)                                  | 12,080 dwellings                                | 5,030 dwellings  | 7,050<br>dwellings |
| Employment<br>(Business) Land<br>(2021 – 2037) in<br>Hectares | 26.2ha<br>(of which: 22.9ha<br>Industrial Land) | 17.5ha on sites predominantly located within Main Employment Areas (of which 9.17ha is for Industrial Land) & 13.73ha Industrial Land through the allocation of a new Strategic Employment Site. | None               |

Table 2.3: Crawley Local Plan Review Anticipated Unmet Needs 2024 – 2040

- 2.3.5 In addition to the overall housing need requirement, providing housing for specific groups within Crawley is challenging, including meeting affordable housing needs and those for self- and custom-build.
- 2.3.6 In January 2020, CBC formally wrote to all of the neighbouring authorities with which it considered it has some degree of a strategic planning relationship with, including those who do not share administrative boundaries, highlighting the anticipated level of unmet need arising over the Review Plan period. The levels of unmet need raised at that point reflected the evidence available for the initial period of Publication Consultation carried out between January and March 2020. Appendix H sets out this letter and details the authorities to which it was sent. Appendix I sets out the replies received in response to the formal letter. No authorities were in a position to confirm they could meet Crawley's unmet housing needs, but MSDC and HDC confirmed they would continue to seek to address them as part of the HMA.
- 2.3.7 Whilst this letter formalised the request and set out the January 2020 published figures for the draft Local Plan at the initial Regulation 19 stage, this was sent out in the context of previous on-going discussions and within the existing understanding, as it is clear from the responses, of Crawley's development needs and land supply constrained position. This understanding has developed through cross-boundary work on the adopted Local Plan, the joint evidence work being carried out across the NWS HMA, detailed strategic site-specific discussions took place across administrative boundaries in relation to proposals "at Crawley" and within the framework of the updated Gatwick Diamond Local Strategic Statement (LSS). This progress is detailed further under each of the relevant Strategic Issues set out in Section 3 of this Statement.

- 2.3.8 In February 2021, as part of the Additional Regulation 19 Publication Consultation, an earlier version of this Duty to Cooperate Statement document was circulated to all prescribed bodies. Representations received from Prescribed Bodies as part of the Additional Regulation 19 Publication Consultation (along with each of the formal consultation stages of the Local Plan Review) are set out in Appendix G.
- 2.3.9 Prior to the Further Regulation 19 Publication Consultation, commenced 9 May 2023, an updated draft version of this Duty to Cooperate Statement document was circulated to all prescribed bodies. In addition, CBC formally wrote again to all of the neighbouring authorities corresponded with in January 2020, along with Epsom & Ewell Borough Council, Guildford Borough Council, South Downs National Park Authority and Wealden District Council. This letter reiterated and updated Crawley's unmet housing needs and included the draft Unmet Needs Topic Paper. The letter also asked whether any existing SoCG between the authorities remained fit for purpose and whether there was a need to update or prepare a new SoCG. The letter and the details of the authorities and organisations the Duty to Cooperate Statement document and the letter was sent to are set out in Appendix J. The responses received are set out in Appendix K. Signed SoCGs are published in Appendix L of this Duty to Cooperate Statement.

#### Unmet Infrastructure Needs

2.3.10 The Infrastructure Plan which accompanies the Local Plan has highlighted emerging infrastructure needs associated with the growth of the borough's population which need addressing. Due to national changes affecting the provision of some types of infrastructure this has led to different outcomes than had been previously confirmed as part of the adopted Crawley Borough Local Plan 2015.

Table 2.4: Crawley Local Plan Review Anticipated Unmet Infrastructure Needs

|                            | Crawley 2030 Adopted Local Plan<br>(December 2015): Infrastructure Plan<br>(Nov 2014)  | Submission Crawley Local Plan Review (May 2023): Infrastructure Plan (July 2023)   |
|----------------------------|--|--|
| Secondary<br>Education     | <ul> <li>Additional provision at both primary and secondary school level is required to cater for anticipated levels of growth. This would be met by:</li> <li>Extending existing schools to create additional places;</li> <li>Gatwick Green Free School in Manor Royal;</li> <li>Provision of secondary places in the North of Horsham.</li> </ul> | Secondary – Provision for at least 4 forms of entry (FE) required. Potential to accommodate this need within a new school on sites near to Crawley in neighbouring authority areas being explored. In the meantime, WSCC will look to a combination of permanent and temporary expansions within Crawley to cater for additional places.                               |
| Special Education<br>Needs | Not highlighted.   | Additional specialist provision is required, through a combination of a new special school, Special Support Centres at existing schools and an alternative provision college site for children who are excluded from mainstream school.  A particular shortfall in provision for children with Social, Emotional and Mental Health needs and for children with Autism. |
| Health: GP<br>Provision    | GP provision being met by new provision in:  Kilnwood Vale   | Existing issues with Primary Care premises which cannot meet the needs of the growing population. NHS England do not   |

|              | Crawley 2030 Adopted Local Plan<br>(December 2015): Infrastructure Plan<br>(Nov 2014)   | Submission Crawley Local Plan Review<br>(May 2023): Infrastructure Plan (July<br>2023)   |
|--------------|---|--|
|              | • Forge Wood There is a need for an expanded surgery in Bewbush and options are being discussed with the CCG, possibly linked to provision serving the new residents of Kilnwood Vale.  | consider new provision at Kilnwood Vale<br>and Forge Wood is feasible or necessary.<br>Reorganisation into Primary Care<br>Networks (PCNs) to increase resilience<br>and enhance capacity.   |
| Water Supply | Within an area of serious water stress: need to manage demand for water through water efficiency measures so these are vital.   | Within an area of serious water stress and concerns regarding groundwater abstraction at Pulborough highlighted through the HRA: need to manage demand for water through water efficiency measures to ensure water neutrality can be achieved, so these are vital alongside offsetting measures. |
| Waste Water  | The requirement for an additional facility will be dependent on factors including housing forecasts and changes in technology for the treatment of waste water and trade flows.  Housing growth being considered up to 2021 could be accommodated by the Crawley Waste Water Treatment Works. | The flow permit for Crawley Waste Water Treatment Works (WwTW) is likely to be exceeded towards the end of 2030 (near the end of the AMP8 period). Thames Water has confirmed that the Works is close to its treatment capacity, and will exceed its permit during the Local Plan period.        |
|              |   | A new permit from the Environment Agency is likely to require a tighter Ammonia, Biochemical Oxygen Demand (BOD) and suspended solids consent, likely requiring an upgrade to achieve.   |
|              |   | Expansion may be required, but new technologies may reduce land requirements.  |
|              |   | It will be important to ensure that growth is aligned with delivery of additional capacity at Crawley WwTW.  |

## Other Key Strategic Matters:

- 2.3.11 Rail: Since the adoption of the Crawley Borough Local Plan 2015, discussions have taken place with Horsham District Council, West Sussex County Council, Network Rail and the Department for Transport, along with GTR, Coast to Capital LEP, and the developers of strategic sites between Crawley and Horsham within Horsham district, regarding the potential delivery of new additional rail stations on the Arun Valley line between Crawley and Horsham.
- 2.3.12 **Strategic Housing Development:** Since the adoption of the Crawley Borough Local Plan 2015, discussions have taken place with HDC, WSCC and Homes England, regarding Homes England's proposals for up to 10,000 new dwellings, and associated infrastructure and commercial provision, in three new neighbourhoods adjacent to Crawley, in the form of urban extensions to the town. In addition, proposals to allocate a new neighbourhood on Crawley's eastern boundary, at Crabbet Park, have been published in the Mid Sussex District Plan 2021-2039 as part of its Regulation 18 consultation. Discussions have taken place with MSDC and the site promoter.

- 2.3.13 Western Link Multi-Modal Transport Corridor: Associated with the Homes England proposals, further discussions have taken place, along with emerging transport modelling evidence for both Horsham District Local Plan and the Crawley Borough Local Plan, relating to the potential need for a western link multi-modal transport corridor between the A264 and the A23 (north of County Oak). CBC commissioned consultants, in partnership with WSCC, to undertake a study to refine the area of search for the section of this route which would run through Crawley's administrative boundary. Gatwick Airport Limited (GAL), HDC, Environment Agency (EA) and Homes England were key stakeholders in developing this evidence.
- 2.3.14 **Gatwick Airport:** Discussions have taken place with the Gatwick authorities regarding GAL's Gatwick Airport Master Plan (published 2019), and, through the Development Consent Order (DCO) process, its proposals for the use of the existing emergency runway to the north of the main runway.
- 2.3.15 **Strategic Employment Provision:** Since the adoption of the Crawley Borough Local Plan 2015, CBC engaged in RBBC's promotion and allocation of Horley Strategic Business Park through their Site Allocation and Development Management Plan. This 31ha site is anticipated to provide predominantly offices (when allocated, the B1a Use Class), with limited B1b, B1c, B8, and non-B Class uses including appropriate airport-related Sui Generis uses. RBBC has confirmed that the Horley allocation will not be able to assist Crawley in meeting any unmet needs for industrial, manufacturing or distribution accommodation.
- 2.3.16 **Flooding:** An update to the cross-boundary SFRA has been undertaken jointly between Crawley and Horsham. A further update to the SFRA has been commissioned by CBC, which covers the same geographical area.
- 2.3.17 Ashdown Forest: Participation in securing an agreed approach forward in relation to the ongoing monitoring and protection of the protected habitats associated with the Ashdown Forest.
- 2.3.18 Arun Valley: the Water Cycle Study review highlighted a concern relating to the impact of abstraction of water for supplying parts of Crawley on ecological designations and habitat. This has been explored through the Habitats Regulations Assessment (HRA). Further work was commissioned jointly by the authorities within the Southern Water Sussex North Water Resource Zone which are supplied from the Arun Valley area. This work was undertaken with the involvement of Southern Water, Natural England, Environment Agency, Defra and DLUHC, to assess the incombination impacts of planned growth. This confirmed that, having regard to technical feasibility, opportunities for offsetting remaining water use and viability, greater water efficiency standards (tighter than 110l/p/d) are required to achieve water neutrality. It also concluded that sufficient Offsetting opportunities are available within the remit of the Local Authorities but a delivery scheme is needed.

.

## 3. Strategic Issues

3.1 Issue A: Meeting Housing Needs

Extent of the Issue

Overall Housing Need and Housing Supply

- 3.1.1 Crawley's development as a New Town, in addition to the influence of Gatwick Airport, has significant implications for the future of the town in terms of population growth; and the need to accommodate development remains a key challenge for Crawley. By 2040, to meet the needs of its growing population, the town would need a further 12,080<sup>17</sup> new homes.
- 3.1.2 Crawley's identified land supply allows for around 42% of its housing needs to be met through new housing developments within the borough boundaries: a minimum totalling 5,030 dwellings. In order to maintain this level of supply, this has required:
  - the identification of additional sites;
  - increased densities of existing sites following a reassessment of each of these sites; and
  - an increased windfall figure from 55dpa to 100dpa due to a review of the evidence.
- 3.1.3 Notwithstanding the increases made, this figure also reflects high delivery rates already taken place in the years 2019 2021, and the extension of the Plan period to 2040 (from the adopted Local Plan period to 2030 and the Regulation 18 Local Plan Review period to 2035) to cover the full 15 years beyond the Plan's adoption, and no longer includes previously allocated sites which have subsequently now already been built out. This has meant the figures differ from those previously consulted upon during the initial Regulation 19 consultation held at the start of 2020, and which formed the figures set out within the letters sent to the neighbouring authorities. It also differs from the figures identified in the second Regulation 19 consultation, from January 2021, which were highlighted in the earlier version of this draft Duty to Cooperate Statement (March 2021).
- 3.1.4 The overall housing land supply equates to an annualised average of 314dpa. However, a stepped trajectory is reflected in the Policy to account for the higher delivery in the early to mid-Plan period and the lower anticipated levels towards the end (due to the build out of the last remaining large sites available within the borough):
  - Years 1-5 (2024-29): 400dpa
  - Years 6-10 (2020-34): 360dpa
  - Years 11-16 (2034-40): 205dpa
- 3.1.5 This equates to a correlating total unmet need over the Plan period (2024 2040) of 7,050 dwellings; as an annualised average this is 431dpa. In line with the housing trajectory, the unmet need is anticipated to arise at the following rates:
  - Years 1-5 (2024-29): 355dpa
  - Years 6-10 (2029-34): 395dpa
  - Years 11-16 (2034-40): 550dpa

Needs of Specific Communities within the Borough

3.1.6 In addition to the overall unmet housing needs amount, the 2019 Strategic Housing Market Assessment (SHMA) has considered the needs of specific communities within the borough. This has included:

<sup>&</sup>lt;sup>17</sup> For the period from 2024 to 2040: 755 dwellings per annum x 16years, based on the Standard Methodology Figure 2014-based Household Projections, calculated March 2023.

- Those who require affordable housing
- Families with children
- Older people
- Students
- People with disabilities
- People who rent their homes and
- People wishing to commission or build their own homes.

## Affordable Housing

3.1.7 With particular reference to affordable housing, the 2019 SHMA highlighted a net need for 739 affordable homes per year in Crawley (of which 563 dwellings per year are needed as rented affordable housing). As Crawley is only able to meet approximately 42% of its overall housing needs, calculated by the Standard Method, within the borough, even if the Local Plan were able to seek the full 40% affordable housing requirement from all new housing developments, there would be a significant shortfall of affordable housing.

| Table 3.1. Hodsing and Anordable Hodsing Need |   |   |  |
|---|---|---|--|
|   | Overall Need (2024 – 2040)                                | Crawley Local Plan Review (January 2023)                                    | Unmet Need (2024 – 2040)                             |
| Housing                                       | 12,080 dwellings  | 5,030 dwellings   | 7,050 dwellings                                      |
|   | 755dpa  | 314dpa  | 441dpa   |
| Affordable<br>Housing –<br>Total              | 11,824 affordable dwellings<br>total                      | 2,012 affordable dwellings<br>(assuming 40% of total<br>housing supply)     | 9,812 affordable dwellings                           |
|   | 739dpa  | 125.75dpa   | 613.25dpa  |
| Affordable<br>Housing –<br>Rental             | of which 9,008 dwellings are required for affordable rent | of which 1,509 dwellings<br>would be for rental based<br>on the 75/25 split | of which 7,499 dwellings is<br>unmet affordable rent |
|   | 563dna  | 94dna   | 469dna   |

Table 3.1: Housing and Affordable Housing Needs

3.1.8 This situation is exacerbated as the Viability evidence to support the Crawley Local Plan has highlighted a significant concern regarding the viability of the Town Centre and high density schemes. This is particularly due to the high existing land values (including due to opportunities for alternative uses) and the higher costs associated with building at higher rises needed to achieve the higher densities on small sites. This has reduced the ability to secure 40% affordable housing on such schemes. For Town Centre and high density schemes highlighting viability constraints, a 25% affordable housing target is set. This requires 15% of the affordable housing provision to be provided as affordable rent, and 10% to be provided as intermediate (including First Homes and affordable home ownership) tenures.

## Self and Custom Build Homes

3.1.9 The SHMA has also highlighted the need for Duty to Cooperate discussions to explore opportunities to meet needs of those who wish to Self- or Custom-Build their own home. As a planned, urban New Town, the potential for meeting the level of development needed is limited within Crawley borough. Also, the high density nature of the majority of Crawley's anticipated delivery, particularly in the Town Centre, is not often appropriate for Self- or Custom-Builders.

## Strategic Housing Provision

3.1.10 Historically, CBC has worked jointly with Mid Sussex and Horsham District Councils to maximise the sustainable delivery of housing needed for the housing market area. This has included a number of strategic studies, including the At Crawley Study (2009), the New Market Town Study (2010) and West Sussex Bio City (2010). Through this joint working, the successful adoption of the Joint Area Action Plan for

- West of Bewbush resulted in the subsequent build-out of Kilnwood Vale as a new neighbourhood to Crawley within Horsham District. This includes 2,886 homes, currently under construction.
- 3.1.11 The Local Plan acknowledges that urban extensions to Crawley should be explored as they are potentially an appropriate way to meet the needs of the emerging households from within the existing population. In addition to Kilnwood Vale, and the new neighbourhood within Crawley's administrative boundaries, Forge Wood (for 2,085 new homes, including Steers Lane), other significant level development has recently, or is currently, taking place to the east of Crawley, at land west of Copthorne (500 new dwellings), to the west along Rusper Road (131 new dwellings) and to the south at Pease Pottage (765 new dwellings total with 619 of these new dwellings located in a strategic allocation in the Mid Sussex District Plan, in the Area of Outstanding Natural Beauty, and the remaining units from smaller sites within and around Pease Pottage).
- 3.1.12 Unlike Forge Wood, the housing supply from the sites at Kilnwood Vale, Rusper Road, Copthorne and Pease Pottage, whilst close to the administrative boundaries of Crawley, count towards meeting the housing requirement of Horsham and Mid Sussex respectively rather than meeting the housing requirement set out in the Crawley Borough Local Plan (i.e. the 5,030 housing supply-constrained policy minimum requirement). However, they do contribute towards meeting Crawley's unmet needs from the total Standard Method housing need given the contributions by HDC/MSDC towards CBC unmet needs in current plans. In addition, in practice, even if it were not 'assigned' or 'counted' towards the numbers arithmetically, due to their location, these sites are very likely to be accommodating some need from Crawley, given, for example, much of the HMA needs are created due to in-migration (which includes movement between the HMA authority areas), and especially where nomination rights for affordable housing have been agreed as is the case in Kilnwood Vale and Pease Pottage.
- 3.1.13 Other potential urban extensions have historically been promoted to the east and west of the borough boundary. In particular, since the adoption of the Crawley Borough Local Plan 2015 and the Horsham District Planning Framework 2015, the potential for significant levels of up to 10,000 new dwellings, provided in the form of three new neighbourhoods to Crawley, is being pursued through the Horsham District Local Plan, by Homes England. This would involve three potential phases: land west of Ifield (for approximately 3,000+ new dwellings); land west of Kilnwood Vale (for approximately an additional 1,000 new dwellings); and further land between these to connect the neighbourhoods in the form of a further new neighbourhood (for the remaining 6,000 dwellings). The anticipated dwelling numbers are currently only indicative and would be subject to a substantial amount of further work by the applicant - including evidence on capacities and levels of deliverability during the Plan period. Whilst this land is almost wholly outside of the borough's administrative boundaries, and falls within the considerations for the Horsham District Local Plan review, the implications and impacts of development of such scale in this location, and therefore infrastructure needs, would substantially be upon Crawley.
- 3.1.14 The impact of potential urban extensions to Crawley are being investigated to understand whether these would constitute the most sustainable housing development locations in the context of the wider housing market area and travel to work area, and environmental constraints can be resolved. The Submission Crawley Borough Local Plan should not be considered as an indicator of the extent of acceptable development adjacent to Crawley. Many physical, environmental and policy designations apply to these areas, including Green Belt, Area of Outstanding Natural Beauty, Ancient Woodland and Sites of Special Scientific Interest. Adjoining areas are also subject to similar constraints. Ultimately, it is for each LPA to

- determine its most sustainable and deliverable strategy for meeting housing need, including unmet need.
- 3.1.15 CBC has taken this eventuality seriously and has actively and positively engaged as a key stakeholder in the discussions. In particular, given Homes England's overall desire to see a major 10,000 home development "west of Crawley", it has been considered critical to assess the potential impact of the scheme in its entirety, over a longer period, not simply in regard to the proposed first phase of 3,000+ homes "west of Ifield". Otherwise, should this be approached by Homes England in a piecemeal manner, it is:
  - unlikely that essential infrastructure will be properly planned for, phased and provided;
  - likely to fail to capture the existing character, vistas, landscapes, built features and setting of the town and adjacent countryside;
  - likely that opportunities for creating high quality compact development and expanding Crawley's sustainable transport infrastructure will be missed; and
  - likely that opportunities to secure the appropriate type and mix of housing to meet Crawley's needs, including for affordable housing, will be missed.
- 3.1.16 In addition to the promotion of strategic urban extensions to the west of the borough, the Mid Sussex District Plan Review (Regulation 18, November December 2022) proposed a further strategic site, immediately to the east of the Crawley borough boundary at Crabbet Park. This proposal is for 2,300 new dwellings and would be located adjacent to the M23 motorway, connecting into Crawley's local highway and pedestrian network. CBC is seeking to work in a similar manner with MSDC in relation to these proposals as it has with HDC for the proposals to the west and initial discussions have taken place with MSDC, the site promoter and, as part of the NWS meetings, WSCC.

## Nature of Cooperation

- 3.1.17 The scale of unmet housing need over the Plan period is fully acknowledged and is being discussed with neighbouring authorities in a constructive and effective manner, including across the wider geographic area of the Gatwick Diamond and West Sussex and Greater Brighton.
- 3.1.18 Crawley's housing market functions within the area identified as the Northern West Sussex (NWS) Housing Market Area (HMA), which is predominantly within the local authority administrative areas of Crawley Borough, Horsham and Mid Sussex Districts; extending northwards into the administrative area of Reigate and Banstead Borough to a lesser degree.
- 3.1.19 In the preparation of the adopted Crawley Borough Local Plan 2015, it was recognised by the authorities across the NWS HMA that CBC had sought to fully maximise its capacity for housing development within the borough boundaries in order to meet its own housing needs<sup>18</sup>. Similarly, each authority within the area considered it was doing the maximum reasonable to meet the objectively assessed housing needs of the area as a whole, taking into account local constraints, local aspirations and the need for sustainable development<sup>19</sup>. Further acknowledgement is provided within the adopted Development Plans for Horsham, Mid Sussex and Reigate and Banstead: with recognition that their housing provision figures will contribute to meeting the wider needs of the NWS HMA and supporting the delivery

<sup>&</sup>lt;sup>18</sup> Northern West Sussex Authorities Position Statement, paragraph 6.13 (September 2013), Crawley Borough Council, Horsham District Council and Mid Sussex District Council

<sup>&</sup>lt;sup>19</sup> Northern West Sussex Authorities Position Statement, paragraph 6.21 (February 2015), Crawley Borough Council, Horsham District Council and Mid Sussex District Council

- of economic growth within the Gatwick Diamond<sup>20</sup>. The outcome of this cooperation resulted in the vast majority of the housing need across the HMA being met through these adopted Development Plans, as set out in Table 1.3.
- 3.1.20 However, the increase in projected annual household growth through the Standard Method (which includes an uplift for addressing affordability), and the additional years beyond the adopted Plan period (2030 2040) has increased the amount of unmet need to be addressed by the Local Plan Review. This is acknowledged to be increasingly challenging for the HMA, as the need figures for Mid Sussex and Horsham districts using the Standard Method are also significantly increasing, before including any additional amount to meet Crawley's unmet needs.
- 3.1.21 Furthermore, it is acknowledged that the NWS HMA does not function independently and the edges between adjoining housing market areas are not clearly defined along administrative boundaries. It is also understood that housing market areas operate as a layered system of tiers, and some have less clearly identified areas of movement in terms of inter-migration and travel-to-work.
- 3.1.22 The SHMA confirms that development "at Crawley" would contribute towards meeting Crawley's housing needs and should be expected to have regard to the nature of Crawley's housing need identified within the study<sup>21</sup>. It should also be noted that previous evidence confirms that CBC need could be met anywhere within Horsham and Mid Sussex districts due to transport movements.
- 3.1.23 Table 3.2 summarises the key methods and outputs which have been progressed in relation to meeting the Duty to Cooperate in preparing the Submission draft Local Plan Review in relation to housing needs.

Table 3.2: Housing Needs Cooperation

|   |   | Table 3.2. Housing Needs Cooperation   |
|---|---|--|
| Authorities   | Cooperation   | Outputs  |
| West Sussex and<br>Greater Brighton<br>Strategic Planning<br>Board (see Table<br>1.1 for<br>membership) | All partners have recognised that a full review of LSS2 will be required to address longer term issues. In particular, the third version of the Statement (LSS3) will need to robustly address the continuing gap between objectively assessed housing needs and housing delivery in the subregion and the continuing challenges around supporting sustainable economic growth and infrastructure investment. An updated Statement of Common Ground is being prepared. This is likely to document the extent of unmet housing need to reflect a commonly agreed position. | All WS&GB partners have committed to undertaking the following:  a. Robustly and creatively explore options for meeting the unmet needs across the Board area, starting by leaving 'no stone unturned' within the respective administrative boundary for the period up to 2030 and for these options to inform Local Plan reviews;  b. Prepare a Local Strategic Statement 3 covering the period 2030 to 2050 with an appropriate level of stakeholder participation to ensure that all those with an interest in LSS3 have an opportunity to engage in the development of the strategy;  c. Commission work to provide an evidence base for the preparation |

<sup>&</sup>lt;sup>20</sup> Reigate and Banstead Core Strategy, paragraph 7.4.1 – 7.4.4 (2013) Reigate and Banstead Borough Council; Horsham District Planning Framework, paragraph 6.3 (November 2015) Horsham District Council; Mid Sussex District Plan 2014 – 2031, Policy DP4: Housing, second paragraph, page 30, and Policy DP5: Planning to Meet Future Housing Need, pages 33-34 (March 2018) Mid Sussex District Council

<sup>&</sup>lt;sup>21</sup> Northern West Sussex Strategic Housing Market Assessment, paras. 5.86-5.89 and 13.13, and Local Housing Need: Implications, page 59 (2019) Iceni Projects

| Authorities  | Cooperation   | Outputs  |
|--|---|--|
| Gatwick Diamond Authorities (see Table 1.1 for membership) Gatwick Diamond                                   | Joint commissioning and adoption of the Gatwick Diamond Local Strategic Statement.  Review and refresh update of the signed Memorandum of Understanding.  Joint Representation and Participation at   | of a Local Strategic Statement 3 which covers the following:  • A baseline of current growth proposals and an understanding of any shortfall in housing, employment and infrastructure provision;  • A common methodology for determining the 'no stone unturned' approach to identifying possible locations to meet any unmet need;  • The capacity of the Board area to absorb further growth in this period;  • The likely required level of growth between 2030 and 2050;  • The strategic options available to deliver additional growth;  • The investment necessary (in infrastructure) to ensure the successful delivery of appropriate growth.  Joint strategic priority across the authorities for "Delivering a Choice and Mix of Homes". |
| Authorities (see Table 1.1 for membership) Crawley, Horsham and Mid Sussex Districts, and West Sussex County | Meetings as Northern West Sussex Authorities to discuss strategic emerging matters, evidence base and Local Plan Reviews.   | requiring the London Plan to early review, and including Green Belt review.  NWS Statement of Common Ground (July 2023)  NWS Housing Need Statement of   |
| Crawley Borough<br>and Horsham<br>District   | Joint commission of Strategic Housing Market Assessment Update to secure up-to- date evidence in relation to housing needs for the two authority areas within the context of the Northern West Sussex Housing Market Area.  | Common Ground (July 2023)  Northern West Sussex Strategic Housing Market Assessment (November 2019)  |
| Crawley Borough,<br>Horsham District<br>and West Sussex<br>County  | On-going discussions in relation to Strategic Site proposals, including:  Urban Design expertise;  shared coordination of Transport Modelling and Open Space evidence;  approach to Crawley Western Link Road;  blended housing mix and affordable housing;  unmet education needs. | Jointly Signed PPA for pre-application discussions for first phase of Homes England proposals.  CBC comments on Submitted Environmental Impact Assessment Scoping Opinion for development on land west of Ifield.  |

| Authorities  | Cooperation  | Outputs   |
|--|--|---|
|  |  | Crawley Submission draft Local Plan supporting text, paras. 12.17 – 12.23 and Policy ST4.   |
|  |  | CBC/HDC Statement of Common Ground (July 2023).   |
| Crawley Borough<br>and Mid Sussex<br>District          | Crawley's attendance and representations to the Mid Sussex District Plan Examination – highlighting Crawley's ongoing unmet housing need beyond the existing Plan periods.  CBC engagement in proposals for strategic development to the east of Crawley's administrative boundaries – attendance at meetings, requests to be particularly   | Confirmation in the Mid Sussex District Plan for the HMAs future unmet needs to be considered through the District Plan Review.  Formal response to Mid Sussex District Plan Review Regulation 18 Consultation.  CBC/MSDC Statement of Common   |
|  | involved in relation to highways, education and other infrastructure impacts and density, housing mix and design of a new neighbourhood for Crawley.   | Ground (July 2023).   |
| Crawley and the<br>Sussex North<br>Water Resource      | Shared findings related to Habitats Regulations Assessment.  | Water Neutrality Study, including Part C: Mitigation Strategy.  |
| Zone Authorities (see Table 1.1 for                    | Joint commissioning of work in relation to water abstraction and water neutrality.   | Shared Policy Approach.  CBC Pilot Offsetting Scheme.   |
| membership)  | Joint policy preparation and Sustainability Appraisal assessment.  | Water Neutrality Statement of Common Ground (July 2023)   |
|  | Joint governance approach and shared appointment of Water Neutrality Project Manager.  | Joint Offsetting Implementation Scheme in preparation.  |
| Crawley and the<br>Coast to Capital LEP<br>Authorities | Letters to 12 Authorities, in 2020, confirming Crawley's Submission draft Local Plan unmet needs, including the overall housing number, based on the Standard Methodology approach, and requesting discussions in relation to meeting the needs of specific groups including affordable housing and self- and custom-build.  Letters to 17 Authorities, in 2023, confirming Crawley's Submission Local Plan unmet needs. | Responses received from the following Authorities:  → Adur & Worthing Councils (2021 & 2023)  → Arun District Council (2021 & 2023)  → Brighton & Hove City Council (2021 & 2023)  → Chichester District Council (2023)  → Epsom & Ewell Borough (2023)  → Guildford Borough Council (2023)  → Horsham District Council (2021 & 2023)  → Mid Sussex District Council (2021 & 2023)  → Mole Valley District Council (2021 & 2023)  → Reigate & Banstead Borough Council (2021 & 2023)  → South Downs National Park Authority (2023)  → Tandridge District Council (2021)  → Waverley Borough Council (2021)  → Wealden District Council (2023)  No authorities were in a position to |

| Authorities       | Cooperation                             | Outputs  |
|-------------------|---|--|
|                   | ·                                       | unmet housing needs, but MSDC and                                      |
|                   |   | HDC confirmed, in 2021, they would                                     |
|                   |   | continue to seek to address them as                                    |
|                   |   | part of the HMA. HDC highlighted in                                    |
|                   |   | 2023 they are unable to commit to                                      |
|                   |   | meeting any part of the unmet overall                                  |
|                   |   | housing needs of CBC at this time.                                     |
| Crawley and       | Circulation of draft Duty to Cooperate  | Responses received from the  |
| Prescribed Bodies | Statement to Prescribed Bodies for      | following Authorities:   |
|                   | comment and feedback, in 2021 and 2023. | → Environment Agency (2021 & 2023)                                     |
|                   |   | → Historic England (2021 & 2023)                                       |
|                   |   | → Horsham District Council (2021 & 2023)                               |
|                   |   | → Mid Sussex District Council (2021<br>& 2023)                         |
|                   |   | → National Highways (2021 & 2023)                                      |
|                   |   | → Natural England (2021 & 2023)  |
|                   |   | → Southern Water (2021)  |
|                   |   | → Surrey County Council (2023)   |
|                   |   | <ul> <li>→ Tandridge District Council (2021)</li> </ul>                |
|                   |   | → Waverley District Council (2021)                                     |
|                   |   | → Waverley District Council (2021)  → Wealden District Council (2021 & |
|                   |   | 2023)  |
|                   |   | → West Sussex County Council (2021 & 2023)                             |
|                   | One-to-one discussions                  | Statements of Common Ground  |
|                   |   | agreed with:   |
|                   |   | → Mid Sussex District Council  |
|                   |   | → Horsham District Council   |
|                   |   | → Adur and Worthing Borough  |
|                   |   | Council  |
|                   |   | → Arun District Council  |
|                   |   | → Mole Valley District Council   |
|                   |   | → Reigate & Banstead Borough   |
|                   |   | Council  |
|                   |   | → Mid Sussex District Council  |
|                   |   | → Tandridge District Council   |

Outstanding Issues & Ongoing Cooperation

Action: Ongoing discussions to resolve the remaining unmet needs arising from Crawley over the Review Plan period, including affordable housing, housing mix and self- and custom-build housing, particularly with its neighbouring authorities within the HMA as part of their Local Plan Reviews.

Action: Ongoing discussions as part of the Horsham District Local Plan Review evidence, policy preparation, consultation and examination in relation to Homes England's strategic development proposals for land to the west of Crawley to form up to three new neighbourhoods for Crawley over the longer period.

Action: Ongoing discussions as part of the PPA and development management processes on any masterplans, planning applications, proposed infrastructure provision and affordable housing nomination rights, for Homes

England's strategic development proposals, particularly for land to the west of Ifield, should proposals from Homes England come forward for it to form a new neighbourhood for Crawley.

- Action: Ongoing discussions as part of the Mid Sussex District Local Plan Review evidence, policy preparation, consultation and examination in relation to strategic development proposals for Crabbet Park to the east of Crawley, in particular in relation to infrastructure, density, housing type mix and affordable housing nominations.
- Action: Ongoing discussions between Crawley and its adjoining authorities and the County Council in relation to potential further urban extensions to the borough for the medium- to long-term, beyond the Plan period.
- Action: Ongoing active participation in the West Sussex and Greater Brighton partnership relating to the strategic delivery of solutions to meeting wider housing needs and unlocking opportunities through securing comprehensive infrastructure improvements for the longer term.
- 3.2 Issue B: Gypsy, Travellers and Travelling Showpeople Extent of the Issue
- 3.2.1 The revised Crawley Gypsy, Traveller and Travelling Showpeople (GTTS) Accommodation Needs Assessment (2023) confirmed that there remains to be no immediate need for new pitch or plot provision. An updated Assessment is in the process of being carried out, which will consider if this remains the case. However, it has been identified that there may be a potential future need of up to ten pitches for Gypsies and Travellers arising from the existing population within Crawley. This supports the previous conclusions from the evidence undertaken to support the adopted Local Plan. The Local Plan Review continues to allocate a reserve site at Broadfield Kennels for this purpose, should a need arise during the mid to latter part of the Plan period.
- 3.2.2 The findings of the 2023 GTTS Accommodation Needs Assessment highlighted the brief and transient nature of the Gypsy and Traveller communities which have stayed within Crawley over the period since 2014/15, predominantly heading for coastal destinations, as well as the limited number.

## Nature of Cooperation

3.2.2 Table 3.3 summarises the key methods and outputs which have been progressed in relation to meeting the Duty to Cooperate in preparing the Submission draft Local Plan Review in relation to Gypsy, Travellers and Travelling Showpeople.

| n  |
|--|
| ch is  |
|  |
| e across<br>ring a<br>y to<br>e Gypsy,<br>vpeople<br>ive |
| 2  |

Table 3.3: Gypsy, Traveller and Travelling Showpeople Cooperation

| Authorities   | Cooperation   | Outputs   |
|---|---|---|
| Crawley Borough,<br>Horsham and Mid<br>Sussex Districts,<br>and West Sussex<br>County | Meetings as Northern West Sussex Authorities to discuss strategic emerging matters, evidence base and Local Plan Reviews. | NWS Statement of Common Ground (July 2023).   |
| Crawley and West<br>Sussex County   | Discussions with the West Sussex Traveller Liaison Officer and sharing information.                                       | Crawley Gypsy, Traveller and Travelling Showpeople Accommodations Needs Assessment  |
|   | One-to-one discussions  | Statements of Common Ground agreed with:  → Mid Sussex District Council  → Horsham District Council  → Reigate & Banstead Borough Council  → Mole Valley District Council  → Tandridge District Council |

Outstanding Issues & Ongoing Cooperation

Action: Ongoing joint working will need to continue to understand the evolving nature of the travelling families within the borough and the interactions across the wider area.

## 3.3 Issue C: Economic Growth

Extent of the Issue

- 3.3.1 Crawley, primarily due to the strength of Manor Royal and Gatwick Airport, represents the largest and most significant commercial centre within the sub-region, accommodating 48% of all employment floorspace in Northern West Sussex. Its locational strengths, including proximity to an international airport at Gatwick, the M23/motorway network and fast rail links to London and the south coast combined with its specific employment offer mean that Crawley doesn't directly compete with other smaller centres in West Sussex but instead with larger centres in the wider South East such as Croydon, Basingstoke and Guildford.
- Joint working has been undertaken across Northern West Sussex on behalf of CBC, Horsham and Mid Sussex District Councils through the joint commissioning of the Economic Growth Assessment (EGA), 2020. The study confirms that Northern West Sussex (NWS) continues to operate as a broad Functional Economic Market Area. with its spatial extent largely consistent with the authority boundaries of Crawley, Horsham and Mid Sussex. Economic linkages with adjoining areas such as Coastal West Sussex, Reigate & Banstead (i.e. Horley) and East Sussex are comparatively weaker but still have an influence. The EGA undertakes a detailed appraisal of the NWS economy, having regard to market intelligence and sectoral analysis, as well as considering the opportunities, challenges and growth needs in detail for each local authority area. The study clarifies and evidences the inter-dependency of the North West Sussex area, recognising the interaction between areas and the inter-related issues of land supply and demand within a Gatwick Diamond context. Given the significant demand from businesses seeking to locate in Crawley, the EGA recognises that if new business land cannot be identified in Crawley, some business needs could be displaced outside the borough, or outside of the sub-region entirely.
- 3.3.3 A Crawley Focused EGA Update (September 2020) was commissioned, particularly in light of the significant economic impact of COVID-19 on the borough, and sensitivity checking forecasts from the original EGA through additional sectoral analysis.

- 3.3.4 Due to the delays in progressing the Local Plan, a further Crawley EGA Update was undertaken at the end of 2022 and finalised in January 2023. This identified employment needs of a minimum 113,390sqm new floorspace (26.2 hectares) new employment land to accommodate business<sup>22</sup> needs in Crawley to 2040. This is significantly within the industrial sectors<sup>23</sup> where, taking account of forecast declines in the Light & General Industrial sectors, floorspace need of at least 91,620sqm (22.9ha) is identified. Office and Research & Development floorspace need of at least 21,770sqm (3.3ha) is also identified.
- 3.3.5 Crawley's Employment Land Trajectory (Base Date 31 March 2023) identifies an available employment land supply pipeline of 71,325sqm (14.49ha), which comprises 21,020sqm (5.32ha) office and research & design and 50,305sqm (9.17ha) distribution land. The existing available office land supply pipeline meets identified quantitative office needs, although there remains a broader qualitative office need. In addition to new office land coming forward in Crawley, the Horley Strategic Business Park site allocation in Reigate and Banstead borough will add to the sub-regional office offer. Therefore, Crawley's employment land requirements are substantially of an industrial nature, principally in relation to B8 storage & distribution use. There is an existing available industrial land supply pipeline of 50,305sqm (9.17ha), meaning there remains an outstanding need for at least 41,315sqm (13.73ha) new land for B8 uses.
- 3.3.6 To meet Crawley's outstanding employment needs in full, an industrial-led Strategic Employment Location is allocated at Land East of Balcombe Road and South of the M23 Spur, referred to as Gatwick Green. There are, therefore, no unmet employment needs arising from Crawley.
- 3.3.7 A separate Crawley Retail, Commercial Leisure and Neighbourhood Needs
  Assessment has been prepared to inform the Local Plan. This has, amongst other
  objectives, prepared an assessment of Crawley's retail and leisure needs, having
  regard to its role and relationships in the wider retail catchment.

## Nature of Cooperation

- 3.3.8 The Gatwick Diamond LSS establishes the following as a Priority Theme: "Achieving a Sustainable Economy and Prosperity including Supporting Low Carbon Growth".

  This supports economic growth to:
  - Ensure that opportunities to grow a knowledge-driven economy are maximised;
  - Develop and maintain strategies for securing more sustainable forms of development to deliver an efficient, low carbon economy;
  - Sustain a flourishing and competitive knowledge based economy with high levels of entrepreneurship, providing sustainable employment;
  - Allow businesses to operate in an environment which enables the Diamond to be recognised, nationally and internationally, as one of the top locations for business;
  - Regenerate areas which need change and improvement to meet modern investor and business expectations.
- 3.3.9 This Theme is to be addressed by, amongst other things, planning for continued economic growth building on the opportunities already identified in local authority and LEP plans to secure a knowledge based economy; develop economic development activities to attract new businesses and retain existing businesses to support the whole Gatwick Diamond economy; build on and develop industry expertise, whilst

<sup>&</sup>lt;sup>22</sup> Business is defined as office, research & development, light industry, general industrial, or storage & distribution uses.

<sup>&</sup>lt;sup>23</sup> the term 'industrial space' is used to refer to both manufacturing (E(g)(iii)/B2) and warehouse and distribution (B8) uses.

seizing and delivering upon opportunities to make significant statements of intent such as new science/office/business parks, continued support for economic growth in existing employment areas and support for town centre regeneration and growth; and coordinate employment land policies to secure and support the retention of employment land necessary to provide a mix and choice of high quality sites and locations<sup>24</sup>.

- 3.3.10 Given its constrained land supply position, the adopted Local Plan had sought to protect and maximise the use of existing main employment areas, whilst taking a positive approach to allow small extensions to Manor Royal outside of the safeguarded land. Given the constraints posed by safeguarding, the 2015 Local Plan introduced a sequential approach to identifying appropriate locations for new business-led growth, focusing respectively on delivering sites on:
  - i. Land within Crawley, in the north of the borough (this would be reliant on the ability to remove safeguarding for a potential future southern runway at Gatwick Airport):
  - ii. Land at Crawley/Gatwick, in the areas immediately adjoining the borough;
  - iii. Land near Crawley/Gatwick.
- 3.3.11 CBC actively engaged throughout the Reigate and Banstead Development Management Plan evidence preparation, consultation and examination process in relation to the allocation of a Strategic Employment Site in Reigate and Banstead borough. The Horley Strategic Business Park, allocated by Policy HOR9 of the Reigate and Banstead Development Management Policies DPD, is anticipated to supply approximately 200,000 square metres of office-led employment floorspace. The allocation will meet a significant proportion of Crawley's identified office needs from the adopted Crawley Local Plan 2015, though will not meet any of its outstanding industrial needs, including those identified in the Local Plan Review.
- 3.3.12 Access to high quality digital infrastructure will be important to supporting economic growth and enhancing the provision to local communities, with investment in full fibre broadband connectivity identified as a priority in both the Coast to Capital LEP Strategic Economic Plan and in the Gatwick Diamond Local Strategic Statement. West Sussex councils, including Crawley, are working together to build full fibre infrastructure that will connect key public sector sites, capable of delivering speeds from 1,000 megabits per second (1 gigabit) to meet the future need of public services. There is a commitment to providing greater coverage of full fibre within the county by working with the market to benefit homes and businesses in the future. Joint discussions regarding policy wording have also taken place.
- 3.3.13 To inform work on the Crawley Retail, Commercial Leisure and Neighbourhood Needs Assessment, all local authorities within Crawley's retail catchment area were contacted. Their input into the study was requested to help understand the retail/leisure position for each authority, and they were advised of telephone surveys being undertaken as part of the study.
- 3.3.14 Table 3.4 summarises the key methods and outputs which have been progressed in relation to meeting the Duty to Cooperate in preparing the Submission draft Local Plan Review in relation to Economic Growth.

<sup>&</sup>lt;sup>24</sup> Gatwick Diamond Local Strategic Statement 2016, Priority Theme 1, pages 24-28 (June 2017) Chilmark Consulting: <a href="https://crawley.gov.uk/sites/default/files/documents/PUB344429.pdf">https://crawley.gov.uk/sites/default/files/documents/PUB344429.pdf</a>

Table 3.4: Economic Growth Cooperation

| Authorities  | Cooperation  | Outputs   |
|--|--|---|
| West Sussex and<br>Greater Brighton<br>(see Table 1.1 for<br>membership)                           | See Table 3.2 above.   | See Table 3.2 above.  |
| Gatwick Diamond<br>Authorities (see<br>Table 1.1 for<br>membership)                                | Joint commissioning and adoption of the Gatwick Diamond Local Strategic Statement.   | Joint strategic Priority Themes across the authorities for "1. Achieving A Sustainable Economy and Prosperity including Supporting Low Carbon Growth"; "2. Investing in Urban and Rural Centres" and "4. Education and Skills". |
| Crawley Borough,<br>Horsham and Mid<br>Sussex Districts and<br>West Sussex<br>County               | Meetings as Northern West Sussex Authorities to discuss strategic emerging matters, evidence base and Local Plan Reviews.  | NWS Statement of Common<br>Ground (July 2023).  |
| Crawley Borough,<br>Horsham and Mid<br>Sussex Districts  | Joint commission of Economic Growth Assessment Update to secure up-to-date evidence in relation to economic needs for the three authority areas within the context of the Northern West Sussex. Sharing of brief and findings of local authority- specific EGA updated.  | Northern West Sussex Economic<br>Growth Assessment (January<br>2020)<br>Crawley Focused EGA update<br>(September 2020)<br>Crawley EGA Update (January<br>2023)  |
| Crawley and<br>Reigate and<br>Banstead Boroughs  | Representations to the RBBC Development Plan Document and attendance at the Examination Hearing Sessions as well as on-going discussions in relation to Strategic Site proposals.  This has included sharing of draft evidence between the local authorities, with RBBC having shared draft evidence relating to the Horley Strategic Business Park allocation and CBC having shared the draft NWS EGA and Crawley focused update. | RBBC adoption of the Reigate and Banstead Borough Council Development Plan Document and allocation of Horley Business Park. Statement of Common Ground agreed (February 2021).  |
| Crawley Borough<br>and West Sussex<br>County   | Liaisons and agreement in relation to High quality communications connectivity. This has included meetings with WSCC, WSCC input into policy drafting, and attendance at WSCC digital conference.  | Agreed draft Local Plan Policy IN3:<br>Supporting High Quality<br>Communications.   |
| Reigate & Banstead, Mole Valley, Tandridge, Mid Sussex, Horsham, Epsom & Ewell, Wealden, Sevenoaks | Information request with regards to planned retail and commercial leisure development.   | Crawley Retail, Commercial<br>Leisure and Town Centre<br>Neighbourhood Needs Assessment<br>(2020)   |
|  | One-to-one discussions   | Statements of Common Ground agreed with:  → Mid Sussex District Council → Horsham District Council → Arun District Council → Mole Valley District Council → Reigate & Banstead Borough Council                                  |

Outstanding Issues & Ongoing Cooperation

Action: Ongoing discussions in relation to strategic employment locations, particularly related to transport implications with West Sussex County Council and Reigate and Banstead Borough Council.

3.4 Issue D: Gatwick Airport

Extent of the Issue

- 3.4.1 Gatwick Airport lies within the borough of Crawley and at peak times, prior to the Covid-19 pandemic, was the busiest single runway airport in the world. In 2018/19, Gatwick Airport handled 46.4million passengers. The presence and operation of an international airport within the borough generates specific planning issues which need to be addressed by local planning policies. The Airport generates a significant number of economic benefits both directly through its own employment requirements but also, indirectly, through the wider benefits to the regional and local economy which make Crawley and the wider Gatwick Diamond area highly attractive to employers and businesses. However, it also creates significant environmental impacts particularly as a result of air traffic movements and surface access to the airport. The airport operator and the councils around the airport work together to maximise the benefits associated with the airport whilst seeking to reduce any significant adverse effects.
- 3.4.2 The council is consulted on any developments which the airport operator proposes to undertake under its permitted development rights. The council, as the Local Planning Authority, also determines any planning applications for more significant developments which are not classified as permitted development. Development required to support the growth in capacity of the airport over 10 million passengers per annum, as is currently proposed by the Airport for the routine use of the northern standby runway, is a Nationally Significant Infrastructure Project (NSIP) under the Planning Act 2008, and is to be determined by the Secretary of State for Transport, advised by the Planning Inspectorate, through the Development Consent Order (DCO) process. Gatwick Airport Ltd submitted their DCO application on 6 July 2023.

## Nature of Cooperation

- 3.4.3 Whilst Gatwick Airport is located within CBC's administrative boundaries, a range of impacts affect a much wider area. Reflecting this, there are a number of established groupings relating to the functioning and development of Gatwick Airport across a range of administrative and professional and technical areas. The local authorities neighbouring the airport work together at officer (the Gatwick Officers Group/the GOG Steering Group) and member (the Gatwick Joint Local Authorities) level (see Table 1.1 for membership), as well as the Chief Executives and leaders meeting regularly. The authorities also take part in the Gatwick Airport Consultative Committee (GATCOM), which is also attended by a range of stakeholders including Gatwick Airport Limited, parish councils, business and airline representatives and local environmental groups. Some of the authorities including Crawley also take part in the Noise and Track Monitoring Advisory Group, and the Noise Management Board.
- 3.4.4 There is a long-standing S106 Agreement between Gatwick Airport Limited (GAL), Crawley Borough Council and West Sussex County Council to ensure that, as the Airport grows, measures are in place to minimise, so far as possible, its short and longer-term environmental impacts; and to maintain and enhance the ways the parties share information and work together to bring benefits to the Airport and the communities it serves. The Agreement includes financial commitments and monitoring obligations on the Airport operator. The surrounding districts and counties, with the exception of Kent County Council, are named in the Agreement as Adjoining

Authorities, and it places obligations on Crawley Borough Council to meet with them regularly to discuss and consider the S106, current and emerging issues related to operation, growth and development of the Airport, including its Master Plan, airport parking, air quality, noise and surface transport. These arrangements are further detailed in a supporting Memorandum of Understanding (2009) between the Gatwick Local Authorities.

3.4.5 The S106 Agreement also commits the council and West Sussex to meet with GAL regularly to provide feedback on issues being raised through the Gatwick Officers Group and Gatwick Joint Local Authorities, and to contribute towards undertaking and funding annual monitoring of the obligations. The latest S106 Agreement was signed in May 2022 and expires in December 2024. As required by the Agreement, discussions have already commenced with GAL to update it, in conjunction with work on the DCO.

### Impacts of COVID-19

3.4.6 The authorities, GAL, and the LEP worked together to understand the impacts caused by the Covid-19 pandemic on the local economy. These were particularly significant in the Crawley/Horley area due to its reliance on aviation and related employment sectors. This was explored further through the Crawley focused EGA update (September 2020) and Crawley published an Economic Recovery Plan in 2021. Passenger demand at the airport is now increasing rapidly, with 70.4% of 2019 passenger demand being achieved in 2022.

Potential Growth of the Airport (Development Consent Order)

3.4.7 The authorities are also collaborating and working with GAL to understand the implications of the proposed Northern Runway NSIP project on the environment, community and economy, and to respond to the DCO application to ensure that Gatwick Airport and the Planning Inspectorate are aware of the councils' positions in relation to the opportunities and implications associated with airport growth. GAL has arranged a series of 95 Topic Working Groups covering, for example, technical matters such as noise, air quality, aviation capacity and forecasting and socioeconomics which the council has sought to engage with. Discussions are ongoing between the authorities and GAL regarding the drafting of Statements of Common Ground and the emerging s106 and Requirements. In August 2022 the Gatwick authorities were successful in a joint bid to DLUHC's NSIP Innovation and Capacity Fund which has provided funding for the joint commissioning of external consultant expertise and for a Coordinator post.

#### Airport Parking

- 3.4.8 The airport operator is on track to achieve the target of 48% non-transfer passengers arriving at the airport by public transport, but this still requires a significant amount of on-airport parking facilities for those passengers that choose to access the airport by private car. There are some existing authorised sites off-airport, but also many unauthorised sites, or requests for planning permission. Sites within the airport boundary provide the most sustainable location for any additional long stay parking as they are close to the terminals and can help reduce the number and length of trips. Also, the Airport operator is responsible for meeting the modal split target and it is important that the level of provision of car parking spaces can be appropriately managed in the context of its sustainable transport strategy. The Gatwick Local Authorities work together with GAL to undertake an Annual Parking Survey of on and off airport parking provision (authorised and unauthorised) and also participate in the Surface Access Forum.
- 3.4.9 Table 3.5 summarises the key methods and outputs which have been progressed in relation to meeting the Duty to Cooperate in preparing the Submission draft Local Plan Review in relation to Gatwick Airport.

Table 3.5: Gatwick Airport Cooperation

| Authorities   | Cooperation   | Outputs   |
|---|---|---|
| Crawley Borough and<br>West Sussex County<br>and Gatwick Airport                                | Meetings, communications and tracked-<br>change amendments to update the S106 and<br>agree amended wording where required.  | S106 Agreement, including financial commitments and noise and air quality monitoring obligations on the Airport operator.   |
|   |   | Surface transport improvements.   |
|   |   | Annual Monitoring Report and independent verification of performance.   |
| Gatwick Authorities<br>(see Table 1.1 for<br>membership)  | Regular Gatwick Officer Group and Gatwick Joint Local Authority meetings and/or electronic updates. More specialised cross-authority officer engagement relating to specific aspects of the S106 legal agreement. | Regular discussion at officer and member level on airport- related issues including noise, air quality, airport parking, Memorandum of Understanding 2008.  Outside of the Local Plan process,  |
|   | Attendance at GATCOM.   | discussion of the DCO process, including with GAL.  |
| Gatwick Diamond<br>Authorities (see<br>Table 1.1 for<br>membership)                             | Joint commissioning and adoption of the Gatwick Diamond Local Strategic Statement.  | Joint strategic Priority Themes across the authorities for "1. Achieving A Sustainable Economy and Prosperity including Supporting Low Carbon Growth"; "2. Investing in Urban and Rural Centres"; "4. Education and Skills"; "5. Infrastructure"; and "6. High Quality Natural Environment, Countryside and Landscape". |
| Reigate & Banstead<br>Borough<br>Tandridge District<br>Horsham District<br>Mole Valley District | One-to-one discussions and Surface Access Forum   | Comparable Gatwick Parking Policies (adopted and emerging) across the adjoining areas. Success at Appeals regarding offairport parking.   |
|   | One-to-one discussions  | Statements of Common Ground agreed with:  → Northern West Sussex Authorities  → Mid Sussex District Council → Horsham District Council → Reigate & Banstead Borough Council → Mole Valley District Council → Tandridge District Council   |

Outstanding Issues & Ongoing Cooperation

Action: Ongoing discussions and updating of current S106 Agreement

Action: Collaboration with neighbouring districts, boroughs and counties to understand the implications of the proposed Northern Runway Nationally Significant Infrastructure Project (NSIP) on the environment, community and economy, and to respond to the Development Consent Order (DCO) application.

Action: Continued cooperation and engagement in Gatwick-related member and officer groups, including specific interest groups for Noise, Air Quality and Surface Transport.

3.5 Issue E: Key Transport Routes and Sustainable Movement

Extent of the Issue

**Key Transport Routes** 

- 3.5.1 Crawley has excellent transport connections, lying adjacent to the M23, close to the M25 and on the main railway line linking London to the south coast.
- 3.5.2 The town itself is served by an extensive bus service network including a guided bus service, Fastway, as well as four railway stations and a network of green corridors which provide attractive pedestrian and cycle routes through the neighbourhoods and into the Town Centre and out into the countryside. The National Cycle Routes NCN20 (London to Brighton) and NCN21 (from Greenwich to Eastbourne, and forming part of the "Avenue Verte" Greenway, linking London to Paris) also run through the borough.
- 3.5.3 Transport modelling carried out by Crawley Borough Council indicates that the development strategy set out in the Crawley Local Plan would be able to be delivered, subject to mitigation measures to manage peak traffic impacts, although one impacted location remains to be mitigated. Further work was undertaken to resolve this location and this demonstrates deliverability of the mitigation strategy. This has been agreed with West Sussex County Council Highways Authority and National Highways. However, where significant strategic development over the longer-term is being proposed by Homes England west of but adjacent to Crawley, the impacts on the already congested highway network within and around the town becomes severely affected. The principle of the need for a 'western link road' for Crawley (to be referenced/considered as a multi-modal corridor) has long been established and remains an aspiration of the three councils: CBC, HDC and WSCC.

#### Sustainable Movement

- 3.5.4 National and local policy requires that any residential proposals for large applications need to be based on sustainable public transport, cycling and walking. Discussions between CBC, HDC and WSCC relating to proposed strategic development adjacent to Crawley have involved ensuring the provision of public transport and active travel routes into Crawley.
- 3.5.5 This has included considerations for the expansion and enhancement of the existing public transport, cycle and footpath networks in Crawley and prevention of faster or simpler car routes directly into the town from the development in Horsham. This is to ensure sustainable and active travel remains attractive for most short to medium journeys and reduces the impact of additional traffic on the congested existing highway network. The Crawley western link multi-modal transport corridor forms a key part in this. In addition, consideration is being given to opportunities for new public transport links connecting from the proposed new neighbourhoods for Crawley to any key facilities and services to be provided within other developments in Horsham. Discussions have been strongly led by the principle that such proposals for residential development to the west of Crawley will be required to establish development form based on compact layout and scale in order to maximise sustainable movement and public transport viability.

### Nature of Cooperation

3.5.6 Whilst the detailed individual technical evidence work needed to support each local authority Local Plan has been prepared primarily on a borough or district-wide basis, this has been set within the strategic context of the wider transport network. This

- includes ensuring the work is coordinated across the county by the county council and across county boundaries into Surrey between the two adjoining county authorities.
- 3.5.7 The Transport Modelling for the Crawley Local Plan has been undertaken at a similar time as that being prepared for Horsham district as part of the Horsham Local Plan Review. This has allowed for as much alignment as possible across the two Local Plan proposed development levels. The draft Plan for Crawley seeks to identify an area of land from the borough boundary with Horsham to the A23 (north of County Oak) for the alignment of a route for a Crawley western link multi-modal transport corridor. Discussions are ongoing with HDC to seek to secure a similar allocation reserving land within the emerging draft Horsham Plan to link this fully to the A264. This should be designed to maximise sustainable and active travel options into Crawley and towards Horsham to access services and facilities, and facilitate a significant modal shift away from using the car for short and medium journeys, from the start of occupation of any development.
- 3.5.8 The Area of Search for the corridor currently identified through Crawley includes land also safeguarded for future potential runway expansion to the south of Gatwick Airport. Detailed work was commissioned by CBC, in partnership with WSCC, to refine this Area of Search as it runs through Crawley borough, by looking at critical constraints and opportunities along potential route options. GAL, the EA, HDC and Homes England were engaged throughout this study as key stakeholders. The Area of Search set out on the draft Local Plan Map, and referred to in the associated draft Local Plan Policy ST4, has subsequently been amended accordingly in line with the outcomes from this Study.
- 3.5.9 Within Horsham district, two new station sites along the Arun Valley line between Crawley and Horsham, at North Horsham and Kilnwood Vale, have been proposed, both of which are associated with planned new developments for housing and employment. Joint working with Horsham District Council, West Sussex County Council, Network Rail, the train providers, Department for Transport and the Coast to Capital LEP, has looked into the feasibility of one or both of these being progressed. The study has concluded that at most one new station could be accommodated on the line and there continues to be concerns about the negative impacts of a new station on rail performance and bus patronage which would need to be overcome for a station to come forward.
- 3.5.10 The West Sussex and South Downs National Park Joint Minerals Local Plan (July 2018) Partial Review (March 2021) safeguards the railheads at Crawley Goods Yard from inappropriate neighbouring development that may prejudice its continuing efficient operation. This is shown on the draft Crawley Local Plan Map along with the associated Safeguarded Buffer Zone. This is recognised in the draft Crawley Borough Local Plan allocation at Tinsley Lane (Local Plan Policy H2 and paragraph 12.53) which requires development to be carefully planned, laid out and designed to minimise potential future conflicts and constraints on the important minerals function of the adjacent safeguarded minerals site.
- 3.5.11 Table 3.6 summarises the key methods and outputs which have been progressed in relation to meeting the Duty to Cooperate in preparing the Submission draft Local Plan Review in relation to Key Transport Routes.

Table 3.6: Key Transport Routes Cooperation

| Authorities     | Cooperation                                | Outputs                        |
|-----------------|--|--------------------------------|
| Gatwick Diamond | Joint commissioning and adoption of the    | Joint strategic Priority Theme |
| Authorities     | Gatwick Diamond Local Strategic Statement. | across the authorities for "5. |
|                 |  | Infrastructure".               |

| Authorities  | Cooperation   | Outputs  |
|--|---|--|
| Crawley and TfSE  West Sussex  | Crawley /Gatwick included in the Inner Orbital Study Forum and the South Central Radial Area Study Forum.  Review of the West Sussex Transport Plan.  | TfSE Strategic Investment Plan for<br>the South East March 2023,<br>including Crawley Western Link<br>Road in proposed interventions,<br>as well as active travel and bus<br>improvements.<br>West Sussex Transport Plan.  |
| County Council and Districts and Boroughs                              |   |  |
| Crawley, West<br>Sussex County and<br>National Highways                | Joint preparation of Transport Modelling for the Local Plan Review to understand the implications of incremental development levels above the existing adopted Local Plan as part of the Local Plan Review period beyond 2030.  Additional sensitivity testing requirements defined.  | Transport Modelling Study and sensitivity test outcomes.  Draft SoCG with National Highways  Draft Checklist against Circular 01/2022  |
| Crawley, Mid<br>Sussex, Horsham<br>Districts and West<br>Sussex County | Meetings as Northern West Sussex Authorities to discuss strategic emerging matters, evidence base and Local Plan Reviews.   | NWS Statement of Common<br>Ground.   |
| Crawley, West<br>Sussex County and<br>Horsham District                 | Discussions with the Rail Industry regarding potential new rail stations along the Arun Valley Line, associated with new developments between Horsham and Crawley.  | Draft Network Rail Timetable Study.  Draft WSP Timetable Study   |
| Crawley Borough,<br>Horsham District<br>and West Sussex<br>County      | <ul> <li>On-going discussions in relation to Strategic Site proposals, including:         <ul> <li>shared coordination of Transport Modelling;</li> <li>approach to Crawley Western Link Road;</li> <li>development of potential routes and service frequency for extensions to the Fastway Bus network;</li> <li>discussion of key cycle and walking routes based upon the findings of the CBC Local Cycling and Walking Infrastructure Plan.</li> </ul> </li> </ul> | Jointly Signed PPA for preapplication discussions for first phase of Homes England proposals.  CBC comments on Submitted Environmental Impact Assessment Scoping Opinion for development on land west of Ifield.  Crawley Submission draft Local Plan supporting text, paras. 12.17 – 12.23 and Policy ST4.  Crawley Western Link Road Study.  CBC/HDC Statement of Common Ground. |
| Crawley Borough,<br>Mid Sussex District<br>and West Sussex<br>County   | Discussions in relation to potential impacts on the local highway network from strategic development proposals at Crabbet Park.   | CBC/MSDC Statement of<br>Common Ground   |
| Crawley and<br>Tandridge District                                      | Discussions and consideration of the transport modelling associated with the Tandridge District Plan and implications for the road network within and close to Crawley.   | CBC/TDC Statement of Common Ground.  |
| Crawley and<br>Reigate & Banstead<br>Borough                           | Discussions on the implications for the local highway network, particularly in relation to the Strategic Employment Allocations.  | CBC/RBBC Statement of Common Ground agreed (February 2021).  |

Outstanding Issues & Ongoing Cooperation

- Action: Further work is needed to understand the combined transport impacts of the two final Local Plan documents for Crawley and Horsham, once HDC agree and publish the Submission Draft Horsham Local Plan.
- Action: There should be a clear commitment by the three authorities (CBC, HDC and WSCC) and Homes England to the full delivery of the Crawley western multimodal transport link corridor, with funding models and inter-modal alignment in place for the entire route as part of the 'first phase' of development west of Crawley. The parties to further engage with Gatwick Airport to explore options for detailed routes in relation to safeguarding, and appropriate approaches to the eastern section.
- Action: Further work is needed to understand the combined transport impacts of the two final Local Plan documents for Crawley and Mid Sussex, once MSDC agree and publish the Submission Draft Mid Sussex District Local Plan.
- Action: Continued work is needed in relation to ensuring sustainable and active travel aspirations are realised and maximised for strategic new development of new neighbourhood urban extensions to the east and west Crawley. This will seek to ensure additional traffic is not created within the town, and also to potentially relieve some of the existing congestion on the highway network to create high quality, safe, active travel routes. This includes expansion of the existing network and creating high quality compact development through planned layouts to ensure the viability of public transport.
- Action: To continue work with WSCC and RBBC, where development with strategic transport implications is proposed close to the authorities' common administrative boundary, to establish a joint planning policy position to support positive and sustainable development management and maximise infrastructure and sustainability benefits. In particular to continue to discuss any impacts on the strategic road network particularly the M23, the A23 and the local road network, including Balcombe Road, and jointly explore opportunities for transport improvements.
- 3.6 Issue F: Flooding and Flood Risk

Extent of the Issue

- 3.6.1 Crawley borough sits at the southern end of the Upper Mole catchment, close to where it rises at Horsham before flowing northwards towards the River Thames. For Crawley, development (particularly where it increases runoff into the river system) could impact on river flooding downstream within the River Mole catchment. This can have implications for Gatwick Airport and neighbouring authority areas, particularly Reigate & Banstead and Mole Valley.
- 3.6.2 Flash flooding from surface water run-off and/or sewer overload has also been an issue across the borough, following heavy localised rainfall events. This issue is not limited to areas identified by the EA flood risk maps. It is a critical issue for Crawley as the clay soil and density of urban development adds to the 'flashy' nature of the catchment and increases the volume of surface water run-off and of run-off via the sewage system. Further development could increase the risk of this type of flooding if not designed properly, potentially increasing flood risk within and beyond the borough.

Nature of Cooperation

3.6.3 Measures to manage and understand fluvial flood risk on a strategic level are supported by expertise from the Environment Agency, whilst the management of

- surface water flooding is supervised by the County Council. Consenting and enforcement of changes to smaller watercourses has been delegated down to the district and borough level within West Sussex.
- 3.6.4 Measures including agreed Local Plan policy wording in relation to development and flood risk have evolved from joint working with neighbouring authorities, including WSCC as Lead Local Flood Authority and the EA. The preparation of a Local Flood Risk Management Strategy, and also Policy for the Management of Surface Water, is the result of working together with the County Council through joint Flood Risk Management meetings. Crawley's Strategic Flood Risk Assessment has been prepared jointly with Horsham District Council, in partnership with the Environment Agency, within the context of the wider river basin area. The West Sussex Flood Risk Management Group (comprised of: WSCC; the EA Southern & Thames; Southern Water Services; and the seven Borough and District Councils within West Sussex) plans and acts to reduce the risk and consequence of flooding now and in the future.
- 3.6.5 Table 3.7 summarises the key methods and outputs which have been progressed in relation to meeting the Duty to Cooperate in preparing the Submission draft Local Plan Review in relation to Flooding and Flood Risk.

Table 3.7: Flooding and Flood Risk Cooperation

| Authorities       |   | Outputs                           |
|-------------------|---|-----------------------------------|
| Authorities       | Cooperation                                       | Outputs                           |
| Gatwick Diamond   | Joint commissioning and adoption of the           | Joint strategic Priority Theme    |
| Authorities       | Gatwick Diamond Local Strategic Statement.        | across the authorities for "5.    |
|                   |   | Infrastructure" and "6. High      |
|                   |   | Quality Natural Environment,      |
|                   |   | Countryside and Landscape".       |
| West Sussex Flood | Regular meetings attended by local authority      | Local Flood Risk Management       |
| Management        | planners and drainage engineers, plus             | Strategy.                         |
| Group             | Environment Agency and Southern Water             | West Sussex Lead Local Flood      |
|                   | Services.   |                                   |
|                   |   | Authority Policy for the          |
|                   |   | Management of Surface Water.      |
| Crawley, Reigate  | Joint commission of the Water Cycle Study         | Gatwick Sub-Region Water Cycle    |
| and Banstead      | Update.   | Study (August 2020)               |
| Borough, Mid      |   |                                   |
| Sussex and        |   |                                   |
| Horsham Districts |   |                                   |
| Crawley and       | Joint commission of Strategic Flood Risk          | Crawley Borough and Upper Mole    |
| Horsham District  | Assessment  | Level 1 Strategic Flood Risk      |
|                   |   | Assessment (September 2020)       |
| Crawley Borough,  | On-going discussions in relation to Strategic     | Jointly Signed PPA for pre-       |
| Horsham District  | Site proposals, including in relation to flooding | application discussions for first |
| and West Sussex   | and drainage expertise.                           | phase of Homes England            |
| County            |   | proposals.                        |
|                   |   | CBC comments on Submitted         |
|                   |   |                                   |
|                   |   | Environmental Impact Assessment   |
|                   |   | Scoping Opinion for development   |
|                   |   | on land west of Ifield.           |
|                   |   | Crawley Submission draft Local    |
|                   |   | Plan supporting text.             |
|                   |   | 5                                 |
|                   |   | CBC/HDC Statement of Common       |
|                   |   | Ground (in preparation).          |
| Environment       | EA has provided advice in relation to the SFRA    | Crawley Borough and Upper Mole    |
| Agency            | and also application of the sequential test for   | Level 1 Strategic Flood Risk      |
|                   | site allocations.                                 | Assessment (September 2020).      |

| Authorities | Cooperation            | Outputs  |  |
|-------------|------------------------|--|--|
|             |                        | Site Allocations and Flood Risk<br>Background Paper  |  |
|             |                        | Feedback on emerging Local Plan policies   |  |
|             | One-to-one discussions | Statements of Common Ground agreed with:  → NWS Authorities  → Mid Sussex District Council  → Horsham District Council  → Reigate & Banstead Borough Council  → Mole Valley District Council |  |

Outstanding Issues & Ongoing Cooperation

Action: Continued liaison with neighbouring authorities, Lead Local Flood Authority, and Environment Agency on matters of flood risk, mitigation and resilience.

Action: Update of Strategic Flood Risk Assessment 2020, in consultation with the Environment Agency, to reflect subsequent changes in Planning Practice Guidance. CBC commissioned study but consistent with 2020 Study area so will cover areas within Horsham, as agreed with HDC.

3.7 Issue G: Water Resources and Infrastructure

Extent of the Issue

Water Supply

- 3.7.1 Crawley is located within the South East, an area of serious water stress. Water stress is a measure of the level of demand for water (from domestic, business and agricultural users) compared to the available freshwater resources. It can cause deterioration of the water environment in both quality and quantity of water, and consequently restricts the ability of a waterbody to achieve 'good' status under the Water Framework Directive.
- 3.7.2 Changing climate conditions are expected to further aggravate water stress in Crawley. Drought is expected in increased frequency and severity and will put additional strain on reservoir and groundwater levels. Extreme rainfall events are also expected to become more frequent and to be more severe. Although seemingly counter-intuitive: increased risk of extreme rainfall can actually further aggravate water stress as most of this water does not soak through to recharge groundwater reserves but instead becomes surface water run-off increasing the risk of flooding.
- 3.7.3 Crawley's water supply is largely provided by Southern Water, and the borough is mainly located within its Sussex North supply area, alongside Horsham district, parts of Chichester district and parts of the South Downs National Park. Natural England has advised that, based on recent evidence, an adverse effect on the integrity of the Arun Valley Special Area of Conservation (SAC), Special Protection Area (SPA) and Ramsar features caused by Southern Water's abstraction of water for water supply to the Sussex North Water Resource Zone (WRZ) could not be excluded with certainty.

Waste Water Treatment

3.7.4 The Water Cycle Study Crawley Addendum Report (January 2021) identifies that the flow permit for Crawley Waste Water Treatment Works is likely to be exceeded towards the end of the 2030 (near the end of the AMP8 period). Thames Water has confirmed that the Works is close to its treatment capacity, and will exceed its permit

during the Local Plan period. A new permit from the Environment Agency is likely to require a tighter Ammonia, Biochemical Oxygen Demand (BOD) and suspended solids consent, likely requiring an upgrade to achieve. It should be noted that in the event of an upgrade to sewerage network assets being required, up to three years lead in time is usual to enable for the planning and delivery of the upgrade.

Nature of Cooperation

Water Supply

- 3.7.5 The Environment Agency and Natural England are working with Southern Water to try to identify a long term more sustainable water supply. In the meantime, whilst the adverse effect remains or is uncertain, development in the Sussex North WRZ must be certain not to add to this adverse effect, in accordance with Natural England's Position Statement issued on 14 September 2021. CBC continues to engage with the other affected authorities (see Table 1.1), Southern Water, Natural England, the EA and other bodies, to establish solutions to ensure water neutrality and unlock development.
- 3.7.6 A comprehensive governance structure was agreed across the authorities and organisations to oversee achievement of the above goals. This includes the following parties:
  - Department for Levelling Up, Housing and Communities (DLUHC)
  - Department for Environment, Food and Rural Affairs (Defra)
  - Natural England (NE)
  - Environment Agency (EA)
  - Ofwat
  - Southern Water (SW)
  - Chichester District Council (CDC)
  - Crawley Borough Council (CBC)
  - Horsham District Council (HDC)
  - Mid Sussex District Council (MSDC)
  - South Downs National Park Authority (SDNPA)
  - West Sussex County Council (WSCC)
- 3.7.7 Regular, productive meetings have been held at officer and senior management levels to ensure consistency and transparency and ensure timely progress is made reflecting the critical importance of resolving this situation for all. An Executive Board (made up of Local Authority Chief Executives and representatives from the government departments and statutory organisations) oversees the work of a Lead Officer Group. A Policy Group, Development Management Group and Offsetting Implementation Group were established to share detailed practice and coordinate issues arising across the Local Authorities. These feed into the Lead Officer Group. In addition, focused Sub-Groups have been established at appropriate points to undertake specific tasks.
- 3.7.8 A shared Water Neutrality Project Manager post, working for the joint Local Authorities across the Water Resource Zone, has been created to coordinate matters on water neutrality. This is initially funded by money obtained from the Coast to Capital LEP.
- 3.7.9 Crawley's adopted planning policy on water efficiency requires all new dwellings, including the subdivision of existing buildings into multiple dwellings, to achieve stringent water efficiency requirements, recognising that it is an area of serious water stress and reflecting the ambitions of the council and water supply companies to respond to this challenge. The current optional requirement set out in Building

Regulations<sup>25</sup> is 110 litres per person per day (l/p/d) (105 l/p/d with an additional 5 l/p/d for external use). Given the pressing issue of water stress, the draft Local Plan maintains this requirement for the parts of the borough outside the Sussex North WRZ.

- 3.7.10 However, the Building Regulations were last updated some time ago, and are designed to apply nationally. They do not specifically take into account the situation in the South East nor the particular circumstances in the Sussex North WRZ. In order to meet the legislative requirements of the Habitats Regulations, it is necessary for new development within the Sussex North WRZ to be water neutral. This means that for every new development, total water use in the region after the development must be equal to or less than the total water-use in the region before the new development. Water neutrality should be achieved by first ensuring that development is highly water efficient, and secondly by ensuring that the additional demand arising from development is offset within the Sussex North WRZ.
- 3.7.11 An evidence study was commissioned jointly by CDC, CBC and HDC to consider the extent of water needs across the whole Sussex North WRZ, consider the opportunities for achieving water neutrality and make recommendations in order for the affected authorities to progress with certainty that water neutrality can be achieved for the draft Local Plans alone and in-combination. The Study was published in three parts:
  - Part A: Individual Local Authority Assessment for Crawley and Chichester (July 2021)
  - Part B: In Combination Assessment (April 2022) (including Horsham)
  - Part C: Mitigation Strategy (November 2022)

Part C: Mitigation Strategy was agreed by the Sussex North WRZ Local Authority Chief Executives in October 2022 and endorsed by Natural England in November 2022. It was supported throughout by input from Southern Water, Environment Agency, Natural England and the Local Planning Authorities.

- 3.7.12 The Water Neutrality Study makes a clear recommendation that a tighter water efficiency standard, of 85l/p/d, is considered the necessary level for proposed new developments in the Sussex North WRZ, including that which falls within Crawley, in order to achieve certainty of water neutrality.
- 3.7.13 The Sussex North WRZ affected authorities have worked together on a joint Local Plan Policy approach, and jointly assessed this as part of each authorities' individual Sustainability Appraisals/Strategic Environmental Assessments (SA/SEA). Work is ongoing across the affected authorities and partner organisations to develop an Offsetting Implementation Scheme which will be run across the whole WRZ, led by the joint Water Neutrality Project Manager.

#### Waste Water Treatment

3.7.14 As a developer has the automatic right to connect to the sewer network under the Water Industry Act, the Infrastructure Provider may request a drainage planning condition if a network upgrade is required to ensure the infrastructure is in place ahead of occupation of the development. This will avoid adverse environmental impacts such as sewer flooding and/or water pollution. It will be important to ensure that growth is aligned with delivery of additional capacity at Crawley Waste Water Treatment Works. Waste Water/Sewage Treatment Works upgrades take longer to design and build. Implementing new technologies and the construction of a major treatment works extension or new treatment works could take up to ten years to plan, design, obtain approvals and build.

<sup>&</sup>lt;sup>25</sup> Building Regulations Approved Document G (Sanitation, Hot Water Safety and Water Efficient)

3.7.15 Table 3.8 summarises the key methods and outputs which have been progressed in relation to meeting the Duty to Cooperate in preparing the Submission draft Local Plan Review in relation to Water Resources and Waste Water.

Table 3.8: Water Resources Cooperation

| Authorities                  | Cooperation                                      | Outputs  |
|------------------------------|--|--|
| Gatwick Diamond              | Joint commissioning and adoption of the          | Joint strategic Priority Theme                       |
| Authorities                  | Gatwick Diamond Local Strategic Statement.       | across the authorities for "5.                       |
|                              |  | Infrastructure".                                     |
| Crawley Borough,             | Meetings as Northern West Sussex Authorities to  | NWS Statement of Common                              |
| Mid Sussex and               | discuss strategic emerging matters, evidence     | Ground (July 2023).                                  |
| Horsham Districts            | base and Local Plan Reviews.                     |  |
| Crawley Borough,             | Meetings to discuss the water and waste water    |  |
| Mid Sussex and               | infrastructure and potential new developments.   |  |
| Horsham District             |  |  |
| and Thames Water             |  |  |
| Crawley and                  | Joint commission of the Water Cycle Study        | Gatwick Sub-Region Water Cycle                       |
| Reigate and                  | Update. This work has also included liaison with | Study (August 2020)                                  |
| Banstead Boroughs            | South East Water, Southern Water, SES Water,     |  |
| and Mid Sussex and           | Thames Water, Environment Agency and Natural     |  |
| Horsham Districts            | England.   |  |
| Water Neutrality             | Significant joint work across the Sussex North   | Water Neutrality Study: Part A -                     |
| Chief Executives             | Water Resource Zone, considering the             | Individual Local Authority                           |
| Meeting – Crawley            | potentially significant ecological impacts of    | Assessment for Crawley and                           |
| Borough, Horsham             | groundwater abstraction at Pulborough, to        | Chichester.  |
| and Chichester               | assess the in-combination impacts of planned     | Water Neutrality Study: Part B –                     |
| Districts, South             | growth and options for achieving water           | In-Combination Assessment.                           |
| Downs National               | neutrality.                                      |  |
| Park Authority,              |  | Water Neutrality Study Part C –                      |
| West Sussex                  |  | Mitigation Strategy.                                 |
| County Council,              |  | Joint appointment of Water                           |
| Southern Water,              |  | Neutrality Officer for the WRZ                       |
| Environment                  |  | affected authorities.                                |
| Agency and Natural           |  | Ongoing work to devolop an                           |
| England.<br>Input from Arun, |  | Ongoing work to develop an Offsetting Implementation |
| Mid Sussex and               |  | Scheme.  |
| Waverley.                    |  | Jonethe.   |
| vvaveney.                    |  | Water Neutrality SoCG (July                          |
|                              |  | 2023)  |
|                              | One-to-one discussions                           | Statements of Common Ground                          |
|                              |  | agreed:  |
|                              |  | → Horsham District Council                           |
|                              |  | → Mid Sussex District Council                        |

Outstanding Issues & Ongoing Cooperation

Action: To establish an Offsetting Implementation Scheme in order to achieve water neutrality across the Sussex North Water Resource Zone in the short-medium-term and secure long-term multi-agency solutions for reducing harmful water abstraction at Pulborough.

Action: Continued liaison with Thames Water to understand Sewage Treatment Capacity and its timetable for upgrades at Crawley Wastewater Treatment Works, particularly in relation to longer term strategic development proposals "At Crawley".

### 3.8 Issue H: Green Infrastructure and Biodiversity

#### Extent of the Issue

- 3.8.1 Whilst the local policies within the Local Plan can ensure the implementation on a site-by-site basis of improvements, enhancements and extensions to the green infrastructure network, it is acknowledged that nature and landscapes do not respect administrative boundaries. The High Weald Area of Outstanding Natural Beauty, Priority Habitat Areas, Ancient Woodland and Landscape Character Areas are examples of such areas. In recent years it has become apparent that to reverse the national decline in biodiversity and to withstand future pressures such as climate change there needs to be an integrated landscape scale approach. This moves away from site based conservation to understanding how the landscape functions to support people and wildlife. The correct scale of this conservation is often broad; a leading example being the High Weald Area of Outstanding Natural Beauty (AONB). This is a nationally important landscape where great weight should be given to conserving the landscape and scenic beauty of the designation a small area of the High Weald AONB lies within the southern boundary of the borough.
- 3.8.2 The green landscaping in and around the built environment is a key part of Crawley's New Town character, as is the setting of the town, with a clear distinction between the urban area and countryside providing a sense of place for residents and visitors and ensuring accessible countryside remains within easy reach by foot. Connections to public rights of way which can be used for multiple types of recreation extend beyond the borough boundary.

#### Nature of Cooperation

- 3.8.3 By identifying the strategic linkages and critical habitats and areas of importance for the purposes of nature, flood alleviation and recreation across the wider area each individual administrative area understands the role it plays within this wider picture; and can highlight the important elements necessary for protection and enhancement. This will ensure green infrastructure at a landscape wide level can be properly planned for.
- 3.8.4 The Ashdown Forest Working Group was established to secure a consistent and agreed approach towards addressing the strategic cross boundary issue of air quality impacts on the Ashdown Forest Special Area of Conservation (SAC) arising from traffic associated with new development. The Working Group prepared and agreed a Statement of Common Ground in 2018 and has continued to meet and evolve agreed work to progress this further since. Joint agreement across the authorities was reached in 2022 to undertake joint air quality monitoring over the Ashdown Forest. A joint commission was established for this to be undertaken over a three year period on behalf of the Ashdown Forest Working Group authorities. Further recent agreements are progressing to develop a joint approach for transport modelling and air quality modelling needed by the authorities for future Habitats Regulations Assessments. This will mean there will be a consistent approach and consistency of data across the whole area, and the in-combination impacts will be established as an integral part of the evidence.
- 3.8.5 As set out in Section 3.7 above, in relation to Water Resources, additional water consumption within Crawley has been identified as having the potential to cause further harm to the Arun Valley Special Area of Conservation (SAC), Special Protection Area (SPA) and Ramsar habitats sites. Paragraphs 3.7.5 3.7.13 set out the measures taken by the councils to address this matter.
- 3.8.6 The Environment Act 2021 introduced new duties on Local Authorities and requirements on development in relation to environmental reporting, Biodiversity Net Gain and the development of Local Nature Recovery Strategies. CBC has engaged

- with the Sussex Local Nature Partnership, as a Supporting Authority, and as a member of the Sussex Biodiversity Record Centre Steering Group to understand these new expectations. Active participation has included through the Local Authorities Network and in the working group for the Sussex Local Nature Recovery Strategies. This has included CBC signatory to joint responses to government consultations on the implementation of the Environment Act 2021.
- 3.8.7 NatureSpace Partnership has made an application to Natural England to establish a District Licencing scheme for Great Crested Newts on behalf of the West Sussex Authorities of Crawley, Horsham, Mid Sussex, South Downs National Park and West Sussex County Council. It is understood this will be extended to the coastal West Sussex Authorities in due course. A similar District Licencing scheme is already established in Surrey and East Sussex, and is emerging in Hampshire (but not yet established and operational).
- 3.8.8 Table 3.9 summarises the key methods and outputs which have been progressed in relation to meeting the Duty to Cooperate in preparing the Submission draft Local Plan Review in relation to Green Infrastructure.

Table 3.9: Green Infrastructure Cooperation

|                                | Table 3.9: Green Intrastructure Cooperation   |                                     |  |  |  |  |
|--------------------------------|---|-------------------------------------|--|--|--|--|
| Authorities                    | Cooperation   | Outputs                             |  |  |  |  |
| Gatwick Diamond                | Joint commissioning and adoption of the   | Joint strategic Priority Theme      |  |  |  |  |
| Authorities                    | Gatwick Diamond Local Strategic Statement.  | across the authorities for "6. High |  |  |  |  |
|                                |   | Quality Natural Environment,        |  |  |  |  |
|                                |   | Countryside and Landscape".         |  |  |  |  |
| High Weald AONB                | Preparation, Adoption and Maintenance of the  | High Weald AONB Management          |  |  |  |  |
| Partnership (see               | High Weald AONB Management Plan.  | Plan 2019 – 2024.                   |  |  |  |  |
| Table 1.1 for                  |   |                                     |  |  |  |  |
| membership)                    |   |                                     |  |  |  |  |
| Ashdown Forest                 | Joint working across the wider area to address  | Ashdown Forest Statement of         |  |  |  |  |
| Working Group                  | the strategic cross boundary issue of air quality                                     | Common Ground (April 2018).         |  |  |  |  |
| (see Table 1.1 for membership) | impacts on the Ashdown Forest Special Area of Conservation (SAC) arising from traffic | Joint Air Quality Monitoring.       |  |  |  |  |
|                                | associated with new development.  | Joint Air Quality Modelling –       |  |  |  |  |
|                                |   | emerging approach.                  |  |  |  |  |
|                                |   | Joint Transport Modelling –         |  |  |  |  |
|                                |   | agreed, emerging approach.          |  |  |  |  |
| Sussex North WRZ               | See Table 3.8   | See Table 3.8                       |  |  |  |  |
| (see Table 1.1 for             |   |                                     |  |  |  |  |
| membership)                    |   |                                     |  |  |  |  |
| Sussex Nature                  | Meetings, training seminars and workshops to  | Joint responses to government       |  |  |  |  |
| Partnership: Local             | develop a shared understanding and consistent   | consultations.                      |  |  |  |  |
| Authorities                    | approach across the pan-Sussex Counties. In   |                                     |  |  |  |  |
| Network (see Table             | particular, to support the development and  |                                     |  |  |  |  |
| 1.1 for                        | implementation of Biodiversity Net Gain and   |                                     |  |  |  |  |
| membership)                    | support the preparation of the Sussex Local   |                                     |  |  |  |  |
|                                | Nature Recovery Strategies.   |                                     |  |  |  |  |
| Crawley, Mid                   | Meetings as Northern West Sussex Authorities to                                       | NWS Statement of Common             |  |  |  |  |
| Sussex and                     | discuss strategic emerging matters, evidence  | Ground.                             |  |  |  |  |
| Horsham Districts              | base and Local Plan Reviews.  |                                     |  |  |  |  |
| Crawley and                    | Joint commission of Eco-Serv GIS to understand  | Eco-Serv GIS (March 2019 and        |  |  |  |  |
| Horsham District               | opportunities and demands on the borough and  | January 2020)                       |  |  |  |  |
|                                | district's joining Green Infrastructure assets.                                       |                                     |  |  |  |  |
| Crawley, Mid                   | Participation as part of Gatwick Greenspace   | Ongoing funding secured for         |  |  |  |  |
| Sussex, Reigate and            | Partnership Authorities.  | delivery of enhancement             |  |  |  |  |
| Banstead, Mole                 |   | projects.                           |  |  |  |  |
| Valley, Horsham                |   |                                     |  |  |  |  |

| Authorities          | Cooperation  | Outputs   |
|----------------------|--|---|
| Districts, Horley    |  |   |
| Town, and Surrey     |  |   |
| and West Sussex      |  |   |
| Counties             |  |   |
| West Sussex and      | Participation as a member of the Steering Group    | Updated Local Wildlife Site data  |
| East Sussex          | for the Sussex Biodiversity Record Centre.         |   |
| Authorities          |  |   |
| Crawley Borough      | Joint commissioning of the Eco-Serv Report         | Eco-Serv Report 2019/2020   |
| and Horsham          | considering the multi-functionality and benefits   |   |
| District             | of Green Infrastructure.                           |   |
| Crawley Borough,     | On-going discussions in relation to Strategic Site | Jointly Signed PPA for pre-   |
| Horsham District     | proposals: including Urban Design expertise and    | application discussions for first   |
| and West Sussex      | Open Space evidence.                               | phase of Homes England  |
| County               |  | proposals.  |
|                      |  | CBC comments on Submitted Environmental Impact Assessment Scoping Opinion for development on land west of Ifield. |
|                      |  | Crawley Submission Local Plan.  |
|                      |  | CBC/HDC Statement of Common Ground.   |
| Crawley Borough,     | District Licencing scheme for Great Crested        | Application made to Natural   |
| Horsham District,    | Newts.   | England for the establishment of  |
| Mid Sussex District, |  | the District Licence.   |
| South Downs          |  |   |
| National Park, West  |  |   |
| Sussex County        |  |   |
| Council and          |  |   |
| NatureSpace          |  |   |
| Partnership          |  |   |

Outstanding Issues & Ongoing Cooperation

Action: Crawley Borough Council will support securing Biodiversity Net Gain and Nature Recovery, including through enhancements within the identified Biodiversity Opportunity Areas, in the borough and identify ways for delivering these through the Review of the Green Infrastructure SPD.

Action: Ongoing discussions into maintaining linkages from the existing neighbourhoods into the countryside as part of the Horsham District Local Plan evidence, policy preparation, consultation and examination in relation to Homes England's strategic development proposals for land to the west of Ifield to form a new neighbourhood for Crawley.

Action: Ongoing discussions as part of the PPA and development management processes on any masterplans, planning applications for Homes England's strategic development proposals for land to the west of Ifield to form a new neighbourhood for Crawley to maximise Green Infrastructure connections and enhancements along with securing the maximum Biodiversity Net Gain achievable.

Action: Ongoing discussions are necessary between Crawley and its adjoining authorities and the County Council in relation to ensuring Crawley maintains its character as a compact town in a countryside setting with good

accessibility and visual connectivity to the countryside and landscapes beyond the borough, in relation to any potential further urban extensions to the borough for the medium- to long-term, beyond the Plan period.

Action: CBC's continued involvement as part of the Sussex Nature Partnership Local Authorities Network and in the Sussex Local Nature Recovery Strategies to ensure Biodiversity Net Gain is secured within and through the urban areas as well as in the more rural and towns/villages of the districts within the county.

## Appendix A: List of Prescribed Bodies and Statutory Consultees

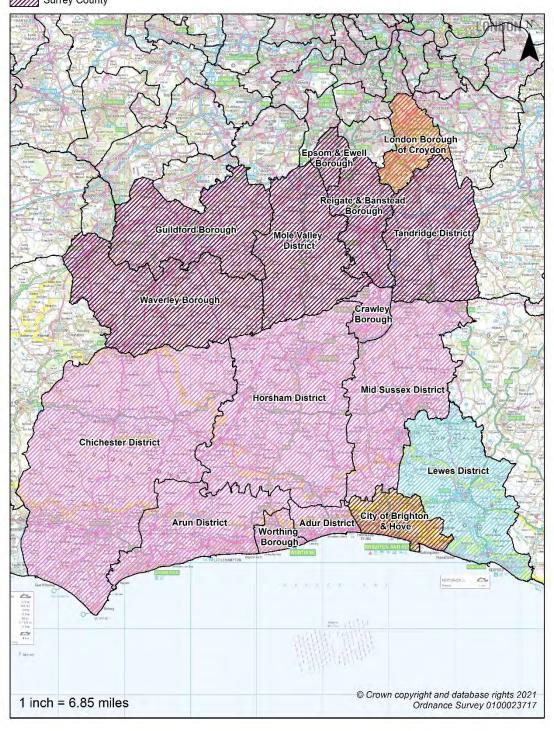
| Duty to Cooperate Prescribed Bodies  | Local Plan Statutory Consultees  |
|--|--|
| County Council:  | County Council:  |
| West Sussex County Council   | West Sussex County Council   |
| Adjoining Authorities: Horsham District Council Mid Sussex District Council Mole Valley District Council Reigate and Banstead Borough Council Tandridge District Council Surrey County Council | Adjoining Authorities: Horsham District Council Mid Sussex District Council Mole Valley District Council Reigate and Banstead Borough Council Tandridge District Council Surrey County Council |
| Other Gatwick Diamond Authorities:  Epsom and Ewell District Council   | Official Agencies: Environment Agency  |
| West Sussex Coastal Authorities: Adur and Worthing Councils Arun District Council Chichester District Council South Downs National Park Authority  | Historic England National Highways Natural England Network Rail Infrastructure Limited Local Police Authority  |
| Other Coastal Housing Market Area<br>Authorities:<br>Brighton and Hove City Council<br>Lewes District Council  | Strategic Health Authority Communications Water and Energy Providers Homes and Communities Agency  |
| Other East Sussex Authorities: Wealden District Council  |  |
| Other Surrey Authorities: Guilford District Council Waverley Borough Council   |  |
| Other Prescribed Bodies: Environment Agency Historic England National Highways Natural England   |  |
| Local Economic Partnership: Coast to Capital LEP   |  |

### Appendix B: Maps

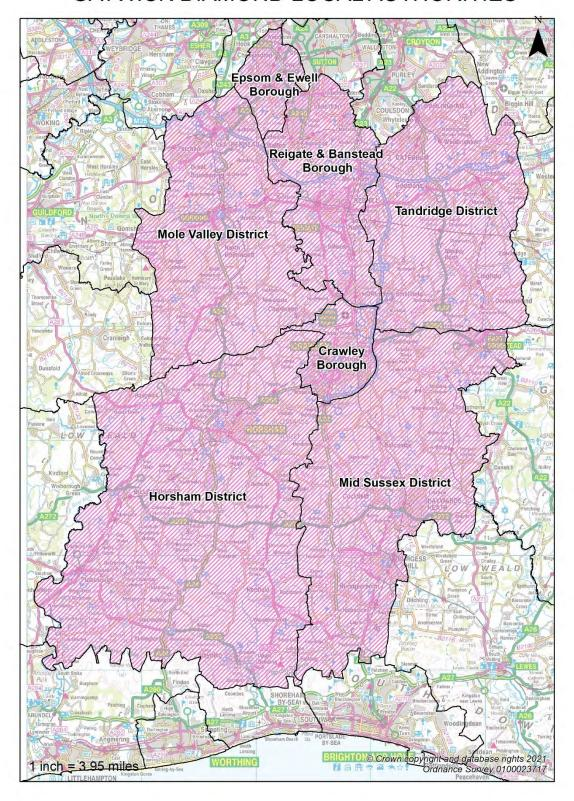
- i. Local Authority Areas
- ii. Gatwick Diamond Local Authorities
- iii. Housing Market Areas
- iv. West Sussex and Greater Brighton Strategic Planning Board Authorities
- v. Coast to Capital Local Enterprise Partnership Local Authority Areas
- vi. Ashdown Forest Working Group Authorities
- vii. Gatwick Officer Group Authorities
- viii. Sussex North Water Resource Zone

# LOCAL AUTHORITY AREAS



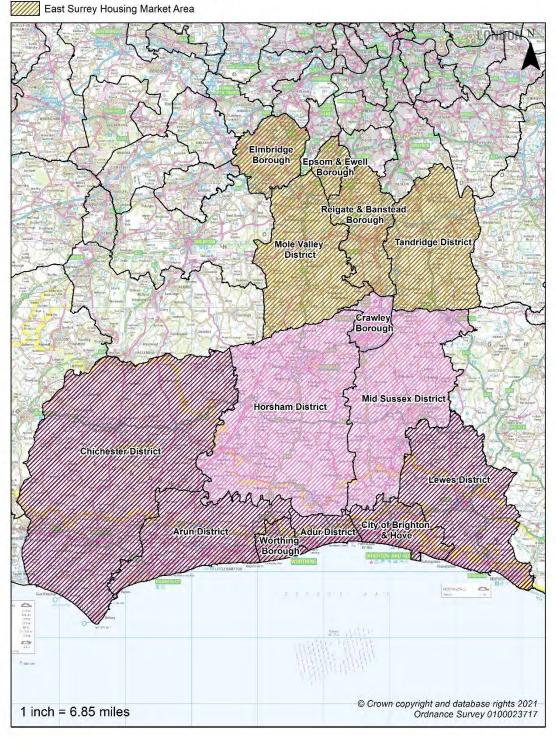


### **GATWICK DIAMOND LOCAL AUTHORITIES**

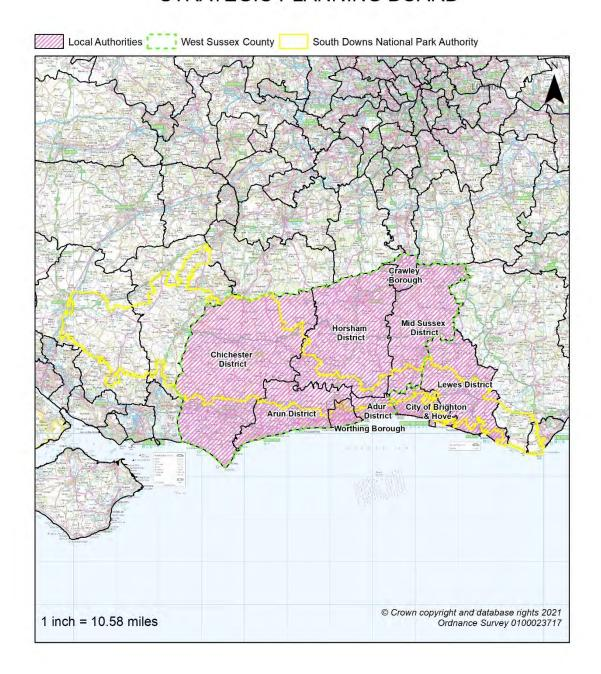


## HOUSING MARKET AREAS

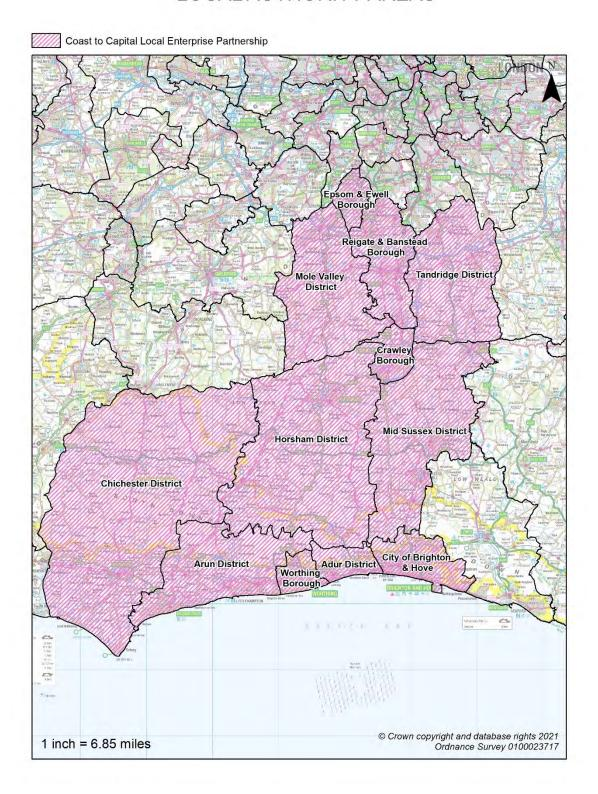
Northern West Sussex Housing Market Area
Coastal West Sussex Housing Market Area



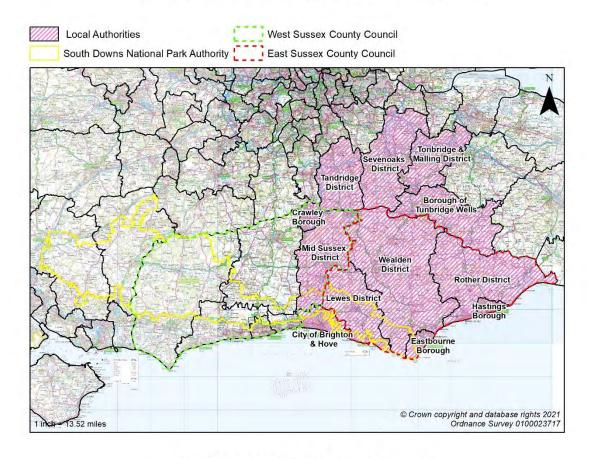
# WEST SUSSEX AND GREATER BRIGHTON STRATEGIC PLANNING BOARD



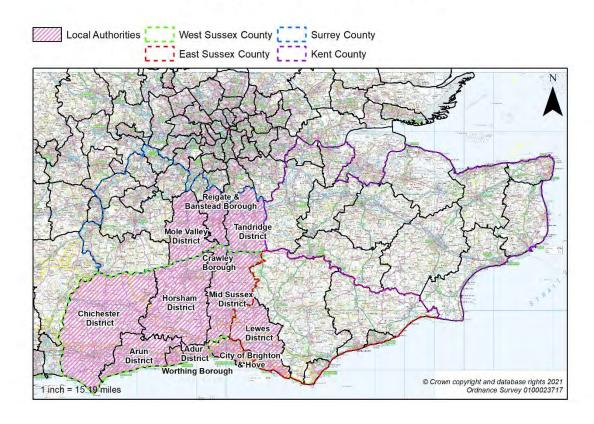
# COAST TO CAPITAL LOCAL ENTERPRISE PARTNERSHIP LOCAL AUTHORITY AREAS



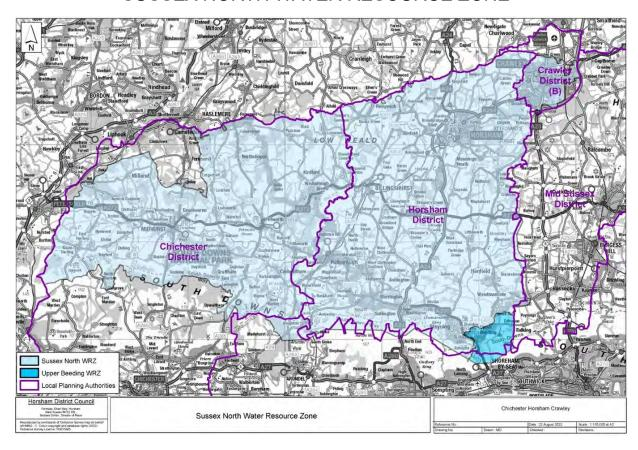
### ASHDOWN FOREST WORKING GROUP



### **GATWICK OFFICER GROUP**



## SUSSEX NORTH WATER RESOURCE ZONE



# Appendix C: Strategic Joint Working Mechanisms

| Level of<br>Cooperation<br>Mechanism                | Group   | Membership  | Key Issues Covered  | Dates of Meetings  | Outcomes   |
|---|---|---|---|--|--|
| Coast to Capital<br>Local Enterprise<br>Partnership |   | Chairman & Vice Chairman Private Sector — Business Representatives Public Sector — Leader Representatives Higher/Further Education Representative                         | Coast to Capital extends from London to the South East Coast. The role of Local Enterprise Partnerships is to rebalance the economy and to promote private sector employment growth. The LEP vision is to create an outward facing, high performing international business economy, with a reputation for being a good place to do business. Business and economic performance will be transformed so the area can compete in the global marketplace. |  | Grant funding provided to Sussex Water Resource Zone authorities for Water Neutrality Project Manager.   |
| Gatwick Diamond                                     | Gatwick Diamond<br>Members                            | Councillors: Portfolio Holders for Planning at Epsom and Ewell, Crawley, Horsham, Mid Sussex, Mole Valley, Reigate and Banstead, Surrey, Tandridge, West Sussex Councils. | <ul> <li>Memorandum of<br/>Understanding.</li> <li>Gatwick 2030<br/>Infrastructure Report</li> <li>Local Strategic<br/>Statement.</li> </ul>  | 27 July 2016<br>26 June 2017   | <ul> <li>→ Gatwick 2030 Infrastructure Report (2016)</li> <li>→ Memorandum of Understanding (2016)</li> <li>→ Gatwick Diamond Local Strategic Statement (2017)</li> <li>→ Joint Response to the London Plan EiP</li> </ul> |
|   | Gatwick Diamond Local<br>Authorities Officer<br>Group | Planning Officers from<br>Epsom and Ewell,<br>Crawley, Horsham,<br>Mid Sussex, Mole<br>Valley, Reigate and  | <ul> <li>Preparation of<br/>Memorandum of<br/>Understanding and<br/>Local Strategic<br/>Statement.</li> </ul>   | 28 April 2016<br>8 June 2016<br>26 July 2016<br>28 September 2016<br>6 December 2016 | → Gatwick Diamond Local Strategic Statement (2017)  → Joint Response to and Representation at the London Plan EiP (6 November 2018 and 25 January 2019)  |

| Level of         | Group             | Membership                       | Key Issues Covered                          | Dates of Meetings                   | Outcomes |
|------------------|-------------------|----------------------------------|---|-------------------------------------|----------|
| Cooperation      |                   |                                  |   |                                     |          |
| Mechanism        |                   | Danata ad Common                 |   | 2 May 2017                          |          |
|                  |                   | Banstead, Surrey,                | Supporting preparation                      | 2 May 2017<br>9 November 2017       |          |
|                  |                   | Tandridge, West Sussex Councils. | of Local Plans.                             | 13 February 2018                    |          |
|                  |                   | Sussex Councils.                 | Sharing of information.                     | 8 March 2018                        |          |
|                  |                   |                                  | Considering the                             | 23 May 2018                         |          |
|                  |                   |                                  | implications of the<br>London Plan, Ashdown | 18 July 2018                        |          |
|                  |                   |                                  | Forest, Coast to Capital                    | 3 October 2018                      |          |
|                  |                   |                                  | LEP and Gatwick                             | 8 January 2019                      |          |
|                  |                   |                                  | Airport.                                    | 3 June 2019                         |          |
|                  |                   |                                  | Understanding critical                      | 2 December 2019                     |          |
|                  |                   |                                  | cross boundary and                          | 26 April 2021                       |          |
|                  |                   |                                  | strategic issues.                           | 18 October 2021                     |          |
|                  |                   |                                  | 50.0058.0.05005.                            | 4 April 2022                        |          |
|                  |                   |                                  |   | 10 October 2022                     |          |
|                  |                   |                                  |   | 17 April 2023                       |          |
| West Sussex and  | Leaders and Chief | Councillors:                     | Duty to Cooperate is a                      | 14 July 2017                        |          |
| Greater Brighton | Executives        | Leaders of West                  | standing item on the                        | 17 November 2017                    |          |
|                  |                   | Sussex District and              | agenda for these                            | 26 January 2018                     |          |
|                  |                   | County Councils and              | meetings.                                   | 18 April 2018                       |          |
|                  |                   | South Downs National             |   | 25 May 2018                         |          |
|                  |                   | Park Authority                   |   | 25 July 2018                        |          |
|                  |                   |                                  |   | 12 October 2018                     |          |
|                  |                   |                                  |   | 9 November 2018                     |          |
|                  |                   |                                  |   | 23 November 2018<br>23 January 2019 |          |
|                  |                   |                                  |   | 8 March 2019                        |          |
|                  |                   |                                  |   | 25 July 2019                        |          |
|                  |                   |                                  |   | 31 October 2019                     |          |
|                  |                   |                                  |   | 27 January 2020                     |          |
|                  |                   |                                  |   | 24 February 2020                    |          |
|                  |                   |                                  |   | 23 October 2020                     |          |
|                  |                   |                                  |   | 19 November 2020                    |          |

| Level of<br>Cooperation | Group   | Membership  | Key Issues Covered   | Dates of Meetings  | Outcomes  |
|-------------------------|---|---|--|--|---|
| Mechanism               | Strategic Planning<br>Board                                   | Councillors: Portfolio Holders for Planning at West Sussex and Greater Brighton District and County Councils Chief Planning Officers at West Sussex and Greater Brighton District and County Councils and South Downs National Park Authority | 3:   | <ul> <li>→ CBC joined the Coastal West Sussex and Greater Brighton Strategic Planning Board to merge the West Sussex Joint Planning Board into a single joint Board: West Sussex and Greater Brighton Strategic Planning Board.</li> <li>→ Joint Response to MHCLG consultation on Changes to the Current Planning System.</li> <li>→ Joint Response to MHCLG consultation on the White Paper: Planning for the Future.</li> <li>→ Agreement to undertake work and evidence gathering to support preparations for the West Sussex and Greater Brighton Local Strategic Statement (LSS3)</li> </ul> |   |
|                         | West Sussex and<br>Greater Brighton<br>Planning Officer Group | Chief and Senior Planning Officers at West Sussex and Greater Brighton District and County Councils and South Downs National Park Authority   | Local Strategic Statement 3: • Housing; • Economic Growth; • Landscape Character Assessment; • SEA/SA; • Infrastructure. | 6 January 2017 20 March 2017 8 May 2017 1 September 2017 20 November 2017 15 January 2018 30 April 2018 16 July 2018 6 August 2018 12 November 2018 14 January 2019 20 May 2019 2 September 2019 22 June 2020 23 September 2020  | <ul> <li>→ Defining the HMA and FEMA Report (2017) GL Hearn</li> <li>→ Joint DCLG Bid Submission</li> <li>→ Commissioning of strategic evidence</li> <li>→ Draft Statement of Common Ground (in preparation)</li> </ul> |

| Level of<br>Cooperation<br>Mechanism | Group  | Membership   | Key Issues Covered   | Dates of Meetings   | Outcomes  |
|--------------------------------------|--|--|--|---|---|
|                                      |  |  |  | 5 February 2021<br>20 May 2021<br>14 January 2022                                   |   |
|                                      | Adur/Crawley/<br>Horsham/Worthing<br>Planning Officer<br>Meeting | Local Plan Lead Planning Policy Officers at the four authorities                         | To discuss Duty to Cooperate as part of Local Plan Reviews and the timetable and progression of LSS3.                            | 9 November 2020   | <ul> <li>→ Shared understanding of Local Plan<br/>Reviews, approaches to DtC and<br/>timetables for progression.</li> <li>→ Agreement for urgency of progression<br/>with West Sussex &amp; Greater Brighton<br/>LSS3.</li> </ul>   |
|                                      | Crawley/Worthing<br>Planning Officer<br>Meeting                  | Local Plan Lead<br>Planning Policy<br>Officers at the two<br>authorities                 | To discuss the respective<br>Local Plan Reviews and<br>Duty to Cooperate.  | 18 March 2021   | <ul> <li>→ Shared understanding of Local Plan Reviews, approaches to DtC and timetables for progression.</li> <li>→ Agreement for urgency of progression with West Sussex &amp; Greater Brighton SoCG.</li> <li>→ CBC letter responding to Worthing Local Plan DtC Request.</li> <li>→ Signed Statement of Common Ground (13 May 2021)</li> </ul> |
|                                      | Crawley/Arun Planning<br>Officer Meeting                         | Local Plan Lead Planning Policy Officers at the two authorities                          | To discuss the respective Local Plan positions and Duty to Cooperate.  | 24 March 2021   | → Shared understanding of Local Plan Reviews, approaches to DtC and timetables for progression.  → Agreement for urgency of progression with West Sussex & Greater Brighton SoCG.  → Signed Statement of Common Ground (22 July 2021)   |
|                                      | West Sussex Planning<br>Policy Officers Group                    | Local Plan Lead Planning Policy Officers at West Sussex District and County Councils and | <ul> <li>Duty to Cooperate is a<br/>standard item on the<br/>agenda.</li> <li>Local Plan Timetables<br/>and progress.</li> </ul> | 7 June 2016<br>6 September 2016<br>13 December 2016<br>8 March 2017<br>14 June 2017 | →West Sussex Joint Statement of Common Ground: (April 2020): agreed approach to county wide planning issues   |

| Level of<br>Cooperation<br>Mechanism | Group  | Membership  | Key Issues Covered  | Dates of Meetings  | Outcomes   |
|--------------------------------------|--|---|---|--|--|
|                                      |  | South Downs National<br>Park Authority  | <ul> <li>Evidence Base Updates.</li> <li>Information Sharing.</li> </ul>  | 13 September 2017 13 December 2017 30 January 2018 11 April 2018 10 July 2018 9 October 2018 9 January 2019 3 April 2019 22 April 2020 21 October 2020 20 January 2021 21 April 2021 21 July 2021 20 October 2021 19 January 2022 20 April 2022 20 July 2022 19 October 2022 19 April 2023 | <ul> <li>→Shared understanding of Local Plan<br/>Reviews, approaches to DtC and<br/>timetables for progression.</li> <li>→County-wide Planning Issues:<br/>development monitoring; education;<br/>minerals and waste; flooding and<br/>water quality; parking standards;<br/>transport modelling; infrastructure<br/>contributions; biodiversity/nature<br/>conservation.</li> </ul> |
|                                      | West Sussex County<br>Monitoring and<br>Infrastructure Group | Lead Planning Monitoring and Infrastructure Officers at West Sussex District and County Councils                  | <ul> <li>Shared approach to<br/>monitoring of<br/>development delivery<br/>across the county.</li> <li>Discuss the<br/>Infrastructure Funding<br/>Statement.</li> </ul> | 28 March 2017<br>27 March 2019<br>26 November 2019<br>15 October 2020  | <ul> <li>→ Agreement for WSCC Monitoring         Officer to undertake development commencement and completion surveys and compile data on behalf of the borough council.     </li> <li>→ Consistent approach to monitoring development across the county.</li> </ul>   |
| Northern West<br>Sussex Authorities  | Northern West Sussex<br>Planning Officers                    | Planning Officers from<br>Crawley Borough<br>Council, Horsham<br>District Council, Mid<br>Sussex District Council | <ul> <li>Shared understanding<br/>of cross-boundary<br/>issues.</li> <li>Duty to Cooperate<br/>Position Statement:</li> </ul>   | 25 August 2016<br>5 July 2017<br>25 July 2017<br>26 July 2017<br>22 August 2017<br>13 December 2017  | <ul> <li>→ Horsham District Planning Framework (2015)</li> <li>→ Duty to Cooperate Position Statement (March 2016)</li> <li>→ Statement of Common Ground for Mid Sussex District Plan (2017)</li> </ul>  |

| Level of Cooperation Mechanism | Group | Membership                        | Key Issues Covered   | Dates of Meetings  | Outcomes   |
|--------------------------------|-------|-----------------------------------|--|--|--|
|                                |       | and West Sussex<br>County Council | Housing Numbers and Economic Growth.  Travellers.  SHMA Housing Supply Economic Growth Assessment Employment Provision Strategic Sites Transport Education Health Biodiversity Water and Waste Water Infrastructure Other cross-boundaries matters | 26 February 2018 12 July 2018 6 November 2018 14 November 2018 24 January 2019 21 October 2019 19 December 2019 26 January 2021 17 May 2021 17 February 2022 31 March 2022 16 May 2022 26 May 2022 7 July 2022 21 July 2022 21 July 2022 21 July 2022 25 January 2023 13 February 2023 9 March 2023 27 April 2023 29 June 2023 | <ul> <li>→ Duty to Cooperate Updated Position<br/>Statement (2017)</li> <li>→ Mid Sussex District Plan (2018)</li> <li>→ Statement of Common Ground<br/>(May/June 2020)</li> <li>→ Statement of Common Ground (July 2023)</li> <li>→ Housing Needs Statement of Common<br/>Ground (July 2023)</li> </ul> |
|                                |       |                                   | <ul> <li>→ Economic Growth         Assessment</li> <li>→ Draft Shared with         Reigate and Banstead.</li> <li>→ EGA Crawley-focused         update letter of         engagement shared.</li> </ul>   | 26 February 2018<br>24 January 2019<br>7 March 2019<br>9 May 2019<br>22 May 2019<br>24 September 2019<br>4 November 2019<br>3 June 2020<br>9 July 2020   | → Joint Northern West Sussex Economic Growth Assessment (Lichfields, 2020)  → Crawley Focused EGA Update (Lichfields, 2020)  → Crawley EGA Update (January 2023)   |

| Level of<br>Cooperation             | Group  | Membership   | Key Issues Covered  | Dates of Meetings  | Outcomes  |
|-------------------------------------|--|--|---|--|---|
| Mechanism                           |  |  | → Strategic Housing Market Assessment (Crawley and Horsham Updates)   | 30 August 2016<br>8 September 2016<br>14 October 2016<br>5 February 2019<br>1 March 2019<br>25 July 2019                           | → Joint Housing Market Mix Study (Chilmark, 2016)  → Joint Starter Homes Study (Chilmark, 2016)  → Joint Strategic Housing Market Assessment (Iceni, 2019) for Crawley & Horsham in the context of NWS HMA  |
|                                     | NatureSpace District<br>Licencing for Great<br>Crested Newts | Horsham District Council, Crawley Borough Council, Mid Sussex District Council, South Downs National Park Authority and West Sussex County Council | → District Licencing for Great Crested Newts  | 23 September 2021  | → CBC agreement of interest: 22 October 2021  → Submission by NatureSpace Partnership of application for District Licence on behalf of Horsham, Crawley, Mid Sussex, West Sussex County and South Downs National Park planning authorities (24 March 2023)      |
| Sussex North Water<br>Resource Zone | Defra Meetings   | DEFRA; DLUHC; Natural England; Environment Agency; Ofwat; Horsham District Council; Crawley Borough Council; Southern Water                        | <ul> <li>Water Neutrality</li> <li>Implications for developments</li> <li>Water Efficiency standards for new developments</li> <li>Water Resource Zone Map</li> </ul> | 7 April 2022<br>14 April 2022<br>6 May 2022<br>8 June 2022<br>27 June 2022<br>4 August 2022<br>18 August 2022<br>22 November 2022  | <ul> <li>→ Discussions at government levels and across departments raising the issues, sharing evidence and considering resources, opportunities and solutions.</li> <li>→ Consistent Map of Sussex North Water Resource Zone for all organisations.</li> </ul> |
|                                     | Water Neutrality<br>Executive Board                          | DEFRA; DLUHC; Natural England; Environment Agency; Ofwat; Chichester District Council; Horsham District Council; Crawley                           | <ul> <li>Water Neutrality</li> <li>Water Neutrality         Strategy</li> <li>Water Neutrality         Offsetting Scheme</li> </ul>                                   | 8 November 2021<br>12 November 2021<br>30 November 2021<br>6 December 2021<br>20 January 2022<br>18 February 2022<br>25 April 2022 | <ul> <li>→ Approved Water Neutrality Strategy<br/>(Part C) – agreed by Executive Board<br/>on 27 October 22</li> <li>→ Water Neutrality Strategy Endorsed<br/>by Natural England on 24 November<br/>2022</li> </ul>   |

| Level of Cooperation | Group  | Membership  | Key Issues Covered   | Dates of Meetings  | Outcomes   |
|----------------------|--|---|--|--|--|
| Mechanism            |  |   |  |  |  |
|                      |  | Borough Council; Mid<br>Sussex District<br>Council; South Downs<br>National Park<br>Authority; West<br>Sussex County<br>Council; Southern<br>Water  |  | 22 June 2022<br>22 July 2022<br>23 September 2022<br>27 October 2022<br>8 December 2022<br>20 February 2023<br>17 April 2023<br>19 June 2023   | <ul> <li>→ Appointment of Joint Water         Neutrality Project Officer post     </li> <li>→ Joint Response to Water Resources         South East Regional Plan consultation     </li> <li>→ Joint SoCG</li> </ul>  |
|                      | Water Neutrality Lead<br>Officer Group (WNLOG) | Chichester District Council; Horsham District Council; Crawley Borough Council; Mid Sussex District Council; South Downs National Park Authority; West Sussex County Council; Natural England | <ul> <li>Water Neutrality</li> <li>Water Neutrality</li> <li>Offsetting</li> <li>Implementation</li> <li>Governance</li> </ul>                                 | 1 October 2021 22 December 2021 28 January 2022 13 April 2022 11 May 2022 8 June 2022 13 July 2022 10 August 2022 14 September 2022 12 October 2022 9 November 2022 5 December 2022 11 January 2023 8 February 2023 1 March 2023 5 April 2023 3 May 2023 7 June 2023 5 July 2023 | → Water Neutrality Strategy Part B (April 2022)  → Water Neutrality Strategy Part C (November 2022)  → Governance Structure (agreed 5 April 2022)  → Appointment of Joint Water Neutrality Project Manager post (Job Description meeting: 5 April 2022; Interviews: July 2022 and December 2022): started January 2023  → CBC officer attendance giving evidence on behalf of the Sussex North WRZ local authorities at House of Lords Built Environment Committee: the impact of environmental regulations on development (14 March 2023) |
|                      | Water Neutrality Policy<br>Group               | Chichester District Council; Horsham District Council; Crawley Borough Council; Mid Sussex District Council; South  | <ul> <li>Habitats Regulations         Assessments</li> <li>Water Neutrality Study         and consultant's         appointment and         liaisons</li> </ul> | 30 November 2020<br>16 December 2020<br>17 December 2020<br>15 September 2021<br>22 November 2021<br>29 November 2021  | <ul> <li>→ Water Neutrality Strategy Parts A (July 2021)</li> <li>→ Water Neutrality Strategy Part B (April 2022)</li> <li>→ Water Neutrality Strategy Part C (November 2022)</li> </ul>   |

| Level of    | Group | Membership   | Key Issues Covered  | Dates of Meetings   | Outcomes  |
|-------------|-------|--|---|---|---|
| Cooperation |       |  |   |   |   |
| Mechanism   |       |  |   |   |   |
|             |       | Downs National Park Authority; West Sussex County Council  (Input into Water Neutrality Study from Natural England, Environment Agency, Southern Water, Arun and Waverley) | <ul> <li>Assessing measures and technical feasibility to achieve water neutrality.</li> <li>Circulation of Brief/draft Documents.</li> <li>Request of input from other authorities and organisations.</li> <li>Water Neutrality Policy</li> <li>Water Neutrality Joint PINs Advisory meeting</li> <li>Sustainability Appraisal</li> <li>Combined Housing Trajectories and development phasing</li> <li>Local Plan and Water Neutrality Studies Consultations</li> </ul> | 16 December 2021 12 January 2022 9 February 2022 9 March 2022 10 March 2022 30 March 2022 7 April 2022 21 April 2022 5 May 2022 19 May 2022 16 June 2022 30 June 2022 14 July 2022 17 August 2022 25 August 2022 1 September 2022 1 September 2022 1 September 2022 2 September 2022 1 October 2022 1 October 2022 1 November 2022 1 November 2022 1 November 2022 1 November 2022 1 January 2023 7 February 2023 2 February 2023 8 March 2023 4 April 2023 2 May 2023 | <ul> <li>→ Joint Local Authorities PINs Advisory Meeting: Water Neutrality (6 September 2022)</li> <li>→ Water Neutrality Workshops (March 2022)</li> <li>→ Sharing experience and situation with Greater Cambridge (attendance at Round Table 13 September 2022)</li> <li>→ Sharing experience and situation with LGA (attendance at Round Table 28 September 2022)</li> <li>→ Attendance at Southern Water, Water Neutrality Developer Webinars (4 November 2022; 23 February 2023)</li> <li>→ Joint Policy wording</li> <li>→ Joint Sustainability Appraisal approach</li> <li>→ CBC Representations to Chichester District Local Plan Regulation 19 Consultation (17 March 2023)</li> <li>→ Joint Topic Paper (May 2023)</li> </ul> |

| Level of Cooperation Mechanism | Group  | Membership  | Key Issues Covered  | Dates of Meetings   | Outcomes   |
|--------------------------------|--|---|---|---|--|
|                                | Water Neutrality Development Management Group    | As above.   | <ul> <li>Shared Development         Management issues</li> <li>FAQs</li> <li>Responses to         Developers and         Applicants</li> <li>Responses to suggested         offsetting solutions</li> </ul> | 6 June 2023<br>4 July 2023<br>Meet regularly<br>once a month.   | → Natural England Arun Valley SPA/SAC<br>Appropriate Assessment Workshop<br>(22 September 2022)  |
|                                | Water Neutrality Offsetting Implementation Group | As above.   | <ul> <li>Offsetting schemes and approaches</li> <li>Timing and delivery of implementation scheme</li> <li>Project management</li> </ul>   | 16 November 2022<br>14 December 2022<br>11 January 2023<br>1 March 2023<br>15 March 2023  | <ul> <li>→ Emerging Business Plan</li> <li>→ Pilot Offsetting Retro-Fitting Schemes</li> </ul>   |
| Sussex Wide                    | Sussex Environmental<br>Health Officers Groups   | East & West Sussex District, Boroughs and County Councils   | <ul> <li>Air Quality Steering<br/>Group</li> <li>Sussex Air Quality and<br/>Noise Seminar</li> </ul>  | 27 March 2018<br>2 May 2018   | <ul> <li>→ Air Quality and Emissions Guidance<br/>for Sussex (2013) Sussex Air</li> <li>→ Planning and Noise Advice Document:<br/>Sussex (2013) East and West Sussex<br/>Authorities</li> <li>→ West Sussex Energy Study</li> <li>→ Sussex Air Quality and Noise Seminar<br/>CBC Presentation</li> </ul> |
|                                | Biodiversity Record<br>Centre Steering Group     | East & West Sussex District, Boroughs and County Councils, Brighton & Hove City Council and South Downs National Park Authority | Biodiversity Data<br>Recording  | 27 June 2017<br>16 May 2018<br>12 September 2018<br>7 May 2019<br>22 October 2019<br>23 April 2021<br>17 August 2021<br>22 March 2022 | → SBRC datasets that meet Local Authority's needs.   |

| Level of    | Group                  | Membership             | Key Issues Covered                        | Dates of Meetings | Outcomes                             |
|-------------|------------------------|------------------------|---|-------------------|--------------------------------------|
| Cooperation |                        |                        |   |                   |                                      |
| Mechanism   |                        |                        |   |                   |                                      |
|             |                        |                        |   | 21 June 2022      |                                      |
|             |                        |                        |   | 21 July 2022      |                                      |
|             |                        |                        |   | 6 December 2022   |                                      |
|             |                        |                        |   | 7 March 2023      |                                      |
|             |                        |                        |   | 20 June 2023      |                                      |
|             | Sussex Nature          | East & West Sussex     | <ul> <li>Local Nature Recovery</li> </ul> | 27 September 2021 | → Emerging approach to complementary |
|             | Partnership Nature     | District, Boroughs and | Strategies                                | 21 April 2022     | pan-Sussex Local Nature Recovery     |
|             | Recovery Network       | County Councils,       |   | 28 November 2022  | Strategies                           |
|             | Working Group          | Brighton & Hove City   |   | 20 February 2023  |                                      |
|             |                        | Council and South      |   | 8 March 2023      |                                      |
|             |                        | Downs National Park    |   | 17 April 2023     |                                      |
|             |                        | Authority              |   | 15 May 2023       |                                      |
|             | Sussex Nature          | East & West Sussex     | <ul> <li>Biodiversity Net Gain</li> </ul> | 21 July 2021      | → Joint Responses to government      |
|             | Partnership Local      | District, Boroughs and | <ul> <li>Local Nature Recovery</li> </ul> | 17 September 2021 | consultations                        |
|             | Authorities Network    | County Councils,       | Strategies                                | 22 October 2021   |                                      |
|             |                        | Brighton & Hove City   | Environment Act                           | 19 November 2021  |                                      |
|             |                        | Council and South      | Government                                | 17 December 2021  |                                      |
|             |                        | Downs National Park    | Consultations                             | 20 January 2022   |                                      |
|             |                        | Authority              | Tree Strategies                           | 24 February 2022  |                                      |
|             |                        |                        |   | 17 March 2022     |                                      |
|             |                        |                        |   | 19 May 2022       |                                      |
|             |                        |                        |   | 18 August 2022    |                                      |
|             |                        |                        |   | 15 September 2022 |                                      |
|             |                        |                        |   | 20 October 2022   |                                      |
|             |                        |                        |   | 17 November 2022  |                                      |
|             |                        |                        |   | 1 December 2022   |                                      |
|             |                        |                        |   | 15 December 2022  |                                      |
|             |                        |                        |   | 19 January 2023   |                                      |
|             |                        |                        |   | 23 February 2023  |                                      |
|             |                        |                        |   | 16 March 2023     |                                      |
|             | Sussex Local Nature    | East & West Sussex     | <ul> <li>Formal engagement of</li> </ul>  | 7 June 2023       | → Supporting the preparation of the  |
|             | Recovery Strategy      | District, Boroughs and | the District and                          | 5 July 2023       | Local Nature Recovery Strategies for |
|             | Supporting Authorities | County Councils,       | Borough Councils in the                   |                   | East and West Sussex                 |

| Level of<br>Cooperation<br>Mechanism | Group                          | Membership   | Key Issues Covered   | Dates of Meetings  | Outcomes   |
|--------------------------------------|--------------------------------|--|--|--|--|
| Kent, Surrey and                     | AONB Joint Advisory            | Brighton & Hove City Council and South Downs National Park Authority Ashford Borough   | Local Nature Recovery Strategies for East and West Sussex  • High Weald AONB | 25 November 2020   | → High Weald Management Plan 2019 –                                |
| Sussex Wide                          | Committee                      | Council; Crawley Borough Council; East Sussex County Council; Hastings Borough Council; Horsham District Council; Kent County Council; Mid Sussex District Council; Rother District Council; Sevenoaks District Council; Surrey County Council; Tandridge District Council; Tonbridge and Malling Borough Council; Tunbridge Wells Borough Council; Wealden District Council; West Sussex District Council | issues   | 31 March 2021<br>9 February 2022<br>22 March 2023  | 2024  → High Weald Design Guide (2020)                             |
|                                      | AONB Officer Steering<br>Group | As above   | High Weald AONB issues.  | 10 February 2021<br>29 September 2022<br>2 February 2023<br>15 February 2023<br>28 February 2023 | → High Weald AONB Management Plan → High Weald Design Guide (2020) |

| Level of<br>Cooperation<br>Mechanism | Group                                     | Membership   | Key Issues Covered  | Dates of Meetings  | Outcomes   |
|--------------------------------------|---|--|---|--|--|
|                                      | Ashdown Forest Local<br>Authorities Group | Natural England; Brighton and Hove City Council, Crawley Borough Council; Eastbourne Borough Council; East Sussex County Council; Hastings Borough Council; Horsham District Council; Lewes District Council; Mid Sussex District Council; Rother District Council; Sevenoaks District Council; South Down National Park Authority; Tandridge District Council; Tonbridge and Malling Borough Council; Tunbridge Wells Borough Council; Wealden District Council; West Sussex County Council | <ul> <li>Ashdown Forest SAC and SPA</li> <li>Habitats Regulations Assessment</li> <li>Cumulative Impacts</li> <li>Transport Modelling</li> <li>Air Quality</li> <li>Monitoring</li> </ul> | 7 February 2018 23 February 2018 (Chief Executives) 12 April 2018 4 June 2018 29 November 2019 20 February 2020 2 July 2020 6 October 2021 3 December 2021 22 February 2022 15 February 2023 | <ul> <li>→ Ashdown Forest Statement of Common Ground</li> <li>→ Agreed joint Air Quality Monitoring (CBC confirmation 2 March 2022)</li> <li>→ Agreed joint Transport Modelling</li> <li>→ Agreed joint Air Quality Modelling</li> </ul> |

| Level of<br>Cooperation<br>Mechanism | Group   | Membership  | Key Issues Covered  | Dates of Meetings  | Outcomes   |
|--------------------------------------|---|---|---|--|--|
| Adjoining<br>Authorities (1-1)       | Horsham/Crawley   | Portfolio Holder<br>Member and Planning<br>Officer Leads from<br>Crawley Borough<br>Council and Horsham<br>District Council | <ul> <li>Local Plan Reviews</li> <li>Strategic and Cross-Boundary issues</li> <li>Strategic Development Proposals to the west of Crawley (promoted by Homes England)</li> </ul>                           | 23 March 2020<br>8 September 2021<br>1 August 2022<br>3 October 2022   | <ul> <li>→ Horsham District Planning Framework reference to meeting HMA unmet needs.</li> <li>→ Statement of Common Ground</li> <li>→ Leaders and Chief Executive Briefing held (1 August 2022)</li> <li>→ Members Briefing held (3 October 2022)</li> </ul> |
|                                      | Service Strateg Meeting from Borough Council Horsham Distri Council  Planning Office from Crawley Borough Council | Planning Heads of Service Strategic Meeting from Crawley Borough Council and Horsham District Council                       | <ul> <li>Local Plan Reviews</li> <li>Strategic and Cross-Boundary issues</li> <li>Water neutrality</li> <li>Strategic Development Proposals to the west of Crawley (promoted by Homes England)</li> </ul> | 4 August 2021 2 September 2021 14 October 2021 15 November 2021 22 November 2021 19 January 2022 28 February 2022 29 April 2022 23 May 2022 4 July 2022 2 September 2022 4 October 2022 21 November 2022 20 January 2023 22 March 2023 18 April 2023 5 June 2023 |  |
|                                      |   | Borough Council and<br>Horsham District   | <ul> <li>Local Plan Reviews and emerging Policies</li> <li>Strategic objectively assessed needs.</li> <li>Strategic Site(s)</li> <li>Transport Modelling</li> <li>HRA/Water Resources</li> </ul>          | 13 June 2016<br>20 March 2019<br>27 September 2019<br>18 March 2020<br>5 May 2020<br>20 May 2020<br>28 May 2020<br>2 September 2020  | <ul> <li>→ Crawley submission Local Plan (2021)</li> <li>→ Statement of Common Ground</li> <li>→ Comparison Assessment of Transport Modelling Studies</li> <li>→ Joint Commission of Water Neutrality Study</li> </ul>                                       |

| Level of    | Group | Membership | Key Issues Covered | Dates of Meetings | Outcomes |
|-------------|-------|------------|--------------------|-------------------|----------|
| Cooperation |       | ·          | 1                  |                   |          |
| Mechanism   |       |            |                    |                   |          |
|             |       |            |                    | 24 September 2020 |          |
|             |       |            |                    | 15 October 2020   |          |
|             |       |            |                    | 12 November 2020  |          |
|             |       |            |                    | 26 November 2020  |          |
|             |       |            |                    | 1 December 2020   |          |
|             |       |            |                    | 17 December 2020  |          |
|             |       |            |                    | 7 January 2021    |          |
|             |       |            |                    | 25 January 2021   |          |
|             |       |            |                    | 28 January 2021   |          |
|             |       |            |                    | 18 February 2021  |          |
|             |       |            |                    | 18 March 2021     |          |
|             |       |            |                    | 8 April 2021      |          |
|             |       |            |                    | 12 April 2021     |          |
|             |       |            |                    | 22 April 2021     |          |
|             |       |            |                    | 13 May 2021       |          |
|             |       |            |                    | 20 May 2021       |          |
|             |       |            |                    | 24 May 2021       |          |
|             |       |            |                    | 3 June 2021       |          |
|             |       |            |                    | 5 August 2021     |          |
|             |       |            |                    | 26 August 2021    |          |
|             |       |            |                    | 16 September 2021 |          |
|             |       |            |                    | 7 October 2021    |          |
|             |       |            |                    | 4 November 2021   |          |
|             |       |            |                    | 2 December 2021   |          |
|             |       |            |                    | 13 January 2022   |          |
|             |       |            |                    | 10 February 2022  |          |
|             |       |            |                    | 31 March 2022     |          |
|             |       |            |                    | 28 April 2022     |          |
|             |       |            |                    | 18 May 2022       |          |
|             |       |            |                    | 7 July 2022       |          |
|             |       |            |                    | 1 September 2022  |          |
|             |       |            |                    | 29 September 2022 |          |
|             |       |            |                    | 20 October 2022   |          |

| Level of                 | Group                           | Membership   | Key Issues Covered   | Dates of Meetings  | Outcomes   |
|--------------------------|---------------------------------|--|--|--|--|
| Cooperation<br>Mechanism |                                 |  |  |  |  |
|                          |                                 |  |  | 14 November 2022<br>2 February 2023<br>16 March 2023<br>6 April 2023<br>27 April 2023<br>18 May 2023<br>26 May 2023<br>8 June 2023<br>13 June 2023<br>29 June 2023 |  |
|                          | Crawley/Horsham/<br>West Sussex | Key officers from Crawley Borough Council, Horsham District Council and West Sussex County Council at a variety of different meetings for differing levels of discussion from strategic to technical detail. | West of Ifield/West of Crawley. On-going discussions in relation to Strategic Site proposals, including:  Needs and policy requirements; Landscape Character and Urban Design expertise; Infrastructure capacity; Shared coordination of Transport Modelling and Open Space evidence; approach to Crawley Western Link Road; blended housing mix and affordable housing; unmet education needs (including with DfE); Gypsy and Traveller | Numerous meetings held between 2016 and 2023 between the authorities (with and without Homes England).   | <ul> <li>→Understanding of potential strategic site and necessary infrastructure and planning policy considerations should it progress through the Horsham District Local Plan process or be submitted as a planning application.</li> <li>→Horsham District Plan Review: Reg. 18 including West of Crawley potential strategic site for up to 10,000 new homes over the next 30 years as an option for consultation.</li> <li>→Crawley submission Local Plan (2021)</li> <li>→Homes England early pre-application engagement commenced on the promotion of West of Crawley potential strategic site for up to 10,000 new homes over the next 30 years in the form of three new neighbourhoods for Crawley, and including neighbourhood centres, infrastructure provision including western link road, schools and health</li> </ul> |

| Level of<br>Cooperation<br>Mechanism | Group              | Membership  | Key Issues Covered  | Dates of Meetings  | Outcomes   |
|--------------------------------------|--------------------|---|---|--|--|
|                                      |                    |   | <ul> <li>Employment Provision</li> <li>Energy and<br/>sustainability</li> <li>Sports Facilities</li> <li>Bus Strategy</li> <li>Heath Facilities<br/>(including with<br/>NHS/CCG)</li> <li>Golf Course Needs</li> <li>shared findings related<br/>to Habitats Regulations<br/>Assessment and shared<br/>commissioning of<br/>additional work in<br/>relation to water<br/>abstraction and water<br/>neutrality.</li> </ul> |  | →Signed Joint Planning Performance Agreement →Responses to Scoping Opinion →Facilities Planning Model with Sport England |
|                                      | Mid Sussex/Crawley | Portfolio Holder Member and Planning Officer Leads from Crawley Borough & Mid Sussex District Councils                  | <ul> <li>Housing Development<br/>potential adjacent to<br/>Crawley</li> <li>Neighbourhood Plans</li> </ul>  | 11 December 2017   | → Crawley formally joined West Sussex<br>and Greater Brighton Strategic<br>Planning Board                                |
|                                      |                    | Planning Heads of<br>Service Strategic<br>Meeting from Crawley<br>Borough Council and<br>Mid Sussex District<br>Council | <ul> <li>Local Plan Reviews</li> <li>Strategic and Cross-Boundary issues</li> <li>Strategic Development Proposals to the east of Crawley</li> </ul>   | 3 July 2023  | → Mid Sussex Statement of Common<br>Ground (July 2023)   |
|                                      |                    | Planning Officer Leads<br>from Crawley<br>Borough & Mid   | <ul> <li>Mid Sussex District         Plan.     </li> <li>Crawley Borough Local         Plan     </li> </ul>   | 22 June 2016<br>29 July 2016<br>8 November 2016<br>1 December 2016 | → NWS Position Statement Update.   |

| Level of Cooperation | Group                          | Membership   | Key Issues Covered  | Dates of Meetings  | Outcomes   |
|----------------------|--------------------------------|--|---|--|--|
| Mechanism            |                                |  |   |  |  |
|                      |                                | Sussex District<br>Councils  | Housing Development<br>potential adjacent to<br>Crawley/Strategic Sites   | 12 January 2017<br>6 March 2017<br>30 March 2017<br>6 April 2017<br>29 September 2021<br>21 December 2021<br>18 August 2022<br>22 August 2022<br>16 February 2023<br>24 May 2023 |  |
|                      | Reigate & Banstead/<br>Crawley | Planning Officer Leads<br>from Crawley<br>Borough Council and<br>Reigate & Banstead<br>Borough Council | <ul> <li>Reigate &amp; Banstead         Development         Management Plan.</li> <li>Strategic Employment         Site.</li> <li>Retail.</li> <li>Economic Growth         Assessments and         evidence studies.</li> <li>Gypsy, Travellers and         Travelling Showpeople         Needs.</li> <li>Transport.</li> </ul> | 22 April 2016<br>10 February 2017<br>27 November 2017<br>26 February 2018<br>8 November 2018<br>6 October 2020<br>19 October 2020<br>7 January 2021                              | → RBBC adopted Development Management Plan and allocation of Horley Strategic Employment Site.  → Statement of Common Ground (February 2021) |
|                      | Crawley/Tandridge              | Planning Officer Leads<br>from Crawley<br>Borough Council and<br>Tandridge District<br>Council         | <ul> <li>Local Plan Updates, timetables and strategies.</li> <li>Housing need and constraints:         <ul> <li>Green Belt;</li> <li>Moise and Flooding;</li> <li>Transport modelling</li> </ul> </li> <li>London pressures.</li> </ul>   | 6 February 2018<br>14 June 2018<br>30 March 2021<br>11 October 2021  | → Statement of Common Ground (December 2018)   |

| Level of<br>Cooperation<br>Mechanism                    | Group                         | Membership   | Key Issues Covered   | Dates of Meetings   | Outcomes   |
|---|-------------------------------|--|--|---|--|
|   | Crawley/Mole Valley           | Planning Officer Leads<br>from Crawley<br>Borough Council and<br>Mole Valley District<br>Council | <ul> <li>Gypsy &amp; Traveller Needs.</li> <li>Local Plan Updates, timetables and strategies.</li> <li>Housing and employment needs and constraints:         <ul> <li>Green Belt;</li> <li>Noise and Flooding;</li> <li>Transport modelling</li> </ul> </li> <li>Gypsy and Traveller Needs.</li> </ul> | 16 April 2020<br>17 November 2020   | → Statement of Common Ground (January 2021)  → CBC Representations to Mole Valley Local Plan Regulation 19 Consultation (5 November 2021)                |
| Infrastructure<br>Providers/<br>Stakeholder<br>Agencies | Environment Agency<br>(EA)    |  | <ul> <li>SFRA.</li> <li>Water Cycle Study.</li> <li>Flood Risk Management and Reduction at Gatwick Airport.</li> </ul>   |   | → Strategic Flood Risk Assessment Update (2020)  → Gatwick Sub-Region Water Cycle Study (2020)  → Flood Risk Management and Reduction at Gatwick Airport |
|   | West Sussex County<br>Council | Crawley Borough Council and NHS/CCG Crawley Borough Council and West Sussex County Council       | <ul> <li>Health provision within the borough</li> <li>To consider infrastructure requirements including education, care, public health</li> <li>To secure greater coverage of full fibre broadband infrastructure</li> </ul>   | 26 January 2022  12 December 2016 30 August 2018 22 May 2019 29 May 2019 (Crawley Health & Wellbeing Board) 10 June 2019 (WSCC Public Health) 12 September 2019 30 September 2019 | → Crawley Health Care review  → Statement of Common Ground (April 2020)  → Crawley draft Infrastructure Plan (May 2023)                                  |

| Level of                 | Group  | Membership   | Key Issues Covered  | Dates of Meetings   | Outcomes   |
|--------------------------|--|--|---|---|--|
| Cooperation<br>Mechanism |  |  |   |   |  |
|                          |  |  | <ul> <li>To consider Minerals and Waste</li> <li>Gypsy, Traveller and Travelling Showpeople Accommodation Needs</li> <li>WSCC Property</li> <li>Water neutrality</li> </ul>   | 4 March 2020 12 May 2021 14 July 2021 (Public Health) 20 July 2021 (Education) 28 September 2021 11 January 2022 8 March 2022 1 November 2022 (Education) 11 January 2023 20 June 2023 4 July 2023 (Education)  |  |
|                          | West Sussex County<br>Council (and Highways<br>England/National<br>Highways) | Crawley Borough<br>Council and West<br>Sussex County Council | <ul> <li>To jointly commission and approve the Crawley Local Plan Transport Study Update</li> <li>To agree approach to strategic transport needs including approach to Crawley Wester Link Road (including key stakeholders Gatwick Airport Limited, Horsham District Council, Environment Agency and Homes England)</li> </ul> | 12 December 2016 12 December 2019 23 March 2020 15 April 2020 15 May 2020 1 June 2020 16 July 2020 4 August 2020 30 September 2020 28 October 2020 1 December 2020 7 January 2021 18 January 2021 14 April 2021 27 April 2021 18 May 2021 26 May 2021 3 June 2021 | <ul> <li>→ Shared Tender Brief with Highways<br/>England &amp; Secured Feedback (2<br/>January, 17 January, 21 January and 4<br/>February 2020)</li> <li>→ Crawley draft Infrastructure Plan (May 2023, and earlier consultation versions)</li> <li>→ Published final Crawley Transport<br/>Modelling Report (18 May 2021 and updated June 2022)</li> <li>→ Crawley and in combination traffic Data input into HRA</li> <li>→ Crawley Western Link Road Study</li> </ul> |

| Level of    | Group                 | Membership            | Key Issues Covered   | Dates of Meetings | Outcomes                            |
|-------------|-----------------------|-----------------------|----------------------|-------------------|-------------------------------------|
| Cooperation |                       |                       |                      |                   |                                     |
| Mechanism   |                       |                       |                      |                   |                                     |
|             |                       |                       |                      | 17 June 2021      |                                     |
|             |                       |                       |                      | 5 July 2021       |                                     |
|             |                       |                       |                      | 9 July 2021       |                                     |
|             |                       |                       |                      | 13 July 2021      |                                     |
|             |                       |                       |                      | 28 July 2021      |                                     |
|             |                       |                       |                      | 3 August 2021     |                                     |
|             |                       |                       |                      | 6 August 2021     |                                     |
|             |                       |                       |                      | 19 August 2021    |                                     |
|             |                       |                       |                      | 25 August 2021    |                                     |
|             |                       |                       |                      | 2 September 2021  |                                     |
|             |                       |                       |                      | 3 September 2021  |                                     |
|             |                       |                       |                      | 6 September 2021  |                                     |
|             |                       |                       |                      | 14 September 2021 |                                     |
|             |                       |                       |                      | 16 September 2021 |                                     |
|             |                       |                       |                      | 16 September 2021 |                                     |
|             |                       |                       |                      | 17 September 2021 |                                     |
|             |                       |                       |                      | 20 September 2021 |                                     |
|             |                       |                       |                      | 22 September 2021 |                                     |
|             |                       |                       |                      | 23 September 2021 |                                     |
|             |                       |                       |                      | 30 September 2021 |                                     |
|             |                       |                       |                      | 6 October 2021    |                                     |
|             |                       |                       |                      | 6 January 2022    |                                     |
|             |                       |                       |                      | 25 January 2022   |                                     |
|             |                       |                       |                      | 26 January 2022   |                                     |
|             |                       |                       |                      | 21 July 2022      |                                     |
|             |                       |                       |                      | 19 August 2022    |                                     |
|             |                       |                       |                      | 18 July 2023      |                                     |
|             | Arun Valley Potential | Network Rail,         | To consider the      | 23 April 2018     | →Draft Network Rail Timetable Study |
|             | New Rail Stations     | Department for        | opportunities and    | 25 May 2018       | →WSP Timetable Study: Arun Valley   |
|             |                       | Transport, GTR, Coast | impacts of potential | 5 June 2018       | Independent Review Final Summary    |
|             |                       | to Capital LEP, West  | new rail stations    | 19 June 2018      | Report (received 11 December 2020)  |
|             |                       | Sussex County         | between Crawley and  | 16 July 2018      | (                                   |
|             |                       | Council, Horsham      | Horsham; including   | 31 July 2018      |                                     |

| Level of Cooperation Mechanism | Group  | Membership   | Key Issues Covered  | Dates of Meetings   | Outcomes   |
|--------------------------------|--|--|---|---|--|
|                                |  | District Council and<br>Crawley Borough<br>Council   | Kilnwood Vale and North Horsham proposals.  Timetable modelling study   | 9 August 2018<br>10 May 2019<br>14 October 2019<br>4 February 2020<br>7 September 2020<br>14 October 2020<br>19 November 2020 |  |
|                                | Thames Water   |  | Wastewater Treatment     Works and sewage     capacity and     implications of     upgrades and     improvements to     technology alongside     the changing     development levels in     the Local Plan. | 25 August 2016<br>6 November 2018<br>28 April 2022  | → Infrastructure Plan – position statement   |
|                                | Gatwick Water Cycle<br>Study                             | Crawley, Horsham, Mid Sussex, Reigate and Banstead, Environment Agency, East Sutton and Surrey Water, Thames Water, Southern Water, South East Water | <ul> <li>River Catchment<br/>Management.</li> <li>River Flooding.</li> <li>Water Supply Capacity.</li> <li>Surface Water<br/>Drainage.</li> <li>Wastewater.</li> </ul>                                      | 13 November 2019<br>29 November 2019<br>30 March 2020   | → Gatwick Water Cycle Study (2020) → Gatwick Water Cycle Study Crawley Addendum (2020) |
|                                | Habitat Regulation<br>Assessment with<br>Natural England | Planning Policy Officers from Crawley Borough Council and Natural England, and consultants commissioned to   | <ul> <li>Hardham Water Abstraction</li> <li>Cumulative Impacts</li> <li>Water Neutrality</li> <li>Water Quality</li> </ul>  | 23 November 2020<br>9 June 2021   | → Joint Water Neutrality Study (2021) → HRA (2021)                                     |

| Level of        | Group                  | Membership             | Key Issues Covered                         | Dates of Meetings                | Outcomes |
|-----------------|------------------------|------------------------|--|----------------------------------|----------|
| Cooperation     |                        |                        |  |                                  |          |
| Mechanism       |                        |                        |  |                                  |          |
|                 |                        | prepare the Crawley    |  |                                  |          |
|                 |                        | HRA                    |  |                                  |          |
| Gatwick         | Gatwick Greenspace     | Sussex Wildlife Trust, | Partnership of local                       | 15 January 2018                  |          |
| Greenspace      | Partnership            | Crawley, Horsham,      | authorities and                            | 8 March 2018                     |          |
| Partnership     |                        | Reigate and Banstead,  | interested groups for                      | 12 October 2018                  |          |
|                 |                        | Mole Valley, West      | environmental                              | 2 April 2019                     |          |
|                 |                        | Sussex County, Surrey  | improvements in the                        | 21 October 2019                  |          |
|                 |                        | County, Horley Town    | Gatwick area.                              | 19 October 2020                  |          |
|                 |                        | Council Charitable     | <ul> <li>Led by Sussex Wildlife</li> </ul> | 26 April 2021                    |          |
|                 |                        | Trust                  | Trust.                                     | 18 October 2021                  |          |
|                 |                        |                        |  | 25 April 2022                    |          |
|                 |                        |                        |  | 17 October 2022                  |          |
|                 |                        |                        |  | 23 January 2023                  |          |
|                 |                        |                        |  | 10 July 2023                     |          |
| Gatwick Airport | Gatwick Airport        | Local authorities,     | <ul> <li>Statutory consultative</li> </ul> | 27 April 2017                    |          |
|                 | Consultative Committee | parish and town        | body for Gatwick                           | 13 July 2017                     |          |
|                 | (GATCOM)               | councils, business,    | Airport (Civil Aviation                    | 9 November 2017                  |          |
|                 |                        | tourism, community,    | Act 1982), 28                              | 25 January 2018                  |          |
|                 |                        | environmental,         | representatives from                       | 26 April 2018                    |          |
|                 |                        | Gatwick Airport Ltd    | wide range of interests.                   | 19 July 2018                     |          |
|                 |                        | (GAL), Department for  |  | 18 October 2018                  |          |
|                 |                        | Transport.             |  | 24 January 2019                  |          |
|                 |                        |                        |  | 25 April 2019                    |          |
|                 |                        |                        |  | 18 July 2019                     |          |
|                 |                        |                        |  | 17 October 2019                  |          |
|                 |                        |                        |  | 23 January 2020                  |          |
|                 |                        |                        |  | 16 July 2020<br>15 October 2020  |          |
|                 |                        |                        |  |                                  |          |
|                 |                        |                        |  | 21 January 2021<br>22 April 2021 |          |
|                 |                        |                        |  | 15 July 2021                     |          |
|                 |                        |                        |  | 24 August 2021                   |          |
|                 |                        |                        |  | 14 October 2021                  |          |
|                 |                        |                        |  | 14 October 2021                  |          |

| Level of                 | Group                                      | Membership  | Key Issues Covered   | Dates of Meetings  | Outcomes   |
|--------------------------|--|---|--|--|--|
| Cooperation<br>Mechanism |  |   |  |  |  |
|                          | Gatwick Joint Local<br>Authorities Meeting | Crawley Borough<br>Council, East Sussex<br>County Council,  | Member group.  | 26 November 2021<br>20 January 2022<br>28 April 2022<br>21 July 2022<br>20 October 2022<br>26 January 2023<br>27 April 2023<br>30 October 2017<br>12 June 2018<br>(electronic update)                    | → Gatwick Memorandum of Understanding.   |
|                          |  | Horsham District Council, Mid Sussex District Council, Mole Valley District Council, Reigate and Banstead Borough Council, Surrey County Council, Tandridge District Council, West Sussex County Council.                             |  | 26 September 2018 7 August 2019 7 January 2020 12 August 2020 2 November 2021 (electronic update) November 2022 (electronic update)  | <ul> <li>→ Monitoring S106 Agreement Actions and Implementation.</li> <li>→ Discussion and liaison on matters relating to Gatwick Airport.</li> <li>→ Greater knowledge across county boundaries.</li> </ul>   |
|                          | Gatwick Officers Group                     | Crawley Borough Council, East Sussex County Council, Horsham District Council, Kent County Council, Mid Sussex District Council, Mole Valley District Council, Reigate and Banstead Borough Council, Surrey County Council, Tandridge | Officer group<br>supporting GJLA, also<br>monitoring S106<br>actions and<br>implementation and<br>discussing airport<br>development. | 8 June 2016 6 December 2016 24 April 2017 (electronic update) 19 May 2017 (electronic update) 5 September 2017 (Biodiversity Tour) 7 September 2017 (Airport Tour) 29 September 2017 (electronic update) | <ul> <li>Gatwick Memorandum of Understanding.</li> <li>Monitoring S106 Agreement Actions and Implementation.</li> <li>Discussion and liaison on matters relating to Gatwick Airport.</li> <li>Greater knowledge across county boundaries.</li> <li>Collaboration together and with GAL on the proposed DCO.</li> </ul> |

| Level of    | Group | Membership             | Key Issues Covered | Dates of Meetings | Outcomes |
|-------------|-------|------------------------|--------------------|-------------------|----------|
| Cooperation |       |                        | .,                 |                   |          |
| Mechanism   |       |                        |                    |                   |          |
|             |       | District Council, West |                    | 21 May 2018       |          |
|             |       | Sussex County          |                    | 11 September 2018 |          |
|             |       | Council.               |                    | 13 November 2018  |          |
|             |       |                        |                    | 27 March 2019     |          |
|             |       |                        |                    | 5 June 2019       |          |
|             |       |                        |                    | 10 July 2019      |          |
|             |       |                        |                    | 16 September 2019 |          |
|             |       |                        |                    | 26 February 2020  |          |
|             |       |                        |                    | 20 April 2020     |          |
|             |       |                        |                    | 20 July 2020      |          |
|             |       |                        |                    | 29 July 2020      |          |
|             |       |                        |                    | 21 January 2021   |          |
|             |       |                        |                    | 20 April 2021     |          |
|             |       |                        |                    | 18 May 2021       |          |
|             |       |                        |                    | 22 June 2021      |          |
|             |       |                        |                    | 17 August 2021    |          |
|             |       |                        |                    | 28 September 2021 |          |
|             |       |                        |                    | 15 October 2021   |          |
|             |       |                        |                    | 26 October 2021   |          |
|             |       |                        |                    | 9 November 2021   |          |
|             |       |                        |                    | 18 November 2021  |          |
|             |       |                        |                    | 8 March 2022      |          |
|             |       |                        |                    | 27 April 2022     |          |
|             |       |                        |                    | 24 May 2022       |          |
|             |       |                        |                    | 21 June 2022      |          |
|             |       |                        |                    | 26 July 2022      |          |
|             |       |                        |                    | 23 August 2022    |          |
|             |       |                        |                    | 20 September 2022 |          |
|             |       |                        |                    | 22 November 2022  |          |
|             |       |                        |                    | 17 January 2023   |          |
|             |       |                        |                    | 14 February 2023  |          |
|             |       |                        |                    | 14 March 2023     |          |
|             |       |                        |                    | 18 April 2023     |          |

| Level of    | Group                  | Membership           | Key Issues Covered                 | Dates of Meetings   | Outcomes                            |
|-------------|------------------------|----------------------|------------------------------------|---------------------|-------------------------------------|
| Cooperation |                        |                      |                                    |                     |                                     |
| Mechanism   |                        |                      |                                    |                     |                                     |
|             |                        |                      |                                    | 16 May 2023         |                                     |
|             |                        |                      |                                    | 13 June 2023        |                                     |
|             |                        |                      |                                    | 11 July 2023        |                                     |
|             |                        | Crawley Borough      | <ul> <li>S106 Agreement</li> </ul> | 8 February 2016     | → Monitoring S106 Agreement Actions |
|             |                        | Council, West Sussex | Meetings                           | 12 December 2016    | and Implementation.                 |
|             |                        | County Council and   | <ul> <li>Gatwick AMR</li> </ul>    | 15 June 2017        |                                     |
|             |                        | Gatwick Airport      |                                    | 19 September 2017   |                                     |
|             |                        | Limited              |                                    | 24 May 2018         |                                     |
|             |                        |                      |                                    | 25 September 2018   |                                     |
|             |                        |                      |                                    | 15 February 2019    |                                     |
|             |                        |                      |                                    | 9 April 2019        |                                     |
|             |                        |                      |                                    | 18 April 2019 (with |                                     |
|             |                        |                      |                                    | independent         |                                     |
|             |                        |                      |                                    | Energy consultants) |                                     |
|             |                        |                      |                                    | 23 May 2019         |                                     |
|             |                        |                      |                                    | 26 June 2019 (with  |                                     |
|             |                        |                      |                                    | independent         |                                     |
|             |                        |                      |                                    | Energy consultants) |                                     |
|             |                        |                      |                                    | 16 September 2019   |                                     |
|             |                        |                      |                                    | 27 February 2020    |                                     |
|             |                        |                      |                                    | 14 April 2021       |                                     |
|             |                        |                      |                                    | 6 July 2021         |                                     |
|             |                        |                      |                                    | 26 August 2021      |                                     |
|             |                        |                      |                                    | 18 January 2022     |                                     |
|             |                        |                      |                                    | 20 January 2022     |                                     |
|             |                        |                      |                                    | 28 September 2022   |                                     |
|             |                        |                      |                                    | 12 October 2022     |                                     |
|             |                        |                      |                                    | 24 November 2022    |                                     |
|             |                        |                      |                                    | 7 March 2023        |                                     |
|             | Sussex Environmental   | East & West Sussex   | <ul> <li>Air Quality</li> </ul>    | 15 November 2016    | → Gatwick Airport S106 Agreement    |
|             | Health Officers Groups | and Surrey District, |                                    | 12 December 2017    | Monitoring                          |
|             |                        | Boroughs and County  |                                    | 13 December 2018    |                                     |
|             |                        |                      |                                    | 6 December 2019     |                                     |

| Level of    | Group                  | Membership            | Key Issues Covered        | Dates of Meetings | Outcomes                             |
|-------------|------------------------|-----------------------|---------------------------|-------------------|--------------------------------------|
| Cooperation |                        |                       | ,                         |                   |                                      |
| Mechanism   |                        |                       |                           |                   |                                      |
|             |                        | Councils and Gatwick  |                           | 17 December 2020  |                                      |
|             |                        | Airport Limited       |                           | 17 December 2021  |                                      |
|             |                        | ·                     |                           | 20 December 2022  |                                      |
|             | Noise and Track        | Gatwick Airport       | Group monitoring          | 8 August 2019     |                                      |
|             | Monitoring Advisory    | Limited, Dept. for    | airport-related noise     | 7 November 2019   |                                      |
|             | Group                  | Transport, CAA, NATS, | and flight path tracking. | 6 February 2020   |                                      |
|             |                        | Airlines, Nominated   |                           | 6 August 2020     |                                      |
|             |                        | representatives from  |                           | 5 November 2020   |                                      |
|             |                        | GATCOM incl. local    |                           | 4 February 2021   |                                      |
|             |                        | authorities.          |                           | 29 November 2022  |                                      |
|             |                        |                       |                           | 2 February 2023   |                                      |
|             | Meetings Independent   | Crawley Borough       | Aviation Noise            | 14 August 2019    | → Local Advice feeding into National |
|             | Commission on Civil    | Council and ICCAN     |                           | 14 October 2019   | Policy                               |
|             | Aviation Noise (ICCAN) |                       |                           | 25 November 2019  |                                      |
|             | Gatwick Airport        | Gatwick Airport       | Forum to discuss          | 20 April 2017     |                                      |
|             | Transport Forum        | Limited, Metrobus,    | improvements to           | 12 June 2017      |                                      |
|             | Steering Group         | Highways England,     | surface access and        | 20 July 2017      |                                      |
|             |                        | Network Rail, West    | future transport links    | 6 October 2017    |                                      |
|             |                        | Sussex County         | with and in vicinity of   | 22 March 2018     |                                      |
|             |                        | Council, Surrey       | the airport.              | 28 June 2018      |                                      |
|             |                        | County Council, TfL,  |                           | 22 March 2018     |                                      |
|             |                        | Crawley Borough       |                           | 28 June 2018      |                                      |
|             |                        | Council               |                           | 20 September 2018 |                                      |
|             |                        |                       |                           | 13 December 2018  |                                      |
|             |                        |                       |                           | 12 March 2019     |                                      |
|             |                        |                       |                           | 11 June 2019      |                                      |
|             |                        |                       |                           | 17 September 2019 |                                      |
|             |                        |                       |                           | 12 December 2019  |                                      |
|             |                        |                       |                           | 4 February 2020   |                                      |
|             |                        |                       |                           | 12 March 2020     |                                      |
|             |                        |                       |                           | 11 June 2020      |                                      |
|             |                        |                       |                           | 3 December 2020   |                                      |
|             |                        |                       |                           | 17 June 2021      |                                      |

| Level of Cooperation Mechanism | Group                                    | Membership   | Key Issues Covered  | Dates of Meetings   | Outcomes   |
|--------------------------------|--|--|---|---|--|
|                                | Gatwick Parking Survey<br>Officers Group | Crawley, Horsham,<br>Mid Sussex, Mole<br>Valley, Tandridge,<br>Reigate & Banstead,<br>GAL.   | Discussion and agreement of parking survey results.   | 9 September 2021 1 October 2021 24 March 2022 30 June 2022 15 September 2022 15 December 2022 2 February 2023 23 March 2023 27 January 2016 16 May 2017 23 November 2017 14 September 2018 14 November 2018 3 December 2019 7 January 2020 30 January 2020 4 December 2020 10 September 2021 16 September 2022 24 November 2022 | <ul> <li>→ Agreement and sign-off of annual Gatwick Airport parking survey. Discussion with GAL.</li> <li>→ Joint Parking Surveys Undertaken:</li> <li>15 September 2017</li> <li>14 September 2018</li> <li>13 September 2019</li> <li>11 September 2020 (HDC 18 September 2020)</li> <li>10 September 2021 (HDC 9 September 2021)</li> <li>9 September 2022 (CBC 16 September 2022)</li> <li>→ Shared Local Plan Policy.</li> <li>→ Success at Appeals.</li> </ul> |
|                                | Gatwick DCO                              | Crawley Borough Council, East Sussex County Council, Horsham District Council, Kent County Council, Mid Sussex District Council, Mole Valley District Council, Reigate and Banstead Borough Council, | <ul> <li>General Planning         Strategy and approach</li> <li>Aviation Forecasting         and Capacity</li> <li>Socio-Economics</li> <li>Noise</li> <li>Air Quality</li> <li>Carbon and Climate         Change</li> </ul> | 85 Topic Working<br>Groups on<br>technical subjects<br>held by GAL, plus<br>additional sub-<br>group meetings,<br>and authority-only<br>technical sessions<br>including with<br>consultants.  | Joint response to Statement of Community Consultation (SoCC) Mar 2020, and Individual authority responses to second SoCC (May 2021) aligned on key matters. Individual authority responses to s42 consultation (Dec 2021) and to Summer  |

| Level of<br>Cooperation<br>Mechanism           | Group                                      | Membership   | Key Issues Covered   | Dates of Meetings   | Outcomes  |
|--|--|--|--|---|---|
|  |  | Surrey County Council, Tandridge District Council, West Sussex County Council. | <ul> <li>Transport</li> <li>Land Use</li> <li>Heritage</li> <li>Water</li> <li>Ecology</li> <li>Health, Major Accidents and Disasters</li> <li>Approach to Statements of Common Ground</li> <li>S106 and Requirements</li> </ul> |   | consultation (July 2022) aligned on many key issues.  Joint grant from DLUHC NSIP Innovation and Capacity Fund  Joint commissioning of Legal, Aviation, Noise, Air Quality, Carbon and socioeconomics advice.  Joint Adequacy of Consultation representation (July 2023)  Collaboration on inputs to emerging SoCGs with GAL. |
| Crawley Borough<br>Local Plan<br>Consultations | Email notifications of formal consultation | All Gatwick Diamond<br>and West Sussex<br>Authorities and<br>Prescribed Bodies | <ul> <li>Early Engagement draft<br/>Local Plan</li> <li>Submission draft Local<br/>Plan (initial Reg. 19<br/>Consultation)</li> <li>Submission draft Local<br/>Plan (further Reg. 19<br/>Consultation)</li> </ul>                | 15 July – 16 September 2019 20 January – 2 March 2020 6 January – 30 June 2021 9 May – 20 June 2023 | → Detailed responses back from neighbouring authorities raising cross-boundary concerns and support on which further detailed discussions could be held to address issues.  |

Appendix D: AMR Summary Extracts and Duty to Cooperate Milestone Timelines 2016 – 2021 (including additional information from 2021 – 2023)

#### 2016 - 2017

# Gatwick Diamond Memorandum of Understanding (July 2016)

The Gatwick Diamond Memorandum of Understanding (2012) was updated and agreed by all members of the Gatwick Diamond Authorities<sup>26</sup>.

## Gatwick Diamond Local Strategic Statement Review (2016)

In April 2016, the Gatwick Diamond Authorities<sup>27</sup> jointly commissioned consultants to undertake a review of the Gatwick Diamond Local Strategic Statement (LSS) (2012). Tandridge District Council, which had previously not formed part of the original Gatwick Diamond LSS published in 2012, participated as a full Authority member and signed up to the LSS update.

This included a Members' workshop, led by the consultants, and held in July 2016, for the Authorities' Portfolio Holders for Planning.

## County Infrastructure Studies

The West Sussex Infrastructure Study was prepared on behalf of West Sussex and Surrey local authorities. It assesses current infrastructure capacity and deficits in the area and the anticipated requirements to meet population projections. This document covers the whole of West Sussex county area, and is one of two documents published together:

- Surrey Infrastructure Study<sup>28</sup>; and
- West Sussex Infrastructure Study<sup>29</sup>.

In addition, a further document was prepared alongside the two county studies. The Gatwick Diamond Post 2030 Infrastructure Study sought to provide a strategic overview of potential future development between 2030 and 2050, with and without a second runway at Gatwick Airport.

### West Sussex and Greater Brighton Strategic Planning Board

In March 2017, CBC were formally invited to join the Joint West Sussex and Greater Brighton Strategic Planning Board.

## Joint Evidence Base Documents

Two new evidence base documents were jointly commissioned by Crawley Borough Council and Horsham District Council: Starter Homes and Housing Market Mix Studies. These were published in December 2016.

### Attendance at Local Plan examination hearings

Cooperation among the Northern West Sussex Authorities (Crawley, Horsham and Mid Sussex) has included attendance at Local Plan examination hearings by planning policy officers from the other authorities, including the contribution of evidence on relevant issues.

<sup>&</sup>lt;sup>26</sup> Gatwick Diamond Authorities: Crawley Borough Council; Horsham District Council; Mid Sussex District Council; Mole Valley District Council; Reigate and Banstead Borough Council; Surrey County Council; Tandridge District Council; West Sussex County Council.

<sup>&</sup>lt;sup>27</sup> Crawley Borough Council; Horsham District Council; Mid Sussex District Council; Mole Valley District Council; Reigate and Banstead Borough Council; Surrey County Council; Tandridge District Council; West Sussex County Council.

<sup>&</sup>lt;sup>28</sup> <a href="http://www.surreycc.gov.uk/environment-housing-and-planning/development-in-surrey/surrey-future/surrey-infrastructure-study">http://www.surreycc.gov.uk/environment-housing-and-planning/development-in-surrey/surrey-future/surrey-infrastructure-study</a>

http://www.businesswestsussex.co.uk/storage/downloads/resource\_westsussexinfrastructurestudy\_1472035643.pdf

This was a feature of the hearings relating to the Mid Sussex District Plan held in November 2016 and January 2017. The focus of these hearing sessions related to Duty to Cooperate and in particular housing numbers and unmet needs arising from Crawley and Brighton and Hove.

A Joint Position Statement, particularly relating to housing needs and supply, has been regularly updated by the three authorities. Further evidence was submitted throughout the Mid Sussex District Plan hearings in particular relation to Crawley's unmet housing needs.

## Strategic Sites 'At Crawley'

Meetings were held with neighbouring authorities, Horsham District Council; Mid Sussex District Council and Reigate and Banstead Borough Council to discuss proposed, promoted and potential strategic sites close to Crawley's administrative boundary.

A meeting was held with Thames Water, in August 2016, jointly with Horsham and Mid Sussex District Councils, to discuss the capacity of Crawley Sewage Treatment Works and the wastewater network in relation to meeting development needs of planned, proposed and speculative developments within and adjacent to Crawley.

## Gatwick Officers Group and Gatwick Joint Local Authorities

Crawley Borough Council hosted officers from West Sussex County Council and other adjoining local authorities at meetings of the Gatwick Officers Group (GOG) on 8 June and 6 December 2016, for discussion of current and emerging issues relating to the operation, growth and development of the airport.

An additional meeting was held with Gatwick Airport Limited on 12 December 2016 to discuss the Gatwick Airport Annual Monitoring Report, Legal Agreement, and other issues raised through GOG and the Gatwick Joint Local Authorities meeting.

## 2017 - 2018

### Gatwick Diamond Local Strategic Statement Review (2017)

In April 2016, the Gatwick Diamond Authorities<sup>30</sup> had jointly commissioned consultants to undertake a review of the Gatwick Diamond Local Strategic Statement (LSS) (2012). Tandridge District Council, which had previously not formed part of the original Gatwick Diamond LSS published in 2012, participated as a full Authority member and signed up to the LSS update.

The updated Gatwick Diamond Local Strategic Statement was agreed at the Members' meeting of the Gatwick Diamond Local Authorities in June 2017 and published subsequently<sup>31</sup>.

### West Sussex and Greater Brighton Strategic Planning Board

CBC joined the Joint West Sussex and Greater Brighton Strategic Planning Board in an observing capacity in April 2017, and formally joined in January 2018.

As part of the West Sussex and Greater Brighton Strategic Planning Board, CBC participated in the submission of a joint Bid to support strategic planning work for a revised Local Strategic Statement in January 2018.

<sup>&</sup>lt;sup>30</sup> Crawley Borough Council; Horsham District Council; Mid Sussex District Council; Mole Valley District Council; Reigate and Banstead Borough Council; Surrey County Council; Tandridge District Council; West Sussex County Council.

<sup>31 &</sup>lt;u>Local Strategic Statement</u> and <u>Evidence Base Report</u>: further details on CBC webpage: <a href="http://www.crawley.gov.uk/pw/Planning">http://www.crawley.gov.uk/pw/Planning</a> and <u>Development/Planning</u> <u>Policy/GatwickDiamondLocalStrategicStatement/index.htm</u>

## Attendance at Local Plan examination hearings

Cooperation among the Northern West Sussex Authorities (Crawley, Horsham and Mid Sussex) has included attendance at Local Plan examination hearings by planning policy officers from the other authorities, including the contribution of evidence on relevant issues.

This was a feature of the hearings relating to the Mid Sussex District Plan held in July 2017. The focus of these hearing sessions related to Duty to Cooperate and in particular housing numbers and unmet needs arising from Crawley.

The Mid Sussex District Plan was successfully adopted by Mid Sussex District Council in March 2018<sup>32</sup>. This includes the confirmation that the minimum housing figure established within the District Plan includes a contribution towards meeting the unmet needs arising in the Northern West Sussex Housing Market Area from Crawley<sup>33</sup>. In addition, the District Plan commits to account for any residual unmet need through monitoring and future reviews of the District Plan to ensure the HMA can meet its housing need as far as is consistent with the policies set out in the National Planning Policy Framework<sup>34</sup>.

Crawley Borough Council also engaged in the preparation of the Reigate and Banstead Development Management Plan process, submitting responses in relation to the Regulation 18 consultation undertaken November 2017 and Regulation 19 consultation in February 2018.

Discussions were held between Crawley Borough Council and Tandridge District Council in relation to the Tandridge District Local Plan, particularly considering the transport modelling and sites.

## Strategic Sites 'At Crawley'

Meetings were held with neighbouring authorities, Horsham District Council; Mid Sussex District Council; and Reigate and Banstead Borough Council to discuss proposed, promoted and potential strategic sites close to Crawley's administrative boundary.

### Ashdown Forest

Meetings were held with a significant number of local authorities<sup>35</sup> affected by the Ashdown Forest Special Area of Conservation and Natural England. These were focused on understanding the requirements of the Habitats Regulations in relation to Local Plan development and planning application approvals. This included the initial preparation of a Statement of Common Ground.

## Gatwick Officers Group and Gatwick Joint Local Authorities

Crawley Borough Council hosted officers from West Sussex County Council and other adjoining local authorities at meetings of the Gatwick Officers Group (GOG), for discussion of current and emerging issues relating to the operation, growth and development of the airport, and attendance at quarterly GATCOM meetings, which involve the local authorities' Members.

An additional meeting was held with Gatwick Airport Limited on 12 December 2016 to discuss the Gatwick Airport Annual Monitoring Report, Legal Agreement, and other issues raised through GOG and the Gatwick Joint Local Authorities meeting.

<sup>32</sup> https://www.midsussex.gov.uk/planning-building/mid-sussex-district-plan/

<sup>33</sup> Mid Sussex District Plan 2014-2031, pages 30-31 (2018) MSDC

<sup>34</sup> Mid Sussex District Plan 2014-2031, pages 33-34 (2018) MSDC

<sup>&</sup>lt;sup>35</sup> Including: Brighton and Hove City Council, Crawley Borough Council, East Sussex County Council, Hastings Borough Council, Horsham District Council, Lewes and Eastbourne Councils, Mid Sussex District Council, Rother District Council, Sevenoaks District Council, South Downs National Park Authority, Tandridge District Council, Tonbridge and Malling Borough Council, Tunbridge Wells Borough Council, Wealden District Council and West Sussex County Council.

The following outputs were secured during the 2018/19 monitoring year.

| Output   | Parties  | Date             |
|--|--|------------------|
| Signed Statement of Common Ground:<br>Ashdown Forest       | <ul><li>Crawley Borough Council</li><li>Ashdown Forest Authorities</li></ul> | 16 April 2018    |
| Signed Statement of Common Ground:<br>Tandridge Local Plan | Crawley Borough Council     Tandridge District Council                       | 10 December 2018 |
| Adoption of High Weald AONB Management Plan                | Crawley Borough Council     High Weald Authorities                           | 8 March 2019     |

Key agreements and actions from the monitoring year are set out below:

## **Gatwick Diamond**

Progress across the Gatwick Diamond Authorities during the 2018/19 monitoring period primarily focused on supporting joint representations to the London Plan Examination. This included representatives from the Gatwick Diamond Local Planning Authorities' attendance at the housing numbers technical seminar (November 2018) and as part of the wider south east hearing session (January 2019).

## West Sussex and Greater Brighton Strategic Planning Board

Crawley Borough Council attended the Strategic Planning Board meetings held in July 2018 and February 2019, and participated in the Officer Group, through meetings and electronic correspondence, established to progress the strategic cross-boundary joint working for the area and to support the Planning Board.

#### Northern West Sussex Authorities

Regular meetings were held between the Northern West Sussex Authorities (Crawley, Horsham, Mid Sussex and West Sussex County). These meetings include constructive discussions regarding implementation of the existing adopted Local Plan, progression towards reviews of the Local Plans and updating of the joint evidence base.

During the 2018/19 monitoring year this included the joint commissioning of the following evidence:

- EcoServ Horsham and Crawley, commissioned September 2018;
- Economic Growth Assessment Crawley, Horsham and Mid Sussex, commissioned February 2019;
- Strategic Housing Market Assessment Crawley and Horsham, with Mid Sussex engaged, commissioned February 2019.

Attendance at Local Plan examination hearings and the preparation of Local Plans
Cooperation among the Gatwick Diamond Authorities (Crawley, Horsham, Mole Valley, Mid Sussex, Reigate and Banstead, Surrey County, Tandridge and West Sussex County) on Local Plan preparations has included providing feedback on emerging Local Plans and approaches, discussions on cross-boundary matters and preparation of Statements of Common Ground as well as attendance at Local Plan examination hearings by planning policy officers.

Crawley Borough Council made representations to the initial Regulation 18 public consultation undertaken by Horsham District Council on its Horsham District Plan review in June 2018.

Crawley Borough Council also engaged in the preparation of the Reigate and Banstead Development Management Plan process, following up the representations made in the previous monitoring period, with Crawley Borough Council officer attendance at the Examination hearing sessions held on Duty to Cooperate and Economic Growth (October 2018) and in relation to the Strategic Employment Site (November 2018).

Discussions were held between Crawley Borough Council and Tandridge District Council in relation to the Tandridge District Local Plan, particularly considering the transport modelling and sites in June 2018. This concluded in a jointly signed Statement of Common Ground between the two authorities (December 2018)

## Strategic Sites 'At Crawley'

Meetings were held with neighbouring authorities, Horsham District Council; Mid Sussex District Council; and Reigate and Banstead Borough Council to discuss proposed, promoted and potential strategic sites close to Crawley's administrative boundary.

In particular, regular meetings were attended by officers in relation to proposals being promoted by Homes England in relation to strategic development to the west of Crawley, for up to 10,000 new homes, in the form of three new neighbourhoods as urban extensions to Crawley, within Horsham District Council's administrative area. These meetings involved both Horsham District and Crawley Borough Councils as well as West Sussex County Council.

## Ashdown Forest

Meetings were held with a significant number of local authorities<sup>36</sup> affected by the Ashdown Forest Special Area of Conservation and Natural England. These were focused on understanding the requirements of the Habitats Regulations in relation to Local Plan development and planning application approvals. In order to understand the issues at the highest officer level in the council, meetings across the Local Authorities' Chief Executives were held in addition to those at the technical officer level.

The joint working across the authorities secured the preparation, and signing, of a Statement of Common Ground (April 2018).

A meeting was also held across the wider authorities in specific relation to the Wealden draft Local Plan in September 2018.

## Gatwick Officers Group and Gatwick Joint Local Authorities

Crawley Borough Council hosted officers from West Sussex County Council and other adjoining local authorities at meetings of the Gatwick Officers Group (GOG), for discussion of current and emerging issues relating to the operation, growth and development of the airport, and attendance at quarterly GATCOM meetings, which involve the local authorities' Members. A Noise and Mitigation Briefing Session was held in April 2018.

An additional meeting was held with Gatwick Airport Limited on 5 April 2018 to discuss the Gatwick Airport Annual Monitoring Report.

### Infrastructure

Meetings were held between Crawley Borough Council and the infrastructure providers in relation to the following:

Education (LocatED, April 2018)

<sup>&</sup>lt;sup>36</sup> Including: Brighton and Hove City Council, Crawley Borough Council, East Sussex County Council, Hastings Borough Council, Horsham District Council, Lewes and Eastbourne Councils, Mid Sussex District Council, Rother District Council, Sevenoaks District Council, South Downs National Park Authority, Tandridge District Council, Tonbridge and Malling Borough Council, Tunbridge Wells Borough Council, Wealden District Council and West Sussex County Council.

- Rail potential new stations between Crawley and Horsham (Horsham District Council, Crawley Borough Council, West Sussex County Council, Network Rail and the Developers, 'at least' monthly meetings between April and August 2018)
- Waste Water Network and Waste Water Treatment (Crawley Borough Council, Horsham District Council, Mid Sussex District Council and Thames Water, November 2018).

The following outputs were secured, and key milestones reached, during the 2019/20 monitoring year.

| Output  | Parties  | Date             |
|---|--|------------------|
| Publication of Joint Evidence: Strategic<br>Housing Market Assessment   | Crawley Borough Council     Horsham District Council   | 29 November 2019 |
| Joint Signed Homes England Strategic Site<br>Planning Performance Agreement   | <ul> <li>Crawley Borough Council</li> <li>Horsham District Council</li> <li>West Sussex District Council</li> <li>Homes England</li> </ul> | 8 January 2020   |
| Commencement of Formal Public<br>Consultation on Crawley's Submission draft<br>Local Plan Review (Regulation 19: Publication) | <ul><li>Crawley Borough Council</li><li>Public</li></ul>   | 20 January 2020  |
| Formal Letter sent to all Neighbouring<br>Authorities to clarify Crawley Borough's level<br>of unmet needs.                   | <ul> <li>Crawley Borough Council</li> <li>Local Authorities within the<br/>Coast to Capital LEP area</li> </ul>                            | 21 January 2020  |
| Publication of Joint Evidence: Economic<br>Growth Assessment  | <ul><li>Crawley Borough Council</li><li>Horsham District Council</li><li>Mid Sussex District Council</li></ul>                             | 27 January 2020  |
| Formal Public Consultation on Crawley's<br>Submission draft Local Plan Review closed<br>(Regulation 19: Publication)          |  | 2 March 2020     |

Key agreements and actions from the monitoring year are set out below:

## Gatwick Diamond Local Planning Authorities

The Gatwick Diamond Authorities continued to meet to discuss cross-boundary and strategic planning issues affecting the area.

## West Sussex and Greater Brighton Strategic Planning Board

As part of the West Sussex and Greater Brighton Strategic Planning Board, CBC has been in discussions regarding taking forward work on a Local Strategic Statement (LSS3) for the West Sussex and Greater Brighton area.

Two member meetings of the Strategic Planning Board were held during this monitoring year (12 September 2019 and 25 March 2020) in order to progress the necessary background evidence work to support this.

### Northern West Sussex Authorities

Meetings were held between the Northern West Sussex Authorities (CBC, Horsham District, Mid Sussex District and West Sussex County Councils) to consider the implications of the Local Plan Reviews and updated evidence across the housing market area.

Two significant pieces of background evidence were jointly commissioned and completed covering the Northern West Sussex area: the Strategic Housing Market Assessment (an update commissioned by Crawley Borough Council and Horsham District Council, with Mid Sussex District Council as a partner, reflecting the different stages of plan preparation of the three authorities) and the Economic Growth Assessment (jointly commissioned by Crawley Borough Council, Horsham District Council and Mid Sussex District Council).

Work commenced on an updated Statement of Common Ground for the Northern West Sussex authorities to support the Local Plan Reviews.

## **Engagement in Local Plan preparations**

Cooperation has included discussions and engagement in neighbouring authorities' Local Plan preparations. This has included engagement in the Mid Sussex District Plan Site Allocations Development Plan Document. This ensured CBC were kept sufficiently informed in the emerging evidence to allow for progression to be made towards preparing a Statement of Common Ground between the two authorities to support this process.

## Strategic Sites 'At Crawley'

Meetings were held with Horsham District Council and West Sussex County Council to discuss proposed, promoted and potential strategic sites close to Crawley's administrative boundary. This includes the long-term strategic proposals for up to three new neighbourhoods to the west of Crawley, being promoted by Homes England, and the detailed "first phase" neighbourhood of this wider Homes England aspiration, to the west of Ifield.

A joint agreement was signed by the authorities, Crawley Borough Council, Horsham District Council and West Sussex County Council, and Homes England to formally discuss preapplication matters, without prejudice, in relation to the Homes England promoted West of Ifield site, immediately adjacent to Crawley's administrative borough boundaries. Whilst this site lies predominantly within Horsham District, some landownership is within Crawley's boundaries and infrastructure linkages would connect into the borough, and the impacts on services and setting would be felt mostly on the town of Crawley.

Following this agreement, a series of technical pre-application meetings have been held jointly with officers from each authorities in attendance. Technical meetings have involved on-going discussions on: transport, including transport modelling, the need for a Crawley western link road and maximising sustainable transport options; education; open space provision; sustainability and exemplar development; and existing character assessment. Crawley's urban design expertise is a shared resource for both Crawley and Horsham authorities in relation to these proposals.

## Gatwick Officers Group and Gatwick Joint Local Authorities

Crawley Borough Council arranged officers from West Sussex County Council and other adjoining local authorities at meetings of the Gatwick Officers Group (GOG), for discussion of current and emerging issues relating to the operation, growth and development of the airport including the proposed Development Consent Order for the use of the Northern Runway, and attendance at quarterly GATCOM meetings, which involve the local authorities' Members.

#### Infrastructure

Meetings were continued to be held between Crawley Borough Council and a wide range of interested organisations in relation to the potential new stations between Crawley and Horsham (Horsham District Council, Crawley Borough Council, West Sussex County Council, Network Rail, Department for Transport, GTR, Coast to Capital LEP) to consider further the impacts and potential options and opportunities.

Meetings were held to prepare and commence the Transport Modelling for the Crawley Local Plan between Crawley Borough Council and West Sussex County Council. This

included liaising with Highways England on the draft brief, as part of the Inception Meeting with the appointed consultants, and in agreeing the detailed methodology.

The Gatwick Sub-Region Water Cycle Study update was jointly commissioned by Crawley Borough Council, Horsham District Council, Mid Sussex District Council and Reigate and Banstead Borough Council. This study included the involvement of the water companies, the Environment Agency and Natural England.

A joint Strategic Flood Risk Assessment was commissioned by Crawley Borough Council and Horsham District Council. This included the involvement of the Environment Agency.

#### 2020 - 2021

The following outputs were secured during the 2020/21 monitoring year.

| -   |  |                   |
|---|--|-------------------|
| Output  | Parties  | Date              |
| Signed West Sussex County Statement of Common Ground  | <ul> <li>West Sussex County Council</li> <li>All West Sussex District and<br/>Borough Councils</li> <li>South Downs National Park<br/>Authority</li> </ul>           | 27 April 2020     |
| Signed Mid Sussex and Crawley Statement of Common Ground: Mid Sussex Site Allocations Development Plan Document               | <ul><li>Mid Sussex District Council</li><li>Crawley Borough Council</li></ul>  | 6 May 2020        |
| Signed Northern West Sussex Statement of Common Ground  | <ul> <li>Crawley Borough Council</li> <li>Horsham District Council</li> <li>Mid Sussex District Council</li> <li>West Sussex County Council</li> </ul>               | 6 June 2020       |
| Completion of Joint Evidence: Gatwick Sub-<br>Region Water Cycle Study  | <ul> <li>Crawley Borough Council</li> <li>Horsham District Council</li> <li>Mid Sussex District Council</li> <li>Reigate and Banstead Borough<br/>Council</li> </ul> | 28 August 2020    |
| Completion of Joint Evidence: Strategic Flood<br>Risk Assessment  | <ul><li>Crawley Borough Council</li><li>Horsham District Council</li></ul>   | 14 September 2020 |
| Commencement of Formal Public<br>Consultation on Crawley's Submission draft<br>Local Plan Review (Regulation 19: Publication) | <ul><li>Crawley Borough Council</li><li>Public</li></ul>   | 6 January 2021    |
| Signed Crawley Borough Council and Mole<br>Valley District Council Statement of Common<br>Ground                              | <ul><li>Crawley Borough Council</li><li>Mole Valley District Council</li></ul>   | 25 January 2021   |
| Signed Crawley Borough Council and Reigate and Banstead Borough Council Statement of Common Ground                            | <ul> <li>Crawley Borough Council</li> <li>Reigate and Banstead Borough<br/>Council</li> </ul>  | 5 February 2021   |

Key agreements and actions from the monitoring year are set out below:

## **Gatwick Diamond Local Planning Authorities**

CBC met with a number of the Gatwick Diamond Authorities individually during this monitoring year, in order to progress specific cross-boundary strategic issues.

#### This included:

- Mole Valley District Council, in relation to housing needs and delivery, employment needs, education, health and green belt.
- Reigate and Banstead Borough Council, in relation to employment needs and strategic employment sites, transport and highway network implications, water and waste water infrastructure capacity, housing needs and delivery, Gatwick Airport, education and health.

## West Sussex and Greater Brighton Strategic Planning Board

The West Sussex and Greater Brighton Strategic Planning Board appointed a Strategic Planning Advisor, who commenced work with the Planning Officers for West Sussex and Greater Brighton in summer 2020.

Meetings of the Strategic Planning Board agreed joint responses to the Government's consultations on Planning Reform: Changes to the Current Planning System and the Planning White Paper (October and November 2020). As well as considering and agreeing the revised work programme of the LSS3, taking into account delays caused by COVID and the appointment of the Strategic Planning Advisor.

### Northern West Sussex Authorities

A Statement of Common Ground was signed by the Northern West Sussex Authorities (CBC, Horsham District, Mid Sussex District and West Sussex County Councils).

## **Engagement in Local Plan preparations**

Cooperation has included discussions and engagement in neighbouring authorities' Local Plan preparations, on an individual one-to-one basis, to discuss the details of the progression on Local Plans, including the unmet needs arising from Crawley as identified through the emerging Crawley Borough Local Plan Review.

This has led to signed Statements of Common Ground with Mole Valley District Council and Reigate and Banstead Borough Council.

Frequent planning policy meetings with Horsham District Council have been held, particularly important as the two Local Plan Reviews are being prepared against a similar timetable. A Statement of Common Ground is in preparation between the two authorities.

A Statement of Common Ground between Mid Sussex and CBC to the Mid Sussex District Plan Site Allocations Development Plan Document was signed.

## Strategic Sites 'At Crawley'

Meetings were held with neighbouring authorities, Horsham District Council and West Sussex County Council to discuss proposed and potential strategic sites promoted by Homes England close to Crawley's administrative boundary continuing on as part of the planning performance agreement in relation to the first phase new neighbourhood at west of Ifield, as well as strategic meetings relating to the wider scheme and key infrastructure elements associated with that.

Whilst this site lies predominantly within Horsham District, some landownership is within Crawley's boundaries and infrastructure linkages would connect into the borough, and the impacts on services and setting would be felt mostly on the town of Crawley.

Technical pre-application meetings have been held jointly with officers from each authorities in attendance. Technical meetings have involved on-going discussions on: transport, including transport modelling, the need for a Crawley western link road and maximising sustainable transport options; education; open space provision; sustainability and exemplar development; and existing character assessment. Crawley's urban design expertise is a shared resource for both Crawley and Horsham authorities in relation to these proposals.

Joint discussions between Horsham District Council and Crawley Borough Council agreed the starting point of a 'blended' housing mix based on the evidence set out in the joint Strategic Housing Market Assessment.

Facilities Planning Model work commenced with Sport England leading this, to understand the needs of indoor sports facilities (sports halls and swimming pools) from strategic urban extensions to Crawley.

## Ashdown Forest

Continued engagement by CBC in the Ashdown Forest Working Group to understand the requirements of the Ashdown Forest SAC/SPA on the Habitats Regulations requirements for CBC as part of the Local Plan Review process, in particular in relation to cumulative impacts. This included joint commissioning and consideration of options for continuing monitoring across the Ashdown Forest and what form this could and should take.

## Gatwick Officers Group and Gatwick Joint Local Authorities

Due to the major impact of the COVID-19 pandemic on aviation, Gatwick Airport Limited (GAL) paused their work on the Development Consent Order. An electronic update was circulated to the Gatwick Officers Group (GOG) and Gatwick Joint Local Authorities (GJLA) members. West Sussex County Council and Crawley Borough Council met with GAL to discuss the updating of the S106 Agreement, and both councils have inputted into the independent verification of GAL's Annual Monitoring Report. Crawley Borough Council arranged a GOG meeting for January 2021 to discuss current and emerging issues relating to the operation, growth and development of the airport. Crawley Borough Council attended the GATCOM meetings in July and October, and presented its Local Plan policies at the January 2021 GATCOM meeting.

#### <u>Infrastructure</u>

A Statement of Common Ground was signed between West Sussex County Council and all of the district and borough authorities within the county, setting out an agreed framework for working on county matters.

Meetings were continued to be held between Crawley Borough Council and a wide range of interested organisations in relation to the potential new stations between Crawley and Horsham (Horsham District Council, Crawley Borough Council, West Sussex County Council, Network Rail, Department for Transport, GTR, Coast to Capital LEP) to consider further the impacts and potential options and opportunities. The final report on this, prepared by WSP on behalf of Network Rail, was shared to all partners.

Meetings were held to inform the Transport Modelling for the Crawley Local Plan between Crawley Borough Council and West Sussex County Council and the appointed consultants. A draft report was shared and comments were provided back to the consultants.

Strategic transport discussions have taken place to consider the further work needed to assess the potential route of the Crawley western link road through the Gatwick Airport Safeguarded land, including the impact on the potential River Mole diversion and existing land uses.

The Gatwick Sub-Region Water Cycle Study update was completed. This had been jointly commissioned by Crawley Borough Council, Horsham District Council, Mid Sussex District Council and Reigate and Banstead Borough Council. This study included the involvement of the water companies, the Environment Agency and Natural England.

A joint Strategic Flood Risk Assessment was completed. This had been jointly commissioned by Crawley Borough Council and Horsham District Council. This included the involvement of the Environment Agency.

Further work was commissioned jointly by Crawley Borough Council, Horsham District Council and Chichester District Council, along with input from South Downs National Park, Arun District Council, Mid Sussex District Council and Waverley Borough Council on securing water neutrality over the Southern Water Sussex North Water Resource Area.

The following outputs were secured, and key milestones reached, during the 2021/22 monitoring year.

| Output  | Parties  | Date              |
|---|--|-------------------|
| Signed Worthing Borough Council and<br>Crawley Borough Council Statement of<br>Common Ground                            | <ul><li>Crawley Borough Council</li><li>Worthing Borough Council</li></ul>   | 13 May 2021       |
| Published Transport Modelling Study<br>(Supported by West Sussex County Council<br>and National Highways                | <ul> <li>Crawley Borough Council</li> <li>West Sussex County Council</li> <li>National Highways</li> <li>Stantec Ltd.</li> </ul>   | 18 May 2021       |
| Formal Public Consultation on Crawley's<br>Submission draft Local Plan Review closed<br>(Regulation 19: Publication)    |  | 30 June 2021      |
| Published Water Neutrality Study: Part A –<br>Individual Local Authority Areas (Joint<br>Commission)                    | <ul> <li>Crawley Borough Council</li> <li>Chichester District Council</li> <li>JBA Consulting Ltd.</li> <li>Environment Agency</li> <li>Natural England</li> <li>Southern Water</li> </ul>   | 6 July 2021       |
| Signed Arun District Council and Crawley<br>Borough Council Statement of Common<br>Ground                               | Arun District Council     Crawley Borough Council  | 22 July 2021      |
| Natural England issue Position Statement regarding Applications for Development within Sussex North Water Resource Zone | <ul> <li>Chichester District Council</li> <li>Crawley Borough Council</li> <li>Horsham District Council</li> <li>South Downs National Park</li> <li>West Sussex County Council</li> <li>Natural England</li> </ul>                       | 14 September 2021 |
| Confirmation of Crawley Borough Council's interest in joining Great Crested Newt District Licencing for West Sussex     | <ul> <li>Crawley Borough Council</li> <li>NatureSpace Partnership</li> <li>Horsham District Council</li> <li>Mid Sussex District Council</li> <li>South Downs National Park<br/>Authority</li> <li>West Sussex County Council</li> </ul> | 22 October 2021   |
| Crawley Borough Council representation to<br>Mole Valley Local Plan Regulation 19<br>Publication Consultation           | <ul><li>Crawley Borough Council</li><li>Mole Valley District Council</li></ul>   | 5 November 2021   |
| Confirmation of CBC commitment to contribute to joint Ashdown Forest Air Quality Monitoring                             | <ul><li>Crawley Borough Council</li><li>Ashdown Forest Working<br/>Group Authorities</li></ul>   | 2 March 2022      |

# **Gatwick Diamond Local Planning Authorities**

The regular meetings of the Gatwick Diamond Authorities took place on:

• 26 April 2021

#### 18 October 2021

CBC provided formal representations to the Mole Valley Local Plan Regulation 19 Consultation.

## West Sussex and Greater Brighton Strategic Planning Board

Two meetings of the West Sussex and Greater Brighton Planning Officer Group were held during this monitoring year in order to progress strategic work in relation to the Local Strategic Statement:

- 20 May 2021
- 14 January 2022

CBC met with the West Sussex and Greater Brighton Authorities on an individual 1:1 basis to discuss direct cross-boundary matters arising from emerging Local Plans. This included Worthing Borough Council and Arun District Council.

## Key outputs from these meetings included:

- → Worthing Borough Council and Crawley Borough Statement of Common Ground
- → Arun District Council and Crawley Borough Council Statement of Common Ground

## Northern West Sussex Authorities

The Northern West Sussex Authorities (Crawley Borough, Mid Sussex District, Horsham District and West Sussex County Council) continued to meet to discuss strategic planning matters across the housing market area:

- 17 May 2021
- 12 July 2021
- 17 February 2022
- 31 March 2022

### **Engagement in Local Plan preparations**

Cooperation has included discussions and engagement in neighbouring authorities' Local Plan preparations. This has included representations being made by Crawley Borough Council to the Mole Valley Local Plan (see paragraph 7.5 above) and Statements of Common Ground being agreed with Worthing Borough Council, in relation to the Worthing Local Plan and the Crawley Borough Local Plan, and Arun District Council (see paragraphs 7.7-7.8 above).

Crawley Borough Council and Horsham District Council continue to meet frequently at a variety of levels, including a regular planning policy meeting held three weekly.

Crawley Borough Council and Mid Sussex District Council met on to discuss the Mid Sussex District Plan Review and the Crawley Local Plan updates:

- 29 September 2021
- 22 December 2021

## Crawley Local Plan Review

The Regulation 19 consultation for the Crawley draft Local Plan Review closed during this monitoring period. Alongside the Local Plan document and Local Plan Map, other key documents (including the Sustainability Appraisal/Strategic Environmental Assessment, Infrastructure Plan, Consultation Statement, and a draft Habitats Regulations Assessment) and a range of evidence base documents were published for public scrutiny. The consultation was extended beyond the intended 6-week period, due to the late publication of some evidence (in particular, viability and transport modelling), and did not close until these had been published for 6-weeks. This extended the Regulation 19 consultation into this current monitoring period (2021/22).

The Duty to Cooperate Statement describes the processes undertaken in relation to addressing the identified cross-boundary strategic issues and the progress made, along with the dates and key outputs from meetings held with the Prescribed Bodies and strategic

groups. As an appendix, it included the letter previously sent to all neighbouring authorities (January 2020) setting out the anticipated levels of Crawley's unmet need and requesting support in meeting these, along with the responses received. It also appended the signed Statements of Common Ground agreed to date.

Feedback on the draft Submission Local Plan and the draft Duty to Cooperate Statement were provided by Prescribed Bodies. This has fed into updates of both the Local Plan and the Duty to Cooperate Statement.

Representations made by West Sussex County Council during the 2021 Regulation 19 Consultation to the Local Plan led to Crawley Borough Council commissioning additional evidence in relation to the Area of Search for a proposed Crawley Western Link Road, in partnership with West Sussex County Council. Key stakeholders identified through the process of this study were Horsham District Council, Gatwick Airport Limited, Homes England and the Environment Agency.

## Strategic Sites 'At Crawley'

Meetings were held with Horsham District Council and West Sussex County Council to discuss proposed, promoted and potential strategic sites close to Crawley's administrative boundary.

A series of technical pre-application meetings have been held jointly with officers from each of the authorities in attendance. Technical meetings have involved on-going discussions on: health facilities; employment and economic development; Gypsy and Traveller provision; open space provision; energy and sustainability; indoor sports facilities; transport, including bus strategy; water neutrality.

Crawley's urban design expertise is a shared resource for both Crawley and Horsham authorities in relation to these proposals.

## Gatwick Officers Group and Gatwick Joint Local Authorities

Crawley Borough Council coordinates the Gatwick Officers Group and the Members' Gatwick Joint Local Authorities with West Sussex County Council and other adjoining local authorities. These groups discuss current and emerging issues relating to the operation, growth and development of the airport including the proposed Development Consent Order for the use of the Northern Runway. CBC is also an active participant in the Gatwick Airport Consultative Committee and its Steering Group, GATCOM.

#### Infrastructure

Meetings continued to be held to prepare the Transport Modelling for the Crawley Local Plan between Crawley Borough Council and West Sussex County Council.

In addition, meetings were held to support the Crawley Western Link Road Study (see paragraph 7.16 above).

### Ashdown Forest

Meetings of the Ashdown Forest Working Group were held:

- 6 October 2021
- 3 December 2021
- 22 February 2022

As part of these meetings discussions were held in relation to undertaking and supporting joint commissions in relation to Air Quality Modelling; Air Quality Monitoring; and Transport Modelling. Crawley Borough Council confirmed its commitment to contribute to joint Ashdown Forest Air Quality Monitoring. The other two elements of the joint working were not as progressed and involved further discussions in the subsequent monitoring year.

## Water Neutrality

Joint work was commissioned on considering the implications of water supply abstraction and securing water neutrality for the Sussex North Water Resource Zone by Crawley, Chichester and Horsham councils. The first part of this work was published during this

monitoring year (2021/22) and work continued in the subsequent monitoring year (2022/23) on the subsequent stages.

A formal Position Statement was issued by Natural England on 14 September 2021 to the Local Planning Authorities within the Sussex North Water Resource Zone, which set out that information collected by Natural England shows that abstraction within the Southern Water Sussex North Water Resource Zone may be having a negative impact on the designated sites in the Arun Valley. Natural England advised that any new development taking place in the area must not add to this negative impact.

A significant number of meetings were held during this monitoring year to look into addressing this unexpected, complex and unique situation:

- 9 June 2021 (Crawley Borough Council and Natural England HRA meeting)
- 15 September 2021 (Crawley Borough Council/Horsham District Council/Chichester District Council/Mid Sussex District Council/South Downs National Park Authority/Natural England/Environment Agency/Southern Water/Lepus Consulting/JBA Consulting)
- 1 October 2021 (Policy and Development Management Planning Officers from Crawley Borough Council/Horsham District Council/Chichester District Council/Mid Sussex District Council/South Downs National Park Authority/West Sussex County Council)
- 8 November 2021 (Sussex North Water Resource Zone Local Authorities Chief Executives and Natural England)
- 12 November 2021 (Sussex North Water Resource Zone Local Authorities Chief Executives and Southern Water)
- 15 November 2021 (Head of Service/Director meeting Crawley Borough Council and Horsham District Council)
- 22 November 2021 (Sussex North Water Resource Zone Local Authorities and Natural England)
- 29 November 2021 (Crawley Borough Council/Horsham District Council/Chichester District Council/Mid Sussex District Council/South Downs National Park Authority/Natural England/Environment Agency/Southern Water/JBA Consulting)
- 30 November 2021 (Sussex North Water Resource Zone Local Authorities Chief Executives and Natural England)
- 6 December 2021 (North Sussex Water Resource Zone Water Neutrality Meeting of the LPA Chief Executives: Crawley Borough Council/Horsham District Council/Chichester District Council/Mid Sussex District Council/South Downs National Park Authority/West Sussex County Council/Natural England/Southern Water/JBA Consulting)
- 16 December 2021 (Crawley Borough Council/Horsham District Council/Chichester District Council/Mid Sussex District Council/South Downs National Park Authority/West Sussex County Council/Natural England)
- 22 December 2021 (Sussex North Water Resource Zone Water Neutrality Governance and Strategy meeting Crawley Borough Council/Horsham District Council/Chichester District Council/Mid Sussex District Council/South Downs National Park Authority/West Sussex County Council)
- 11 January 2022 (Crawley Borough Council and West Sussex County Council)
- 12 January 2022 (Crawley Borough Council/Horsham District Council/Chichester District Council/Mid Sussex District Council/South Downs National Park Authority/JBA Consulting)

- 20 January 2022 (North Sussex Water Resource Zone Water Neutrality Meeting of the LPA Chief Executives: Crawley Borough Council/Horsham District Council/Chichester District Council/Mid Sussex District Council/South Downs National Park Authority/West Sussex County Council/Natural England/Environment Agency/Southern Water/Ofwat)
- 28 January 2022 (Sussex North Water Resource Zone Water Neutrality Governance and Strategy meeting Crawley Borough Council/Horsham District Council/Chichester District Council/Mid Sussex District Council/South Downs National Park Authority/West Sussex County Council)
- 9 February 2022 (Crawley Borough Council/Horsham District Council/Chichester District Council/Mid Sussex District Council/South Downs National Park Authority/JBA Consulting)
- 18 February 2022 (North Sussex Water Resource Zone Water Neutrality Meeting of the LPA Chief Executives: Crawley Borough Council/Horsham District Council/Chichester District Council/Mid Sussex District Council/South Downs National Park Authority/West Sussex County Council/Natural England/Environment Agency/DEFRA/DLUHC)
- 9/10 March 2022: JBA Water Neutrality Workshop Water Efficient Design; Offsetting Remaining Water Demand; Financing; Governance and Monitoring (Crawley Borough Council/Horsham District Council/Chichester District Council/Mid Sussex District Council/South Downs National Park Authority/West Sussex County Council/Natural England/Environment Agency/DLUHC/Home Builders Federation/JBA)
- 30 March 2022 (Crawley Borough Council/Horsham District Council/Chichester District Council/Mid Sussex District Council/South Downs National Park Authority/JBA Consulting)

A Governance Structure was agreed in April 2022 (monitoring year 2022/23) to support the authorities and partners involved in resolving this issue in order to progress the Local Plans and enable development to take place within the affected Water Resource Zone.

## Green Infrastructure and Nature Recovery

Crawley Borough Council attended the regular meetings of the following cross-boundary groups established to support green infrastructure and ecological networks, biodiversity net gain and local nature recovery:

- Gatwick Greenspace
- Sussex Local Nature Recovery Partnership Local Authority Network
- Sussex Biodiversity Record Centre Steering Group

Crawley Borough Council confirmed its interest in joining NatureSpace's Great Crested Newt District Licencing scheme for West Sussex, alongside Horsham District Council, Mid Sussex District Council, South Downs National Park and West Sussex County Council. This ensures a consistent approach is taken to the protected species across the wider area, and allows opportunities to be considered across boundaries if these are preferable and more effective.

#### 2022 - 2023

The following outputs were secured, and key milestones, reached during the 2022/23 monitoring year.

| Output  | Parties   | Date         |
|---|---|--------------|
| Agreed joint Local Authorities' Water<br>Neutrality Governance/Terms of Reference | <ul> <li>Crawley Borough Council</li> <li>Chichester District Council</li> <li>Horsham District Council</li> <li>Mid Sussex District Council</li> </ul> | 5 April 2022 |

| Output   | Parties   | Date             |
|--|---|------------------|
| Publication of Water Neutrality Study Part B:<br>In-Combination Assessment   | <ul> <li>South Downs National Park         Authority</li> <li>West Sussex County Council</li> <li>Natural England</li> <li>Environment Agency</li> <li>Southern Water</li> <li>Defra</li> <li>DLUHC</li> <li>Ofwat</li> <li>Crawley Borough Council</li> <li>Chichester District Council</li> <li>Horsham District Council</li> <li>JBA Consulting Ltd.</li> <li>Environment Agency</li> <li>Natural England</li> <li>Southern Water</li> </ul> | 26 April 2022    |
| Sussex Nature Partnership Joint Response to<br>Nature Recovery Green Paper   | Sussex Nature Partnership on<br>behalf of members   | 10 May 2022      |
| Sign off and Publication of Final Crawley<br>Transport Modelling Study   | <ul> <li>Crawley Borough Council</li> <li>West Sussex County Council</li> <li>National Highways<br/>Stantec Ltd.</li> </ul>   | 30 June 2022     |
| Submission of Request for Joint Local<br>Authorities PINs Advisory Meeting on Water<br>Neutrality to DLUHC – Briefing Note and<br>Appendices         | <ul> <li>Crawley Borough Council</li> <li>Chichester District Council</li> <li>Horsham District Council</li> <li>Mid Sussex District Council</li> <li>South Downs National Park<br/>Authority</li> </ul>  | 30 June 2022     |
| Circulation of Agenda and Papers for Joint<br>Local Authorities' PINs Advisory Water<br>Neutrality Meeting   | <ul> <li>Crawley Borough Council</li> <li>Chichester District Council</li> <li>Horsham District Council</li> <li>Mid Sussex District Council</li> <li>South Downs National Park<br/>Authority</li> </ul>  | 30 August 2022   |
| Sussex North Joint Local Authorities' PINs<br>Advisory Meeting: Water Neutrality   | <ul> <li>Planning Inspectorate</li> <li>Crawley Borough Council</li> <li>Chichester District Council</li> <li>Horsham District Council</li> <li>Mid Sussex District Council</li> <li>South Downs National Park<br/>Authority</li> <li>Natural England</li> <li>DLUHC</li> </ul>   | 6 September 2022 |
| Note of Joint Local Authorities PINs Advisory<br>Water Neutrality Meeting  | Planning Inspectorate to above attendees  | 8 September 2022 |
| Water Neutrality Part C: Water Neutrality<br>Strategy agreed by Local Authorities Chief<br>Executives at Water Neutrality Executive<br>Board Meeting | <ul> <li>Crawley Borough Council</li> <li>Chichester District Council</li> <li>Horsham District Council</li> <li>Mid Sussex District Council</li> </ul>   | 27 October 2022  |

| Output  | Parties  | Date             |
|---|--|------------------|
|   | <ul> <li>South Downs National Park<br/>Authority</li> <li>West Sussex County Council</li> <li>Natural England</li> </ul>   |                  |
|   | <ul><li>Environment Agency</li><li>Southern Water</li><li>Defra</li><li>DLUHC</li></ul>  |                  |
| Natural England Endorsement of Sussex North<br>Water Neutrality Mitigation Strategy                             | Natural England to above<br>Local Planning Authorities   | 24 November 2022 |
| Publication of Water Neutrality Study Part c:<br>Water Neutrality Strategy                                      | <ul> <li>Crawley Borough Council</li> <li>Chichester District Council</li> <li>Horsham District Council</li> <li>JBA Consulting Ltd.</li> <li>Environment Agency</li> </ul>  | 2 December 2022  |
|   | <ul> <li>Natural England</li> <li>Southern Water</li> <li>South Downs National Park<br/>Authority</li> <li>West Sussex County Council</li> <li>Mid Sussex District Council</li> </ul>  |                  |
| Southern Water WRMP24 & WRSE Draft Plan:<br>Submission of Joint Local Authority Responses                       | <ul> <li>Crawley Borough Council</li> <li>Chichester District Council</li> <li>Horsham District Council</li> <li>Mid Sussex District Council</li> <li>South Downs National Park<br/>Authority</li> </ul>   | 20 February 2023 |
| Water Neutrality Joint LA Project Manager starts  | West Sussex County Council     Crawley Borough Council     Chichester District Council     Horsham District Council     South Downs National Park     Authority  | 23 January 2023  |
| Circulation of Gatwick Diamond<br>Memorandum of Understanding for update<br>and consideration                   | <ul> <li>West Sussex County Council</li> <li>Crawley Borough Council</li> <li>Horsham District Council</li> <li>Epsom and Ewell Borough<br/>Council</li> <li>Mid Sussex District Council</li> <li>Mole Valley District Council</li> <li>Reigate and Banstead Borough<br/>Council</li> <li>Tandridge District Council</li> <li>Surrey County Council</li> <li>West Sussex County Council</li> </ul> | 24 January 2023  |
| Submission of CBC representation to<br>Chichester District Local Plan Regulation 19<br>Publication Consultation | Crawley Borough Council     Chichester District Council  | 17 March 2023    |
| Letter confirming CBC consent to NatureSpace<br>Partnership District Licence application                        | <ul><li>Crawley Borough Council</li><li>NatureSpace Partnership</li></ul>  | 24 March 2023    |

| Output   | Parties  | Date          |
|--|--|---------------|
| Submission by NatureSpace Partnership of<br>application for District Licence on behalf of<br>Horsham, Crawley, Mid Sussex, West Sussex<br>County and South Downs National Park<br>planning authorities | <ul> <li>NatureSpace Partnership</li> <li>Crawley Borough Council</li> <li>Horsham District Council</li> <li>Mid Sussex District Council</li> <li>South Downs National Park<br/>Authority</li> <li>West Sussex County Council</li> </ul> | 24 March 2023 |

The following outputs were secured, and key milestones, reached during the 2022/23 monitoring year, to date (31 July 2023).

| Output   | Parties   | Date          |
|--|---|---------------|
| Internal publication of initial Sussex North Offsetting Water Scheme (SNOWS) Stakeholder, Communication and Engagement Plan  | <ul> <li>Chichester District Council</li> <li>Crawley Borough Council</li> <li>Horsham District Council</li> <li>Mid Sussex District Council</li> <li>South Downs National Park<br/>Authority</li> <li>West Sussex County Council</li> </ul>  | 6 April 2023  |
| Formal Letter sent to all Neighbouring Authorities to clarify Crawley Borough's level of unmet needs and circulation of Unmet Needs Topic Paper and any existing Statements of Common Ground/request for updates/new Statements of Common Ground | <ul> <li>Crawley Borough Council</li> <li>Adur and Worthing Councils</li> <li>Arun District Council</li> <li>Brighton and Hove City         Council</li> <li>Chichester District Council</li> <li>Epsom &amp; Ewell Borough         Council</li> <li>Guildford Borough Council</li> <li>Horsham District Council</li> <li>Lewes and Eastbourne         Councils</li> <li>London Borough of Croydon         Council</li> <li>Mid Sussex District Council</li> <li>Mole Valley District Council</li> <li>Reigate and Banstead Borough         Council</li> <li>South Downs National Park         Authority</li> <li>Tandridge District Council</li> <li>Wealden District Council</li> </ul> | 14 April 2023 |
| Circulation of draft Duty to Cooperate<br>Statement for comment and factual<br>corrections   | <ul> <li>Prescribed Bodies (above Local Authorities and:</li> <li>Environment Agency</li> <li>Historic England</li> <li>National Highways</li> <li>Natural England</li> <li>Surrey County Council</li> </ul>  | 14 April 2023 |

| Output  | Parties   | Date          |
|---|---|---------------|
|   | West Sussex County Council  |               |
| Joint Sussex North Offsetting Water Scheme (SNOWS) Outline Business Case endorsed by the Local Authority Chief Executives at the meeting of the Executive Board | <ul> <li>Chichester District Council</li> <li>Crawley Borough Council</li> <li>Horsham District Council</li> <li>Mid Sussex District Council</li> <li>South Downs National Park<br/>Authority</li> <li>West Sussex County Council</li> <li>Natural England</li> <li>Environment Agency</li> <li>Southern Water</li> <li>DLUHC</li> <li>Defra</li> </ul> | 17 April 2023 |
| Publication of joint Water Neutrality Topic<br>Paper  | <ul> <li>Chichester District Council</li> <li>Crawley Borough Council</li> <li>Horsham District Council</li> </ul>  | 9 May 2023    |
| Publication of Crawley Western Link Road<br>Study Report  | <ul> <li>Crawley Borough Council</li> <li>West Sussex County Council</li> <li>Key Stakeholders:</li> <li>Horsham District Council</li> <li>Gatwick Airport Limited</li> <li>Environment Agency</li> <li>Homes England</li> </ul>  | 9 May 2023    |
| Commencement of Formal Public<br>Consultation on Crawley's Submission draft<br>Local Plan Review (Regulation 19: Publication)                                   | <ul><li>Crawley Borough Council</li><li>Publicly available</li></ul>  | 9 May 2023    |
| Signed Adur District Council, Worthing<br>Borough Council and Crawley Borough Council<br>Statement of Common Ground   | <ul><li>Adur District Council</li><li>Crawley Borough Council</li><li>Worthing Borough Council</li></ul>  | 26 May 2023   |
| Internal publication of updated Sussex North<br>Offsetting Water Scheme (SNOWS)<br>Stakeholder, Communication and Engagement<br>Plan                            | <ul> <li>Chichester District Council</li> <li>Crawley Borough Council</li> <li>Horsham District Council</li> <li>Mid Sussex District Council</li> <li>South Downs National Park<br/>Authority</li> <li>West Sussex County Council</li> </ul>  | 30 May 2023   |
| Circulation of Agenda and Papers for Joint<br>Local Authorities' PINs Advisory Water<br>Neutrality Meeting  | <ul> <li>Crawley Borough Council</li> <li>Chichester District Council</li> <li>Horsham District Council</li> <li>Mid Sussex District Council</li> <li>South Downs National Park<br/>Authority</li> <li>West Sussex County Council</li> <li>Planning Inspectorate</li> <li>Natural England<br/>Environment Agency</li> </ul>                             | 15 June 2023  |
| Formal Public Consultation on Crawley's<br>Submission draft Local Plan Review closed<br>(Regulation 19: Publication)  |   | 20 June 2023  |

| Output  | Parties  | Date         |
|---|--|--------------|
| Sussex North Joint Local Authorities' PINs<br>Advisory Meeting: Water Neutrality                | <ul> <li>Planning Inspectorate</li> <li>Crawley Borough Council</li> <li>Chichester District Council</li> <li>Horsham District Council</li> <li>Mid Sussex District Council</li> <li>South Downs National Park<br/>Authority</li> <li>West Sussex County Council</li> <li>Natural England</li> <li>Environment Agency</li> </ul>                               | 21 June 2023 |
| Note of Joint Local Authorities PINs Advisory<br>Water Neutrality Meeting                       | <ul> <li>Planning Inspectorate to<br/>above attendees</li> </ul>   | 21 July 2023 |
| Shared draft Crawley Borough Council and<br>National Highways Statement of Common<br>Ground     | <ul><li>Crawley Borough Council</li><li>National Highways</li><li>West Sussex County Council</li></ul>   | 24 July 2023 |
| Signed Northern West Sussex Statement of Common Ground  | <ul> <li>Crawley Borough Council</li> <li>Horsham District Council</li> <li>Mid Sussex District Council</li> <li>West Sussex County Council</li> </ul>   | 24 July 2023 |
| Signed Northern West Sussex Housing Needs<br>Statement of Common Ground                         | <ul> <li>Crawley Borough Council</li> <li>Horsham District Council</li> <li>Mid Sussex District Council</li> </ul>   | 24 July 2023 |
| Signed Horsham District Council and Crawley<br>Borough Council Statement of Common<br>Ground    | <ul><li>Crawley Borough Council</li><li>Horsham District Council</li></ul>   | 25 July 2023 |
| Signed Water Neutrality Statement of Common Ground  | <ul> <li>Crawley Borough Council</li> <li>Chichester District Council</li> <li>Horsham District Council</li> <li>Mid Sussex District Council</li> <li>South Downs National Park<br/>Authority</li> <li>West Sussex County Council<br/>Endorsed by:         <ul> <li>Natural England</li> <li>Environment Agency</li> <li>Southern Water</li> </ul> </li> </ul> | 25 July 2023 |
| Signed Mid Sussex District Council and<br>Crawley Borough Council Statement of<br>Common Ground | <ul><li>Crawley Borough Council</li><li>Mid Sussex District Council</li></ul>  | 27 July 2023 |
| Update Duty to Cooperate Statement<br>Published   | <ul><li>Crawley Borough Council</li><li>Publicly available</li></ul>   | 31 July 2023 |

### Appendix E: Northern West Sussex Housing Market Area Combined Housing Trajectories 2015 – 2030

| Adopted Plan            | Housing T | rajectorie | s          |        |                              |        |        |        |        |        |        |        |        |        |        |        |
|-------------------------|-----------|------------|------------|--------|------------------------------|--------|--------|--------|--------|--------|--------|--------|--------|--------|--------|--------|
| CBLP Plan Year          | 1         | 2          | 3          | 4      | 5                            | 6      | 7      | 8      | 9      | 10     | 11     | 12     | 13     | 14     | 15     |        |
| Annual Year             | 15/ 16    | 16/17      | 17/ 18     | 18/ 19 | 19/20                        | 20/ 21 | 21/ 22 | 22/ 23 | 23/ 24 | 24/ 25 | 25/ 26 | 26/27  | 27/ 28 | 28/ 29 | 29/ 30 |        |
| Crawley                 | 389       | 724        | 870        | 455    | 389                          | 379    | 301    | 310    | 338    | 337    | 248    | 208    | 55     | 55     | 55     | 5113   |
| Horsham                 | 1,201     | 1,139      | 1,277      | 994    | 821                          | 798    | 892    | 869    | 815    | 953    | 621    | 600    | 580    | 480    | 400    | 12440  |
| Mid Sussex              | 876       | 876        | 876        | 876    | 876                          | 876    | 876    | 876    | 876    | 1,090  | 1,090  | 1,090  | 1,090  | 1,090  | 1,090  | 14424  |
| NWS HMA<br>Total        | 2,466     | 2,739      | 3,023      | 2,325  | 2,086                        | 2,053  | 2,069  | 2,055  | 2,029  | 2,380  | 1,959  | 1,898  | 1,725  | 1,625  | 1,545  | 31,977 |
| Cumulative<br>HMA Total | 2,466     | 5,205      | 8,228      | 10,553 | 12,639                       | 14,692 | 16,761 | 18,816 | 20,845 | 23,225 | 25,184 | 27,082 | 28,807 | 30,432 | 31,977 |        |
|                         | Actu      | al Net Ho  | using Deli | very   | Current Housing Trajectories |        |        |        |        |        |        |        |        |        |        |        |
| CBLP Plan Year          | 1         | 2          | 3          | 4      | 5                            | 6      | 7      | 8      | 9      | 10     | 11     | 12     | 13     | 14     | 15     |        |
| Annual Year             | 15/ 16    | 16/ 17     | 17/ 18     | 18/ 19 | 19/20                        | 20/ 21 | 21/ 22 | 22/ 23 | 23/ 24 | 24/ 25 | 25/ 26 | 26/ 27 | 27/ 28 | 28/ 29 | 29/ 30 |        |
| Crawley                 | 541       | 596        | 369        | 512    | 404                          | 740    | 220    | 437    | 453    | 295    | 582    | 952    | 696    | 509    | 400    | 7,706  |
| Horsham                 | 1,201     | 795        | 1,125      | 1,368  | 955                          | 710    | 605    | 1,034  | 1,311  | 1,444  | 792    | 753    | 465    | 445    | 389    | 13,392 |
| Mid Sussex              | 868       | 912        | 843        | 661    | 1,027                        | 1,027  | 1,200  | 1,628  | 1,628  | 1,023  | 1,023  | 1,023  | 1,023  | 1,023  | 654    | 15,563 |
| NWS HMA                 | 2.640     | 2 202      | 2,337      | 2,541  | 2,386                        | 2,477  | 2,025  | 3,099  | 3,392  | 2,762  | 2,397  | 2,728  | 2,184  | 1,977  | 1,443  | 36,661 |
| Total                   | 2,610     | 2,303      | 2,337      | 2,311  | 2,000                        | ,      |        |        |        |        |        |        |        |        |        |        |

## Appendix F: Summary of Joint Evidence Base Documents

| Document   | Joint Authorities   | Study Scope  |
|--|---|--|
| West of Bewbush Joint Area<br>Action Plan (July 2009)<br>Crawley Borough Council<br>and Horsham District Council   | Crawley, Horsham  | Adopted Area Action Plan Development Plan Document for strategic neighbourhood development adjacent to Crawley within Horsham District.                                  |
| Northern West Sussex<br>Strategic Housing Market<br>Area (November 2019) Iceni   | Crawley and Horsham   | Housing Market & Housing<br>Needs  |
| Economic Growth<br>Assessment (January 2020)<br>Lichfields   | Crawley, Mid Sussex,<br>Horsham   | Employment Land requirement  |
| Eco-Serv GIS Report (2019)   | Crawley and Horsham   | Green Infrastructure Ecological<br>Services  |
| Gatwick Sub-Region Water<br>Cycle Study (August 2020)  | Crawley, Mid Sussex,<br>Horsham, Reigate and<br>Banstead  | Water Resource Update.   |
| Strategic Flood Risk<br>Assessment (September<br>2020)   | Crawley and Horsham   | SFRA for the Crawley and Upper Mole Catchment.   |
| Local Plan Transport Study<br>(June 2022)  | Crawley Borough<br>Council, West Sussex<br>County Council   | Transport Modelling impact of<br>Crawley Local Plan on strategic<br>and local highway network  |
| Sussex North Water<br>Neutrality Study:<br>Part A – Individual Local<br>Authority Areas Assessment<br>(July 2021)<br>Part B – In-combination<br>Assessment (April 2022)<br>Part C – Water Neutrality<br>Strategy (November 2022) | Crawley, Horsham<br>and Chichester<br>Councils  | Water Neutrality Strategy agreed<br>by Local Authorities Chief<br>Executives and endorsed by<br>Natural England.<br>Work ongoing on Offsetting<br>Implementation Scheme. |
| Crawley Western Link Road:<br>Northern Section Study<br>Refined Area of Search<br>(2023)   | Crawley Borough Council, West Sussex County Council Key Stakeholders: Horsham District Council, Gatwick Airport Limited, Environment Agency and Homes England | To consider options for a refined area of search for the northern section of a Crawley Western Multi-Modal Transport Link Corridor.                                      |

# Appendix G: Responses from Neighbouring Authorities, Prescribed Bodies and Statutory Consultees to Local Plan Consultations

#### Contents

| i.  | Early Engagement Consultation (15 July – 16 September 2019)  | 3    |
|-----|--|------|
|     | Department for Education                                     | 3    |
|     | Environment Agency   | 9    |
|     | High Weald AONB Unit   | . 20 |
|     | Historic England   | . 21 |
|     | Horsham District Council                                     | . 27 |
|     | Mid Sussex District Council                                  | . 32 |
|     | Mole Valley District Council                                 | . 35 |
|     | National Grid  | . 38 |
|     | Natural England  | . 39 |
|     | Network Rail   | . 46 |
|     | NHS Property Services  | . 46 |
|     | Reigate & Banstead Borough Council                           | . 49 |
|     | Rusper Parish Council  | . 55 |
|     | Southern Water   | . 56 |
|     | Sport England  | . 59 |
|     | Surrey County Council  | . 63 |
|     | Thames Water   | . 66 |
|     | West Sussex County Council                                   | . 73 |
| ii. | Initial Publication Consultation (20 January – 2 March 2020) | . 85 |
|     | Arun District Council  | . 85 |
|     | Crawley CCG  | . 86 |
|     | Department of Education                                      | . 87 |
|     | Environment Agency   | . 93 |
|     | Highways England   | . 97 |
|     | Historic England   | . 99 |
|     | Horsham District Council                                     | 101  |
|     | Mid Sussex District Council                                  | 106  |
|     | Mole Valley District Council                                 | 110  |
|     | Natural England  | 115  |
|     | Reigate & Banstead Borough Council                           | 116  |
|     | Sport England  | 124  |
|     | Southern Water   | 124  |
|     | Surrey County Council  | 125  |

|     | Tandridge District Council  | 125 |
|-----|---|-----|
|     | Thames Water Utilities Limited                                    | 126 |
|     | Waverley Borough Council  | 129 |
|     | West Sussex County Council  | 130 |
| iii | . Additional Publication Consultation (20 January – 2 March 2020) | 133 |
|     | Highways England  | 133 |
|     | Horley Town Council   | 133 |
|     | Horsham District Council  | 134 |
|     | Mid Sussex District Council                                       | 139 |
|     | Natural England   | 142 |
|     | Reigate and Banstead Council                                      | 149 |
|     | Rusper Parish Council   | 152 |
|     | Waverley Borough Council  | 154 |
|     | West Sussex County Council  | 154 |
|     | WSCC Property and Assets  | 159 |
| iν  | . Further Publication Consultation (9 May – 20 June 2023)         | 167 |
|     | Chichester District Council                                       | 167 |
|     | Environment Agency  | 169 |
|     | Historic England  | 172 |
|     | Horley Town Council   | 172 |
|     | Horsham District Council  | 174 |
|     | Mid Sussex District Council                                       | 181 |
|     | National Highways   | 184 |
|     | Natural England   | 196 |
|     | Network Rail  | 204 |
|     | NHS Sussex ICB  | 205 |
|     | Reigate & Banstead Borough Council                                | 206 |
|     | Slaugham Parish Council   | 208 |
|     | Sport England   | 208 |
|     | Surrey County Council   | 209 |
|     | Thames Water Utilities Limited                                    | 210 |
|     | Wealden District Council  | 215 |
|     | West Sussex County Council  | 218 |

## i. Early Engagement Consultation (15 July – 16 September 2019)

| Representor/<br>Representation<br>Reference | Name/<br>Organisation    | Policy/<br>Para/ Page<br>No. | Comments  | CBC Response  |  |  |  |  |  |
|---|--------------------------|------------------------------|---|---|--|--|--|--|--|
| Department                                  | Department for Education |                              |   |   |  |  |  |  |  |
| REP157/531                                  | Department for Education |                              | Consultation under Regulation 18 of Town and Country Planning (Local Planning) (England) Regulations 2012 Submission of the Department for Education  1. The Department for Education (DfE) welcomes the opportunity to contribute to the development of planning policy at the local level.  2. Under the provisions of the Education Act 2011 and the Academies Act 2010, all new state schools are now academies/free schools and DfE is the delivery body for many of these, rather than local education authorities. However, local education authorities still retain the statutory responsibility to ensure sufficient school places, including those at sixth form, and have a key role in securing contributions from development to new education infrastructure. In this context, we aim to work closely with local authority education departments and planning authorities to meet the demand for new school places and new schools. We have published guidance on education provision in garden communities and securing developer contributions for education, at https://www.gov.uk/government/publications/delivering-schools-to-supporthousing-growth. You will also be aware of the corresponding additions to Planning Practice Guidance on planning obligations, viability and safe and healthy communities.  3. We would like to offer the following comments in response to the above consultation document.  General Comments  4. DfE notes that the draft Local Plan anticipates an annual housing target of 451 dwellings per year until 2024/25 and then 255 dwellings per year until the end of the plan period in 2035. This will place additional pressure on social infrastructure such as education facilities. The Local Plan will need to be 'positively prepared' to meet the objectively assessed development needs and infrastructure requirements.  5. Please note that there are two routes available for establishing a new school. Firstly, a local authority may seek proposals from new school | Policy IN1 has been amended to refer specifically to seeking planning obligations towards specific Education schemes related to development. The Planning Obligations Annex sets out approaches for pursuing these contributions. The Borough Council welcomes the support of the DfE and WSCC in identifying and costing appropriate schemes to secure this funding to help meet the demand for new school places.  Policy H1 Housing Delivery Trajectory has been amended, with 500 dpa now anticipated 2020-25; 440 dpa 2025-30; and 117 dpa 2030-35.  The Adopted Local Plan Infrastructure Plan established that additional secondary school capacity was required, and that it could be met through the expansion of existing secondary schools within the borough. However, since then a school promoter secured funding for a new school in Crawley and instead of extensions, therefore, site options for a new secondary school in Crawley have been exhaustively considered by CBC, WSCC, LocatED and the DfE over the past two years. Given the constrained land supply in the borough, no site has been found to be appropriate to all parties. The Local Plan does not, therefore, propose specific allocations for educational uses, but Policy IN2 has been amended to state that schools may be an acceptable alternative use on sites allocated |  |  |  |  |  |

| Representor/<br>Representation<br>Reference | Name/<br>Organisation | Policy/<br>Para/ Page<br>No. | Comments   | CBC Response  |
|---|-----------------------|------------------------------|--|---|
|   |                       |                              | proposers (academy trusts) to establish a free school, after which the Regional Schools Commissioner will select the successful trust. Under this 'local authority presumption route' the local authority is responsible for finding the site, providing the capital and managing the build process. Secondly, school proposers can apply directly to DfE during an application round or 'wave' to set up a free school. The local authority is less involved in this route but may support groups in pre-opening and/or provide a site. Either of these routes can be used to deliver schools on land that has been provided as a developer contribution. DfE has published further general information on opening free schools1 as well as specifically in relation to opening free schools in garden communities.  6. The National Planning Policy Framework (NPPF) advises that local planning authorities (LPAs) should take a proactive, positive and collaborative approach to ensuring that a sufficient choice of school places is available to meet the needs of communities and that LPAs should give great weight to the need to create, expand or alter schools to widen choice in education (para 94).  7. In order to comply with this national policy, the Local Plan should safeguard land for the provision of new schools and school expansions where appropriate. When new schools are developed, local authorities should also seek to safeguard land for any future expansion of new schools where demand indicates this might be necessary, in accordance with Planning Practice Guidance and DfE guidance on securing developer contributions for education.  8. Crawley Borough Council should also have regard to the Joint Policy Statement from the Secretary of State for Communities and Local Government and the Secretary of State for Education on Planning for Schools Development4 (2011) which sets out the government's commitment to support the development of state-funded schools and their delivery through the planning system.  9. In light of the above and the Duty to Cooperate | for uses including housing, subject to relevant requirements being met. Education is one of the strategic matters identified in the Statement of Common Ground being prepared through the Duty to Cooperate, and Policy H3g states criteria necessary for development of urban extensions adjacent to Crawley to be supported, including if the development helps meet unmet needs of Crawley, including for Education. |

| Representor/<br>Representation<br>Reference | Name/<br>Organisation       | Policy/<br>Para/ Page<br>No. | Comments  | CBC Response   |
|---|-----------------------------|------------------------------|---|--|
|   |                             |                              | places. Please add DfE to your list of relevant organisations with which you engage in preparation of the plan.  10. Where there is significant cross-boundary movement of school pupils between a borough and adjoining areas, DfE recommends that the Council covers this matter and progress in cooperating to address it as part of its Statement of Common Ground. This should be regularly updated during the plan-making process to reflect emerging agreements between participating authorities and the Council's own plan-making progress.  |  |
| REP157/532                                  | Department for Education    | Para. 1.20 –<br>1.21         | <ul> <li>11. DfE welcomes reference within the plan's vision to the role of education provision in creating stronger communities. Paragraph 1.20 refers to collaboration between Crawley Borough Council and other authorities and infrastructure providers to meet forecast demands. You will be aware of two live free school projects in Crawley, being delivered directly by DfE through the 'wave' approval route explained above in paragraph 5, rather than West Sussex County Council. These projects include:</li> <li>Gatwick Free School – which is open on a site at 23 Gatwick Road and in the process of securing permanent planning permission; and</li> <li>Forge Wood High School – which does not yet have an identified site.</li> <li>12. Due to these projects, it would be helpful to include DfE in your discussions about infrastructure provision, involving us in the position statements the plan refers to in paragraph 1.21. There should be collaborative working between DfE, Crawley Borough Council and West Sussex County Council on education provision to meet the needs of the borough.</li> </ul> | The DfE's continued engagement with WSCC and CBC is welcomed.  |
| REP157/533                                  | Department<br>for Education | Para. 2.21                   | 13. Paragraph 2.21 of the draft Local Plan recognises the unusual population profile in Crawley, with around two thirds of the population under the age of 45 and forecast demographic change leading to increased demand for educational facilities. However, there are no proposals in the plan to allocate sites for education, and the draft Infrastructure Delivery Plan (IDP) provides very little detail on school provision to meet demand from anticipated housing growth. The lack of detail on school provision in the current Local Plan is one of the reasons  | The Adopted Local Plan Infrastructure Plan established that additional secondary school capacity was required, and that it could be met through the expansion of existing secondary schools within the borough. However, since then a school promoter secured funding for a new school in Crawley and instead of extensions, therefore, site options for a new secondary school in Crawley have been |

| Representor/<br>Representation | Name/        | Policy/           | Comments   | CBC Response  |
|--------------------------------|--------------|-------------------|--|---|
| Reference                      | Organisation | Para/ Page<br>No. |  |   |
|                                |              |                   | why it has been difficult to successfully progress schemes for new education provision in the Crawley area.  14. For the plan to be effective and positively prepared, the IDP should identify which developments the planned school provision will serve (including cumulative or windfall developments where appropriate), the costs of provision, the predicted timescales in line with the housing trajectory, and the funding sources for each identified education project. The IDP should be prepared in conjunction with an updated viability assessment to ensure that realistic education costs are factored into any decisions about the amount and type of developer contributions that will be required.  15. Viability assessment should inform options analysis and site selection, with site typologies reflecting the type and size of developments that are envisaged in the borough. This enables an informed judgement about which developments would be able to deliver the range of infrastructure required, including schools, leading to policy requirements that are fair, realistic and evidence-based. In accordance with Planning Practice Guidance, there should be an initial assumption that applicable developments will provide both land and funding for the construction of new schools. The total cumulative cost of complying with all relevant policies should not undermine deliverability of the plan, so it is important that anticipated education needs and costs of provision are incorporated at the outset, to inform local decisions about site selection and infrastructure priorities.  16. Site allocations (for standalone school sites or schools within housing developments) should also seek to clarify requirements for the delivery of new schools, including when they should be delivered to support housing growth, the minimum site area required, any preferred site characteristics, and any requirements for safeguarding additional land for future expansion of schools where need and demand indicate this might be necessary.  17. While it is important t | exhaustively considered by CBC, WSCC, LocatED and the DfE over the past two years. Given the constrained land supply in the borough, no site has been found to be appropriate to all parties. The Local Plan does not, therefore, propose specific allocations for educational uses, but Policy IN2 has been amended to state that schools may be an acceptable alternative use on sites allocated for uses including housing, subject to relevant requirements being met.  Policy IN1 has been amended to refer specifically to seeking planning obligations towards specific Education schemes related to development. The Planning Obligations Annex sets out approaches for pursuing these contributions. The Borough Council welcomes the support of the DfE and WSCC in identifying and costing appropriate schemes to secure this funding to help meet the demand for new school places.  The Viability Assessment for the Local Plan, which will include assessment of all the Plan policies, and the Community infrastructure Levy, will take account of required contributions for education. |

| Representor/<br>Representation<br>Reference | Name/<br>Organisation       | Policy/<br>Para/ Page<br>No. | Comments  | CBC Response  |
|---|-----------------------------|------------------------------|---|---|
|   |                             |                              | <ul> <li>specific requirements for developer contributions to increasing capacity of existing schools and the provision of new schools for any particular site will be confirmed at application stage to ensure the latest data on identified need informs delivery; and that</li> <li>requirements to deliver schools on some sites could change in future if it were demonstrated and agreed that the site had become surplus to requirements, and is therefore no longer required for school use.</li> </ul>   |   |
| REP157/534                                  | Department<br>for Education | Page 83                      | 18. With regard to the consultation questions on key infrastructure priorities and whether any community facilities are missing or need improvement (page 83), DfE recommends that the next version of the Local Plan make reference to the provision of new schools on suitable sites when required, with a key priority that the provision of infrastructure should be in step with housing development, making appropriate use of developer contributions.   | See comments below regarding proposed amendment to Policy IN1.  |
| REP157/535                                  | Department for Education    | Policy IN1                   | 19. With regard to the consultation questions for draft Policy IN1 (Infrastructure Provision), asking whether the proposed approach is appropriate, justified and consistent with the Community Infrastructure Levy (CIL) Regulations, DfE advises that the approach is reviewed following the introduction of the revised CIL Regulations on 1st September 2019. The CIL Charging Schedule should be reviewed alongside the Local Plan review, giving consideration to new Planning Practice Guidance on viability, CIL and planning obligations as well as the new CIL Regulations which remove the pooling limitation on planning obligations and allow both CIL and Section 106 funding to be used for the same item of infrastructure. These considerations are fundamental to your assessment of the deliverability of the plan, including the size of any infrastructure funding gap and how developer contributions should be secured. All phases and types of education should be considered, including the need for special educational needs provision, with needs and plans for provision set out in the plan.  20. We note the statement in the IDP that provision of schools will form part of the calculation of CIL and additional funding sources will need to be considered. In | Policy IN1 has been amended to refer specifically to seeking planning obligations towards specific Education schemes related to development. The Planning Obligations Annex sets out approaches for pursuing these contributions. |

| Representor/<br>Representation<br>Reference | Name/<br>Organisation       | Policy/<br>Para/ Page<br>No. | Comments  | CBC Response  |
|---|-----------------------------|------------------------------|---|---|
|   |                             |                              | light of the removal of the Section 106 pooling restriction and increased flexibility in how CIL and Section 106 funds are used, we recommend that the Council revisit this matter and consider using Section 106 planning obligations for the provision of new schools and school expansions in all cases where the development will give rise to a need for new school places and there is insufficient capacity in applicable schools to meet that need. It is important to consider the size of any CIL funding gap and whether there will be sufficient CIL funds available to cover the cost of these school places. If CIL will be insufficient or unavailable at the point of need, it would be preferable to seek developer contributions through a planning obligation, to mitigate the direct impacts of development.  21. As recommended above, construction costs and land requirements should be incorporated in the viability assessment to ensure that any barriers to delivery are identified early, to inform the Council's planning and prioritisation of infrastructure delivery. Government 'basic need' grant for the creation of new school places does not include funding for land acquisition. Therefore, it is particularly important that education land required within large development sites is provided at no cost to the local authority wherever possible, and pooled developer contributions (Section 106 and/or CIL) are secured for the purchase of standalone sites for new schools. We request that you consider carefully the appropriate balance of CIL and Section 106 funding for education, to ensure that new schools and school expansions can be delivered when they are needed, in step with housing development. Our guidance on securing developer contributions for education provides further advice on the types of education need that should be |   |
| REP157/536                                  | Department<br>for Education | Policy IN2                   | considered, and how to calculate the costs of provision.  22. DfE supports the sustainability objectives of draft Policy IN2 (New Infrastructure Provision). As explained above, DfE recommends that sites for schools are allocated in the plan, but in the absence of specific allocations the plan should at least recognise that essential community infrastructure such as schools may be considered an acceptable alternative use to other allocated uses, provided the location is proven to be environmentally sustainable and suitable to meet the needs of the community served. This is important in view of the land availability   | Site options for a new secondary school in Crawley have been exhaustively considered by CBC, WSCC, LocatED and the DfE over the past two years and no site has been found to be appropriate to all parties. The Local Plan does not, therefore, propose specific allocations for educational uses, but Policy IN2 has been amended to give effect to this |

| Representor/<br>Representation<br>Reference | Name/<br>Organisation       | Policy/<br>Para/ Page<br>No. | Comments   | CBC Response   |
|---|-----------------------------|------------------------------|--|--|
| REP157/537                                  | Department<br>for Education |                              | constraints in the borough and the importance of providing infrastructure for existing and new communities. It would also align with the "great weight" placed on the provision of school places in the NPPF. Making this clear in the plan would simplify the decision-making process when planning applications are considered. DfE requests this clarification in answer to the consultation question on page 85, asking whether the wording needs futher clarification in the policy or elsewhere.  23. While there appears to be an intention to roll forward existing allocations from the adopted Local Plan, the Council should consider afresh the need for education facilities and the mechanisms for delivery, taking account of the latest Planning Practice Guidance and DfE guidance on securing developer contributions for education. As noted above, the absence of detail on education provision in the current Local Plan has been an issue for school delivery in the Crawley area.  24. Whether in addition to or in replacement of the IDP, the Council should set out education infrastructure requirements for the plan period within an Infrastructure Funding Statement. Where additional need for school places will be generated by housing growth, the statement should identify the anticipated CIL and Section 106 funding towards this infrastructure. The statement should be reviewed annually to report on the amount of funding received via developer contributions and how it | suggestion: i.e. stating that schools may be an acceptable alternative use on sites allocated for uses including housing, subject to relevant requirements being met.  The Infrastructure Plan has been updated to reflect further findings and feedback from the Regulation 18 consultation.  The IFS and its contents are described in the updated CIL Regulations and it is understood it will take the form of a data standard to be set |
|   |                             |                              | the amount of funding received via developer contributions and how it has been used, providing transparency to all stakeholders.  25. DfE would be particularly interested in responding to any update to the IDP/Infrastructure Funding Statement, viability assessment or other evidence relevant to education which may be used to inform local planning policies and CIL charging schedules. As such, please add DfE to the database for future consultations on relevant plans and proposals.   | will take the form of a data standard to be set out by MHCLG.  Noted.  |
| Environmen                                  |                             |                              |  |  |
| REP196/806                                  | Environment<br>Agency       |                              | Thank you for consulting us on the above. We have the following comments to make.  FLOOD RISK  Draft Local Plan  The commentary in the draft Local Plan highlights that due to the constraints that are present within the Borough and the housing requirement to meet predicted demand, there is likely to be a need for  | The council agrees flooding and drainage are cross boundary issues to be addressed as part of the duty to cooperate. The council is working with Horsham District Council to update the Strategic Flood Risk Assessment for the upper River Mole catchment. This work is being undertaken in   |

| Representor/<br>Representation<br>Reference | Name/<br>Organisation | Policy/<br>Para/ Page<br>No. | Comments   | CBC Response  |
|---|-----------------------|------------------------------|--|---|
|   |                       |                              | Crawley to work strategically with adjacent Local Authorities to assist in reducing the unmet housing gap. It is essential that Crawley works closely with adjacent Local Authorities in order to strategically manage flood risk. Watercourses cross over Authority boundaries, flood risk should be considered on a catchment basis as development in one area can have impacts elsewhere. Planning Policy requires development to demonstrate and ensure that flood risk can be managed on site for the lifetime of the development, without increasing the risk to flooding elsewhere.  The Strategic Flood Risk Assessment (SFRA) for the Crawley Borough area is referenced within the Supporting Guidance Documents. The Council may wish to consider whether the SFRA is up to date, and reflects the most recent flood risk information. The Environment Agency has recently undertaken a project to update the flood risk mapping for the Upper Mole area, which Crawley Borough is located within. The latest and most up to date flood risk mapping should be utilised as part of the development of the draft Local Plan. We also new guidance on Strategic Flood Risk Assessments. | consultation with the Environment Agency. Policy H3g (urban extensions) (sub para. iii) identifies flooding and drainage as one criteria which the council will use in engaging with adjacent authorities, developers and other stakeholders.   |
| REP196/813                                  | Environment<br>Agency | Local Plan<br>Map            | Draft Local Plan Map No comments.  |   |
| REP196/815                                  | Environment<br>Agency | Consultation<br>Statement    | Draft Consultation Statement Below para 1.6 - Only Southern Water is identified as a key stakeholder. Thames Water provides the sewerage provision (see Draft Infrastructure Plan p7). SES Water and South East Water supply water to small parts of the area (as described in the Draft Infrastructure Plan).   | Noted. Crawley Borough Council has jointly commissioned an updated Water Cycle Study, working with Horsham District Council, Mid Sussex District Council and Reigate & Banstead Borough Council. This work is being supported and informed by a wider stakeholder group that includes the Environment Agency, Natural England, Southern Water, Thames Water, South East Water and Sutton & East Surrey Water. |
| REP196/819                                  | Environment<br>Agency | Consultation<br>Statement    | Consultation Statement, July 2019 Page 3 - The table does not mention Thames Water as having been consulted. This is one partner that would have direct impacts on maintaining and / or improving water quality so they should have been consulted.  | Noted. To confirm, Thames Water has been consulted on the Local Plan and has provided feedback at the Regulation 18 stage and in relation to the draft Infrastructure Plan.   |

| Representor/   | Name/        | Policy/      | Comments  | CBC Response  |
|----------------|--------------|--------------|---|---|
| Representation | Organisation | Para/ Page   |   | -   |
| Reference      |              | No.          |   |   |
| REP196/817     | Environment  | Policies SD1 | INTEGRATED ENVIRONMENTAL PLANNING   | Agree: new bullet included in para. 1.26                              |
|                | Agency       |              | Draft Local Plan  | relating to water resources.  |
|                |              |              | Page 13, 1.26 - The strategic issues relating to the future development   | Comments in relation to water stress                                  |
|                |              |              | of Crawley do not include water resources. Considering that the South   | references in paras. 2.33-2.35 noted.                                 |
|                |              |              | East is an area that is susceptible to water stress, which has been   | Para. 2.35 has been amended to include                                |
|                |              |              | acknowledged in the Local Plan (refer to comment 2 below),<br>consideration should be given to including water resources as a | comments made in relation to water quality and sewage infrastructure. |
|                |              |              | strategic issue.  | It is considered that the Strategic Policy SD1 is                     |
|                |              |              | Page 24, 2.33 -2.35 – This section deals with Environmental   | overarching and covers all requirements which                         |
|                |              |              | Sustainability, which highlights that the borough has been identified as  | are provided in more detail in the Plan. In                           |
|                |              |              | an area of serious water stress. Page 178, 14.5 reinforces the point of   | relation to water quality, this is picked up by                       |
|                |              |              | water stress. The consequences of water stress are dealt with to some   | SD1(4): Protects, enhances and creates                                |
|                |              |              | extent in the Local Plan, but dealing with water stress has not been  | opportunities for Crawley's unique Green                              |
|                |              |              | consistent in all sections of the Local Plan.   | Infrastructure and SD1(7). Policy GI1 applies to                      |
|                |              |              | Page 24, 2.33 - 2.25 – This section deals with water stress, but does not   | Crawley's waterway (para. 13.7). Additional                           |
|                |              |              | mention water quality. In a high density, growing urban area, water   | reference has now been included to waterways                          |
|                |              |              | resources and water quality should both be addressed. As more water   | and water bodies in the list set out in                               |
|                |              |              | is required, less is available for ecosystems, more wastewater is   | para.13.15. Furthermore, clarity will be                              |
|                |              |              | produced, which may ultimately affect the aquatic environment. Another  | provided in the definition of Green                                   |
|                |              |              | point that should possibly be included in the section of environmental  | Infrastructure in the glossary to it applying                         |
|                |              |              | sustainability is the risk of stress on sewage infrastructure as the  | equally to the "blue" infrastructure.                                 |
|                |              |              | population grows. This may lead to negative impacts on water quality.   | Comment relating to developments setting out                          |
|                |              |              | Page 27, Strategic Policy SD1 – Although this policy is directed at   | how they address the requirements of Policy                           |
|                |              |              | Sustainable Development, there is no reference to water resources /   | SD1 is anticipated to be met by the                                   |
|                |              |              | water quality. As water quality is closely related to water use, which in   | applications' Design and Access/Planning                              |
|                |              |              | turn is an important part of sustainable development, consider including  | Statement.  |
|                |              |              | an additional strategic objective to help meet SD1 that is directed at  | In respect of para. 8.5 this is an overarching                        |
|                |              |              | water resources and water quality. For example, no development should   | paragraph covering all infrastructure needs of                        |
|                |              |              | impact negatively on the quality or status of water bodies.   | Crawley. This includes reference to "utility"                         |
|                |              |              | To further strengthen Strategic Policy SD1, consider including that   | facilities, and this is further clarified in para. 8.7                |
|                |              |              | major developments (or all developments) should set out how they  | which makes clear reference to waste water                            |
|                |              |              | address the requirements of the policy, which would be in line with a   | treatment. It is considered that the                                  |
|                |              |              | similar approach within Strategic Policy SD2.   | Infrastructure Plan (in liaison with the waste                        |
|                |              |              | Page 83, 8.5 – The key issues on infrastructure provision rightly state   | water infrastructure providers) will highlight                        |
|                |              |              | that a critical point may soon be reached whereby a new (or upgraded)   | necessary works and impacts. This is a                                |
|                |              |              | sewage treatment works may be needed. This shows that sewerage  | requirement for the providers in consultation                         |
|                |              |              | infrastructure is, or may soon be, under stress, which could negatively   | with the EA. It is anticipated this will be                           |

| Representor/<br>Representation<br>Reference | Name/<br>Organisation | Policy/<br>Para/ Page<br>No. | Comments   | CBC Response  |
|---|-----------------------|------------------------------|--|---|
|   |                       |                              | affect water quality. The Local Plan could be improved by linking water stress to the risk of deteriorating water quality, especially with sewerage infrastructure operating at near capacity and the risk this places on water quality in the event of failing sewerage infrastructure.  Page 84 – "Where appropriate and in line with the CIL Regulations, Section 106 agreements will address site specific issues". Considering the threat to water quality from the growing population and large developments, it may be beneficial to include water quality monitoring in section 106 agreements to ensure no deterioration of the status of water bodies, especially with large developments.  Page 186, The section on Tackling Water Stress should reference the need to protect against deteriorating water quality.  Page 206 - Appendix A: Sustainability Objectives have no direct reference to water resources or quality, even though water is an important aspect of sustainability. | assessed as part of the update of the Water Cycle Study.  With regards to the CIL and S106 requirements, this will be explored further through the Planning Obligations Annex and paragraph 8.9 in relation to enforcement and monitoring.  Reference has now been included in the Policy to clarify that minimising "its impact on water resources" includes protecting against deteriorating water quality.  Water resources and quality, in relation to water stress are captured in the Sustainability Objectives under:  Sustainability Objective 2. To adapt to the effects of climate change, by reducing the negative consequences of changes in the climate on people and the environment, or by achieving a positive outcome from the effects of climate change;  SO6: To conserve and enhance the biodiversity habitats, key landscape features, fauna and flora within the borough; and  SO8: To ensure the provision of sufficient infrastructure to meet the requirements of the borough. |
| REP196/807                                  | Environment<br>Agency | Policies IN1<br>& IN2        | Infrastructure Provision - Section 8 The demand for new housing in the Borough is likely to result in significant built development during the lifetime of this Plan. Flood risk from all sources should be fully assessed any successfully managed as part of any further and future development. This may require the construction of infrastructure to assist in successfully managing that risk, this should be taken into account as part of considerations on this aspect for the Borough as part of the Local Plan process. This will require Crawley Borough Council to work alongside other Risk  | Noted. IN1 includes reference to the provision of infrastructure which is outside of Crawley but serving Crawley. The council has jointly commissioned a Water Cycle Study and Strategic Flood Risk Assessment with neighbouring authorities. Flood Risk Management is also addressed by proposed Policies EP1 and EP2.   |

| Representor/<br>Representation<br>Reference | Name/<br>Organisation | Policy/<br>Para/ Page<br>No. | Comments   | CBC Response  |
|---|-----------------------|------------------------------|--|---|
|   |                       |                              | Management Authorities, as well as making provision to implement the construction and long term management of flood risk management infrastructure as necessary.  Policies IN1 and IN2 - As stated within the draft Local Plan, due to restriction in available areas for future growth within the Borough, there is a need for Crawley to work with adjacent Councils in order to find areas for development. The risk to flooding from any new development must be successfully managed so any development is considered safe for its lifetime, taking into account climate change, and the risk to flooding is not increased elsewhere.  Due to the nature of flooding, the provision of infrastructure to manage flood risk may not be located on, or directly adjacent to, any development site. Fully consideration should be given within the Local Plan Policy for how this can be designed, delivered and maintained for the long term as part of any development proposal, especially if development is located in adjacent Council areas. Working closely with others is an important aspect of bringing forward any projects to reduce flood risk.  The Council should give full consideration to how CIL could be used to support the development of flood risk management infrastructure as part of the Regulation 123 listing for flood risk management infrastructure as part of the Regulation 123 listing for flood risk management infrastructure would is an important step in this process.  The Infrastructure Plan contains a section related to flood defence. We recognise the information contained within this section is up to date and reflective of conversations between ourselves and Crawley Borough Council earlier this year. | Noted. The council considers that the Local Plan provides a framework for approaching such issues as part of a strategic development. Policy H3g (urban extensions) (sub para. iii) identifies flooding and drainage as criteria which the council will use in engaging with adjacent authorities, developers and other stakeholders as part of the duty to cooperate. This is also identified as an issue in respect of safeguarding for a western link road (policy ST4). Flooding is also expected to be one of the strategic matters identified in the Statement of Common Ground being prepared through the Duty to Cooperate.  The Reg. 123 List allows for expenditure of CIL on strategic flood risk management infrastructure. In addition, legal restrictions associated with the list are no longer applicable as of 1 September 2019 owing to deletion of Regulation 123 from the CIL Regulations. Noted. |
| REP196/808                                  | Environment<br>Agency | Policy GAT1                  | Gatwick Airport - The location, topography and large areas of impermeable surfaces at the Airport result in the area being at risk to both fluvial and surface water flooding.  Policy GAT1 – We note and welcome that the management of flooding is highlighted as part of this policy. We also welcome the reference to the need for adequate infrastructure to be part of any future development, as this includes the provision of flood risk management infrastructure. The future expansion of the Airport is likely to introduce further areas of impermeable hard standing which could increase the  | Support noted.  |

| Representor/<br>Representation<br>Reference | Name/<br>Organisation | Policy/<br>Para/ Page<br>No. | Comments  | CBC Response   |
|---|-----------------------|------------------------------|---|--|
|   |                       |                              | volume and rate of surface water runoff, and this will need to be managed as part of any future development. The Airport is also impacted by fluvial flooding, any development plans for the Airport will need to be supported by a detailed Flood Risk Assessment which sets out how flood risk elsewhere will not be increased as a result of development at Gatwick.   |  |
| REP196/809                                  | Environment<br>Agency | Policy H3c                   | Policy H3c Open Spaces – We welcome that, for Open Space, point vi states that 'Flood risk will not be exacerbated elsewhere as a result of the development, and surface water drainage is maintained at greenfield runoff rate levels.' If surface water runoff could be reduce further and additional storage introduced as part of any development proposal, this would offer a greater reduction in runoff rates from new development.  | Support noted. The policy criteria vi. has been amended to include reference to "as a minimum", and Policy EP1 will apply to development coming forward within these housing land typologies. The supporting text to Policy H3c has been amended to include explanation behind this principle. |
| REP196/821                                  | Environment<br>Agency |                              | FISHERIES, BIODIVERSITY AND GEOMORPHOLOGY The plan adequately refers to the need to avoid impacts to biodiversity through development and the need to ensure that biodiversity is protected and enhanced. It also makes reference to biodiversity net gain.  Further detail could be considered with regard to rivers, for which offsite compensation is not always possible or feasible, and maintains a break in the ecological corridor that the river constitutes. Ideally, all development along rivers will work towards restoring adequate buffer zones and ensuring that rivers are enhanced through all development.   | Support noted. Buffers to waterways are considered in the Green Infrastructure Supplementary Planning Document   |
| REP196/812                                  | Environment<br>Agency | Policies<br>SDC1 &<br>SDC2   | GROUNDWATER HYDROLOGY – WATER RESOURCES  Draft Local Plan  Para 14.5 "The South East, including Crawley, is an area of extreme water stress" - we classify it as an area of "serious" water stress, but we support the case for "more stringent water efficiency measures" as elaborated in para 14.8, 14.23 and Policy SDC3. The reference of footnotes 65 and 70 is still current.  Para 14.12, Policy SDC1, reiterated in SDC3 and para 14.41 - We support the requirement for new non-domestic buildings to reach the BREEAM Excellent standard for water efficiency, except where it is demonstrated that this is not technically feasible.  Below para 14.26, Policy SDC1 Questions | Support Noted.  Support Noted.   |

| Representor/<br>Representation<br>Reference | Name/<br>Organisation | Policy/<br>Para/ Page<br>No. | Comments   | CBC Response   |
|---|-----------------------|------------------------------|--|--|
|   |                       |                              | Do the minimum Energy and Water requirements for BREEAM     'Excellent' represent an appropriate standard for new non-domestic buildings? If not, what (if any) benchmark or requirement should be used? - Yes the water requirement is an appropriate standard.  Below para 14.37, Policy SDC3, and para 14.39 - We support the water efficiency targets mentioned. The preferable target of 100 litres/person/day is consistent with long-term ambitions in Southern Water's revised draft 2019 Water Resources Management Plan (yet to be finalised). | Noted.   |
|   |                       |                              | Paras 14.39-14.41 - We hope the proposed new Water Cycle Study will support the conclusions here taken from the previous one.  Below para 14.43, Policy SDC3 Questions  Is the 'optional' building regulations standard for water efficiency in  | Support Noted  |
|   |                       |                              | <ul> <li>Is the optional building regulations standard for water efficiency in new dwellings still appropriate and justified in Crawley? - Yes it is.</li> <li>Is it reasonable and appropriate to set a more advanced aspirational target of 100 or 80 litres/person/day? - Yes the 100 target is a long-term ambition set out in Southern Water's latest revised draft Water Resources Management Plan. 80 is</li> </ul>   | Noted.   |
|   |                       |                              | <ul> <li>achievable, it is more costly but more practical in new developments.</li> <li>Is it appropriate and reasonable for the Policy to anticipate any future tightening of water efficiency standards by the government in</li> </ul>  | Noted.   |
|   |                       |                              | relation to new dwellings? - This does seem reasonable in the light of what is currently appearing in Water Company plans, and the greater national steer anticipated for the next round of plans in 2024.  • Are the BREEAM requirements in respect of new non-residential  | Noted.   |
|   |                       |                              | buildings and extensions/ changes of use appropriate and justified?  - Yes, other local authorities have incorporated similar requirements, at least in respect of new developments.   | Noted.   |
| REP196/810                                  | Environment<br>Agency | Policies EP1<br>& EP2        | Environmental Protection - Section 15 It is noted that this section of the draft Local Plan states the nature of the flood risk within Crawley Borough and that any development is planned with flood risk in mind. Within the Borough of Crawley, there are areas which are at risk to fluvial flooding as the Council area is crossed by a number of designated main river watercourses. In addition,  | Noted. These elements are captured within the policy, though additional wording has been added to the Reasoned Justification to make clearer the different potential sources of flood risk in Crawley. |

| Representor/<br>Representation<br>Reference | Name/<br>Organisation | Policy/<br>Para/ Page<br>No. | Comments   | CBC Response   |
|---|-----------------------|------------------------------|--|--|
| Reference                                   |                       |                              | the Borough is shown to be at risk to flooding from surface water, with some areas being considered at a significant risk to surface water flooding. Future development will place further pressure on the flood risk management infrastructure already in place, with provision needing to be made as part of any additional development for the successful management of flood risk. Climate change, and the predicted alterations to weather patterns this will bring, will place additional pressure on ensuring developments can be considered as safe for its lifetime. It is recognised that the Borough has a number of restrictions and constraints to future development. Flooding, and the need to provide space for water, should be recognised as a possible constraints on how future development can be brought forward.  Policy EP1/EP2 — The supporting text setting out the reasoned justification for this Policy recognises the risk to flooding from a number of sources in the Borough, and the need to manage and control the risk to flooding as part of any proposed development. Point 15.16 is especially welcomed, and we note the comments made within point 15.18 in relation to our previous input to the three sites partially affected by flooding.  With reference to the questions posed on Policy EP1, the explanation of when a Flood Risk Assessment or a Flood Resilience Statement are required would benefit from further explanation as currently this is not made clear within the EP1 text. It is appreciated that further information on a flood Resilience Statement is given in EP2, the Council may wish to consider making a reference within both EP1 and EP2 to where the Flood Risk Assessment and Flood Resilience Statement details can be found.  Consideration should also be made to referencing climate change specifically within the Policies to ensure that this is factored in to any development at the start of the process.  A separate Policy, as suggested by EP2, for small scale householder extensions does seem justified. The nature and scale of many | Noted. This is captured at Paragraph 15.16 which recognises that within Flood Zone 3, all undeveloped areas or areas of open space are defined by the Local Plan as Flood Zone 3b (functional floodplain).  Noted and support welcomed.  Noted. The circumstances in which a Flood Risk Assessment is required are set out in the Planning Practice Guidance: Flood Risk and Coastal Change, and reiterated at Policy EP1 (part iii). However, additional wording has been added to both Policies EP1 and EP2 to more clearly explain the circumstances in which a Flood Risk Assessment or a Flood Risk and Resilience Statement will be required.  Noted. Additional text has been added |
|   |                       |                              | is welcomed.   |  |

| Representor/<br>Representation<br>Reference | Name/<br>Organisation | Policy/<br>Para/ Page<br>No. | Comments   | CBC Response        |
|---|-----------------------|------------------------------|--|---------------------|
| REP196/816                                  | Environment<br>Agency |                              | Page 4 - "significant water stress" - our own terminology is "serious" water stress.   | Change made.        |
|   |                       |                              | Page 5 Water Supply Evidence Base -"Draft Water Resources Management Plan 2020-2070 (to be finalised December 2019)" - The latest document is the "Revised draft Water Resources Management Plan 2019, Addendum to Statement of Response", dated June 2018, and yet to be finalised. Page 5 Water Supply Current Findings - "Southern Water is aiming to increase the number of homes with meters from 92% to 100% in the  | Change made.        |
|   |                       |                              | Sussex north zone by 2025." The compulsory metering programme completes in Sussex North in 2025, when the latest plan forecasts the proportion of metered homes as 92%. 100% is not expected to be achieved. It is impractical to meter the remainder, but new homes, all metered, are expected to drive the figure up to 93% by 2030. In 2018-19, 91% of homes were reported as already metered.  | Change made.        |
|   |                       |                              | Page 5 Water Supply Current Findings - "Southern Water's Asset Management Plan to 2025, identified that its customer base is forecast to grow by 20% during 2020-45" - Would it not be better to reference the Water Resources Management Plan which covers the time period specified, and should be consistent with the Asset Management plan? Page 6 Current Findings (10th bullet) "Southern Water's Draft Water Resources Management Plan 2020-2070"- As above, the latest | Change made.        |
|   |                       |                              | document is the "Revised draft Water Resources Management Plan 2019, Addendum to Statement of Response", dated June 2018, and yet to be finalised.  Page 7 Sewage Evidence Base - "Thames Water Draft Water Resources Management Plan 2020-2100 (subject to DEFRA approval)"  - The latest document is the "Revised draft Water Resources  | Change made.        |
|   |                       |                              | Management Plan 2019", dated October 2018, but both documents concern supply rather than sewage, so are only indirectly relevant.  | Noted. Change made. |
| REP196/820                                  | Environment<br>Agency |                              | Infrastructure Plan For the Crawley Borough Local Plan 2020-2035 Page 7, Sewage, Current Findings – "Where capacity off-site is not available, developers should ensure that plans are in place for provision ahead of the development's occupation".  | Amendment made.     |

| Representor/<br>Representation<br>Reference | Name/<br>Organisation | Policy/<br>Para/ Page<br>No. | Comments   | CBC Response  |
|---|-----------------------|------------------------------|--|---|
|   |                       |                              | The above statement could be improved by stating that all necessary permits should be applied for early in the development process and all permits granted and the required infrastructure and connections built prior to developments' occupation.  The Infrastructure Plan should be updated once the new Water Cycle  | Noted.  |
|   |                       |                              | Study has been completed as most of the evidence base used for the sewage section of the Infrastructure Plan is outdated.  |   |
| REP196811                                   | Environment<br>Agency |                              | SEA Scoping Report Draft  The recognition of flooding as a specific issue that benefits from the inclusion within the Local Plan is noted, and welcomed. Policy that strengthened the requirements for all development to ensure that flood risk from all sources is managed for the lifetime of a development should be in place.  Reference to updating the SFRA and Water Cycle Study (A14) is noted. These documents are important in understanding and clearly setting out flood risk and water management aspects and should be reflective of the most up to date information available.  Due to the nature and extent of the flood risk within Crawley Borough, choosing to include a locally specific flood risk management policy under EP1 does seem a prudent way forward. The choice of Option 1 for EP2 would also offer a more appropriate policy direction for this type of development proposal. | Support noted. Updated SFRA and Water Cycle Study is underway.  |
| REP196/814                                  | Environment<br>Agency |                              | Sustainability Appraisal/Strategic Environmental Assessment Scoping Report and Draft Report  Para A3 refs - "Thames Water Draft Water Resources Management Plan 2019 (Thames Water, 2019)" - The latest document is the "Revised draft Water Resources Management Plan 2019", dated October 2018  Para A3 refs - "Southern Water, Water Resources Management Plan 2015-2040 (Southern Water, 2015)" - The latest document is the "Revised draft Water Resources Management Plan 2019, Addendum to Statement of Response", dated June 2018. Has this been considered? Para A3 refs - No reference to SES Water's plan. The latest document is "Revised Draft Water Resources Management Plan 2019", dated September 2018.   | Documents updated and added in paragraph A3. Updated SFRA and Water Cycle Study will assess latest evidence in Resource Management Plans. |

| Representor/<br>Representation<br>Reference | Name/<br>Organisation | Policy/<br>Para/ Page<br>No. | Comments  | CBC Response  |
|---|-----------------------|------------------------------|---|---|
|   |                       |                              | Para A3 refs - No reference to South East Water's plan. The latest document is "Revised Water Resources Management Plan 2020 to 2080".  Para A17 - "significant water stress" - our own terminology is "serious" water stress. This paragraph refers to "the Plan period to 2030". That presumably was the limit of the old water cycle study.  Para A18 "Water Supply Management Plans" – capitals  Para A19 table for indicator A8 - The 2017/18 figures quoted here have very recently been superseded by 2018-19 data. Per capita consumption in 2018-19 was higher owing to the hot weather. "The Regional Economic Strategy target is 135 litres per day by 2016" - was? Reference could also be made here to aspirations in water company plans, especially Southern Water's "Target 100".  Para F2 refs - "Draft Water Resources Management Plan 2019 (Thames Water, 2018), Draft Water Resources Management Plan 2019 (South East Water, 2018), Draft Water Resources Management Plan 2019 (Sutton and East Surrey Water, 2018), Water Resources Management Plan for 2015-40 (Southern Water, 2014)" - see Para A3 | Amendment made.  Amendment made.  Amendment made.  Amendment made.  |
| REP196/818                                  | Environment<br>Agency |                              | refs above.  Sustainability Appraisal / SEA (Scoping Report & Draft Report) Page 13 - Water is mentioned in section A, climate change, but not in section E, the natural environment. Any growing urban area will place additional stress on the natural environment, including the aquatic environment, so this should have been highlighted in section E of the Sustainability Appraisal. Page 14 and Page 16 refer to water supply, sewerage and pollution.  "The potential for development to be concentrated in the Crawley area may lead to water supply issues"; "The potential for development to be concentrated in Crawley may lead to sewerage capacity problems"; and "Crawley's role as an economic hub and transport interchange means the town's contribution to air, land, water and noise pollution is likely to increase".  Page 62 – "A thorough consideration of the strategic infrastructure network is to be undertaken to ensure that development does not outstrip essential infrastructure, such as sewerage and water".   | Waterways has been included in topic area E, as has reference to the fact that any growing urban area will place additional stress on the natural environment, including the aquatic environment.  A Water Cycle study is currently being commissioned and is due to be completed February/March 2020. The Environment Agency have already been involved in this process. |

| Representor/<br>Representation<br>Reference | Name/<br>Organisation   | Policy/<br>Para/ Page<br>No. | Comments   | CBC Response   |
|---|-------------------------|------------------------------|--|--|
|   |                         |                              | The two sections above, Pages 14-16, and Page 62, together demonstrate the need for these issues to be adequately addressed in the Local Plan. The link between water supply and water quality (which is directly related to sewerage provision) has not been adequately addressed in the Local Plan.  Page 21, A16 – "There is a risk that potential new strategic development and increased population, combined with the level of economic development, could exacerbate water supply issues and associated water quality and infrastructure capacity issues. Therefore, an updated Water Cycle Study will be commissioned to investigate how best the issue of water stress can be addressed".  Page 32, A20 – "As well as potentially adding to water supply stress, new development at Crawley will invariably take up sewerage network capacity. To establish whether there is sufficient sewage treatment and network capacity to accommodate identified levels of residential and economic growth, an updated Water Cycle Study will be undertaken".  A16 and A20 demonstrate the need for a new Water Cycle Study. The Local Plan should give a clear commitment when this will be completed as this will help address many of the water related issues.  Page 163, Policy SDC3: Tackling Water Stress: "Development of a local plan policy to mitigate the impact of development on the water environment. Crawley is situated in an area of serious water stress, and recommends the local plan should include policy to help mitigate the impact of development on the water in the local plan. | Support for water stress policy noted.   |
| High Weald                                  | AONB Unit               |                              |  |  |
| REP40/097                                   | High Weald<br>AONB Unit | Policy LC6                   | Thank you for your consultation on the above draft Local Plan. This response focuses on Policy LC6: High Weald Area of Outstanding Natural Beauty and the associated text and map.  The current text of LP6 is supported insofar as it goes, but it is considered that it could go further in identifying the landscape components on the small areas of land in Crawley Borough that are in the AONB. In particular there are some areas of Ancient Woodland between Pease Pottage and the A264 and the areas further north-west form part of Buchan Park and include archaeological assets. The High   | The location of the AONB in relation to the landscape character policy is provided in the small map under Policy CL8: Development outside the Built-Up Area Boundary. However, a more detailed insert map showing the location of the AONB boundary relative to the borough boundary, and including areas of ancient woodland has been inserted into the Plan. |

| Representor/<br>Representation<br>Reference | Name/<br>Organisation | Policy/<br>Para/ Page<br>No. | Comments   | CBC Response  |
|---|-----------------------|------------------------------|--|---|
|   |                       |                              | Weald AONB Unit can assist with providing GIS information on these areas, but it is recommended that they are surveyed on foot for landscape, biodiversity and heritage characteristics that the policy could then refer to so that it goes beyond national AONB policy to be local distinctive to Crawley.  The visual setting of the AONB to the east is largely shielded by the M23, however there are other impacts that could affect it such as watercourses and historic routeways. Again reference to these potential impacts of development outside the AONB on the designated area would help to make this policy more locally distinctive and easy to use. The policy should be supported by a detailed inset map showing the location of the AONB boundary relative to the Borough boundary and the AONB landscape components referred to in the policy. The map on p66 is too small scale to show this effectively. AONB Unit is happy to assist with this map.  Lastly, the reference to the High Weald AONB Management Plan should be to the latest 2019-2024 version, the previous version is referred to on p208.  The above comments are advisory and are the professional views of the AONB Unit's Planning Advisor on the potential impacts on the High Weald landscape. They are not necessarily the views of the High Weald AONB Joint Advisory Committee.  (*Background Information Attached*) | Policy relating to developments within the AONB is covered by Policy CL8 and CL9. More detailed assets would be considered against the other policies of the Plan in relation to landscape, ancient woodland, archaeological and biodiversity assets as part of planning application submissions.  The surveying on foot for landscape, biodiversity and heritage characteristics would require specialist expertise.  Noted: the reference to the High Weald AONB Management Plan to the 2019-2024 version has been updated. |
| Historic Eng                                | land                  |                              |  |   |
| REP152/461                                  | Historic<br>England   |                              | Thank you for your email of 15 July 2019 inviting comments on the above consultation document.  As the Government's adviser on the historic environment Historic England is keen to ensure that the protection of the historic environment is fully taken into account at all stages of the planning process. This includes formulation of local development policy and plans, supplementary planning documents, area and site proposals, and the on-going review of policies and plans.  There are many issues and matters in the consultation document that are beyond the remit and concern of Historic England and our comments are, as required, limited to matters relating to the historic environment and heritage assets. We note that as an early stage in the   | Responses provided on specific comments in later sections.  |

| Representor/<br>Representation<br>Reference | Name/<br>Organisation | Policy/<br>Para/ Page<br>No. | Comments  | CBC Response   |
|---|-----------------------|------------------------------|---|--|
|   |                       |                              | formulation of a local plan the current document may be subject to significant change and consequently we consider it appropriate to limit our comments to more general matters; we will comment more specifically and in detail at later stages in the plan making process as appropriate. In this respect, you should not take the comments below as the definitive view of Historic England on the matters contained in the plan; they are provided for general guidance in the iterative process of preparing appropriate policies for the historic environment.  The objective of the National Planning Policy Framework, inter alia, to set out a positive and clear strategy for the conservation, enjoyment and enhancement of the historic environment (NPPF, Paragraphs 185); and contain strategic policies to deliver the conservation and enhancement of the historic environment (NPPF, Paragraph 20 d)). These underpin the purpose of the planning system to achieve sustainable development. |  |
| REP152/462                                  | Historic<br>England   | Policy SD1                   | We are pleased that the overarching policy in this respect, Strategic Policy SD1: Presumption in Favour of Sustainable Development, includes recognition of this in bullet point 3, but we suggest the wording is changed from the neutral term 'Respect' to the more positive 'Conserve and enhance' to more accurately reflect the intention of the NPPF.  A positive strategy in the terms of the NPPF is not a passive exercise but requires a plan for the maintenance and use of heritage assets and for the delivery of development, including within their setting, that will afford appropriate protection for the asset(s) and make a positive contribution to local character and distinctiveness.   | Comment noted – amendment has been made in the Policy to refer to "conserve and enhance" in conformity with the intention of the NPPF. |
| REP152/463                                  | Historic<br>England   | Policy CD2                   | We note, and support, that Strategic Policy CD2: Making Successful Places: Principles of Good Urban Design requires good design that reflects the defining characteristics of each neighbourhood within the plan area, and reinforces the existing character and distinctiveness of each; and, that the protection and enhancement of heritage assets is integral to this (bullet point a)).  | Support noted.   |
| REP152/464                                  | Historic<br>England   | Policy CD3                   | We support Strategic Policy CD3: Local Character and Design of New Development; however, we suggest the inclusion of 'and their settings' after 'heritage assets' in paragraph 1a). The setting of an asset is often an integral part of its significance, in terms of how it is experienced and  | Agreed: amendment made to Policy CL3 1a. as suggested. Agreed: amendment made to Policy CL3 2 as suggested.                            |

| Representor/<br>Representation<br>Reference | Name/<br>Organisation | Policy/<br>Para/ Page<br>No. | Comments   | CBC Response   |
|---|-----------------------|------------------------------|--|--|
|   |                       |                              | viewed, and good new development will recognise this. It would also link more directly to the subsequent sub-paragraphs (paras 1b) and c)). You may like to consider adding a reference to Conservation Area Appraisals to paragraph 2, as these may provide more specific guidance where appropriate than the broader brush Area Wide Character and Design Assessments.   |  |
| REP152/465                                  | Historic<br>England   | Policies CD4<br>- CD6        | The location, design and use of future development can contribute to local identity and distinctiveness, and safeguarding heritage significance. We agree that Policies CD4-CD6 set out a series of design parameters that will help to ensure that high-quality design is achieved in new development and sustainable forms of urban planning are delivered, including the protection of heritage assets.   | Support noted.   |
| REP152/466                                  | Historic<br>England   | Policy CD8                   | We support Policy CD8: Advertisements in its references to considering the effects on the character of the locality, including scenic, historic, architectural or cultural value or features in sub-paragraph b).  | Support noted.   |
| REP152/467                                  | Historic<br>England   | Policy LC1                   | The interrelationship between Crawley's historic development as a new town based upon development of distinct neighbourhoods and the green infrastructure and landscape of the town is well made in paragraph 5.6 on Structural Landscaping, but is not expressed explicitly in the Policy LC1: Structural Landscaping. While we support the broad intention of the policy, we believe it will benefit from inclusion of explicit mention of the significance and need to respect and plan for the conservation the historic landscape character of the town, which is at best only implied in the current drafting. | Policy LC1 (now CL6) has been updated to clarify landscaping makes a contribution to the development of the town and its neighbourhoods. However, it is not just the historic town landscaping that is important. The paragraph preceding the policy explains the historic relevant and origination to the structural landscaping. |
| REP152/468                                  | Historic<br>England   | Policy LC2                   | We support Strategic Policy LC2: Important and Valued Views and the supporting reasoned justification that seek to protect views of heritage assets and within historic areas.   | Support Noted.   |
| REP152/469                                  | Historic<br>England   | Policy LC5                   | Strategic Policy LC5: Development Outside the Built-Up Area would be improved and strengthened by reference to heritage assets and significances where appropriate; e.g. in bullet points ii, v and vi.  | References made in policy.   |
| REP152/470                                  | Historic<br>England   | Para. 6.1                    | Heritage Assets section – reference in paragraph 6.1 to 'English Heritage' should be to Historic England.  | Amendment made – although the document in question pre-dated the change of name.   |
| REP152/471                                  | Historic<br>England   | Policy HA1                   | We support the broad intention of Strategic Policy HA1: Heritage Assets but suggest the following amendments to strengthen the purpose of the policy and better reflect the intentions of the NPPF:  | Support noted. The proposed text has been added as a separate bullet point, while retaining the last   |

| Representor/<br>Representation<br>Reference | Name/<br>Organisation | Policy/<br>Para/ Page<br>No. | Comments   | CBC Response   |
|---|-----------------------|------------------------------|--|--|
|   |                       |                              | Revise the final bullet point of the first paragraph to read Other assets with non-designated archaeological interest, assets of equivalent significance to scheduled monuments. especially within Archaeological Notification Areas in Crawley identified by West Sussex County Council to reflect NPPF paragraph 194 and footnote 63. In paragraph 2 replace 'not lost' with conserved and enhanced to meet the test of NPPF paragraph 194.  Add in paragraph 3 final sentence the National Heritage List for England before 'Historic Environment Record'.  Add to the end of paragraph 3 'and other relevant sources of evidence about the significance of the assets affected, e.g. conservation area appraisals'  Add into paragraph 4 – 'If, in exceptional circumstances, as defined by paragraph 194 of NPPF,and it has been demonstrated to achieve substantial public benefits that outweigh that harm or loss,' to reflect the intention of NPPF paragraph 195.  Final paragraph should be omitted as it does not reflect NPPF paragraphs 195 and 196, but can be substituted with the amendments above. | bullet point in order to include other non-designated assets with archaeological interest. Para. 194 relates specifically to designated heritage assets, and relates to the justification of loss or harm to them. It is considered that the existing text is proportionate and consistent with the NPPF given that this part of the text relates to all heritage assets.  The detailed requirements for Heritage Impact Assessments have been reworked to take account of these amendments, in a way which we believe scans better than simply making these additions and is more consistent with the CBC Local List of Planning Requirements.  This sentence has been reworked to have this effect, while bearing in mind that the section concerned is not just referring to designated heritage assets.  We note this but consider that this should be retained (in a slightly reordered form, as now included in the Regulation 19 draft) since it concerns non-designated as well as designated assets, and so goes beyond paras. 195 and 196. |
| REP152/472                                  | Historic<br>England   | Policy HA2                   | We support policy Strategic Policy HA2: Conservation Areas but suggest adding 'and enhance' after 'preserve' in bullet vi.   | Amendment made.  |
| REP152/473                                  | Historic<br>England   | Policy HA4                   | Strategic Policy HA4: Listed Buildings and Structures does not fully reflect the purpose or wording of NPPF paragraphs 194 and 195 with regard to the test for the loss or harm to listed buildings. The wording of the policy should be revised to more accurately reflect that of the NPPF, particularly in regard to achieving significant public benefits that outweigh the harm resulting from the loss of the significance of the asset related to the grading of the building.  | Noted. This section of the policy has been redrafted to reflect more closely the approach of the NPPF.   |
| REP152/474                                  | Historic<br>England   |                              | In our view, the Plan should contain a policy relating specifically to the identification, protection and recording, where appropriate, of non-designated heritage assets as required by NPPF paragraph 197. This is   | Policies HA3, HA5 and HA6 relate to these matters in what we consider to be an appropriate way as regards particular classes   |

| · | Name/<br>Organisation | Policy/<br>Para/ Page<br>No. | Comments   | CBC Response  |
|---|-----------------------|------------------------------|--|---|
|   |                       |                              | particularly important in relation to archaeological resources that may be identified in the course of the planning or development of a site but that are currently unknown.  We note with concern the lack of policies relating to the following key aspects of the historic environment:  How the plan will address particular issues relating to the condition of the historic environment, including heritage at risk and the reuse of vacant and underused historic buildings (NPPF, paragraph 185 and sub-paragraph a));  The means by which new development in and around designated heritage assets might enhance or better reveal their character and significance (NPPF, Paragraph 200);  How the archaeology of the plan area might be managed effectively (NPPF, footnote 93);  What implementation programmes and partners need to be identified in order to deliver a positive strategy for the conservation and enhancement of the historic environment (NPPF, paragraphs 9 and 185);  What indicators should be used to monitor the plan's historic environment policies' effectiveness. | of non-designated heritage asset. Policy HA7 has been added to cover archaeological heritage assets.  We believe that the plan taken as a whole (including, in addition to the heritage chapter, policies SD1, SD2, CD1, CD2, CD3, CD4(b), CD5, CD6, CD8, LC2, LC5, LC6, EC8, EC11, EC12, TC1, TC2, TC4, H2, H3, H3(a-g), Gl4, ST4) incorporates 'a positive strategy for the conservation and enjoyment of the historic environment', including heritage assets at risk and vacant/ underused buildings. We do not currently have assets on the Heritage at Risk register, but are not unmindful of these issues. Further powers are available to the council in the form of Article 4 Directions, and the issue of notices in respect of particular properties. We believe the draft plan provides a sufficient policy basis to use these as appropriate. Para. 200 states that LPAs should 'look for opportunities' for such enhancements. Examples of this in the draft Local Plan are the 'Housing, Biodiversity and Heritage site' identified in policy H2, and the requirements regarding 'Valued Views' included in policy LC2. Policy HA7 also addresses this in a general sense regarding designated archaeological assets. Presumably this refers to footnote 63, concerning archaeological assets demonstrably of equivalent significance to scheduled monuments? Archaeological assets are now addressed in policy HA7. Please also see the Local List of Planning Requirements in respect of Heritage Impact Assessments and Desk-based Archaeological Assessments. |

| Representor/<br>Representation<br>Reference | Name/<br>Organisation | Policy/<br>Para/ Page<br>No. | Comments  | CBC Response   |
|---|-----------------------|------------------------------|---|--|
|   |                       |                              |   | Relevant 'Plans, Policies and Programmes' in respect of this topic area are identified in the Sustainability Appraisal. Further information about CBC planning policy documents (e.g. Conservation Area Statements, Development Briefs) and their projected timescales are provided in the Local Development Scheme. Individual heritage improvement schemes are being progressed by the council. We believe the draft Local Plan policies provide a sufficient framework for these interventions and are compliant with NPPF paras. 9 and 185. Monitoring Indicators are identified in the Sustainability Appraisal. They are namely:  The Number of Listed Buildings on the Buildings at Risk Register  The percentage of Conservation Areas with up-to-date Appraisals (i.e. last 5 years).  Representors may suggest additional or alternative indicators. |
| REP152/475                                  | Historic<br>England   |                              | We are not clear that an up-to-date evidence base exists for the historic environment elements of the Crawley Local Plan that can inform the policy framework and would assist in achieving sound and robust decisions on development affecting heritage assets. A current evidence base can inform opportunities to conserve the historic environment, such as site allocations positively addressing heritage assets at risk, and can help to ensure that development proposals avoid harming the significance of heritage assets (including effects on their setting). A Heritage Strategy or similar assessment document prepared in advance of, or alongside (if not already undertaken), the local plan can be a useful tool to amplify and elaborate on the delivery of the positive heritage policies in the Local Plan. Some local planning authorities have chosen to support their conservation strategy within the Local Plan using a topic-specific SPD. | The council is commissioning a Heritage Study to ensure that the evidence-base remains upto-date.  This tends to happen on a site or area specific basis – Development briefs, CA Statements, Urban Design SPD guidance on shop fronts, adverts, CA and ASLC.  |

| Representor/<br>Representation<br>Reference | Name/<br>Organisation          | Policy/<br>Para/ Page<br>No. | Comments   | CBC Response  |
|---|--------------------------------|------------------------------|--|---|
| REP152/476                                  | Historic<br>England            |                              | We welcome the statement within the Crawley 2035: A Vision section that 'The rich heritage which has shaped what the town is today will be respected, protected and enhanced'. We would welcome in support of this the inclusion of policies for the historic environment in the local plan that meet the obligation for preparing the positive strategy required by the NPPF.  However, you will note from the above comments that we do not consider the policies as currently drafted to be sufficient in this respect. There also appear to be some omissions or gaps in the draft Local Plan, noted above, that should be addressed so that the strategy to conserve the historic environment required by paragraph 185 of the NPPF can be attained. This will be a key test of the soundness of the plan and the achievement of sustainable development as defined in the NPPF when it is subject to examination.  If you would like further advice on the content of this letter or to discuss how the draft Local Plan could be revised to better reflect the intention of the NPPF, please contact me.  | Amendments have been made to the Heritage policies to address this concern. It is hoped that the amended draft of the plan put forward for the Regulation 19 consultation addresses these concerns. |
|   | strict Council                 |                              |  |   |
| REP209/933                                  | Horsham<br>District<br>Council | Para. 2.29                   | Thank you for consulting us on the Draft Crawley Borough Local Plan 2020 -2035. We are grateful for the opportunity to be able to comment on your emerging plan. Horsham District Council recognises that your authority faces considerable challenges in ensuring it can meet the future needs of Crawley within what is a tightly bound administrative area. Overall we consider that the plan has positively sought to balance the provision of those future needs with other wider objectives in a manner that contributes to achieving sustainable development. We do however have some more detailed comments on the draft document which are set out in the following paragraphs.  Spatial Context and the Duty to Co-operate  This Council recognises and supports the context of Crawley set out in the draft Local Plan documentation. We note the strong economic relationships that the town has with other local authorities in the Gatwick Diamond and those within northwest Sussex (i.e. Horsham and Mid Sussex Districts) in particular. Given these clear linkages, we are committed to continuing our programme of joint work on evidence base documents and continued constructive discussions as part of the Duty | Support noted.  |

| Representor/<br>Representation<br>Reference | Name/<br>Organisation          | Policy/<br>Para/ Page<br>No.      | Comments   | CBC Response   |
|---|--------------------------------|-----------------------------------|--|--|
|   |                                |                                   | to Co-operate to seek to ensure that the wider needs of the area can be addressed as far as possible. As you know Horsham District Council is currently providing 150 homes per year towards meeting the unmet housing needs of Crawley in our current local plan (the Horsham District Planning Framework). Following the introduction of the Standard Housing Methodology our own housing requirements have increased significantly and we therefore welcome the recognition in paragraph 2.29 of the increasing challenges we all face in meeting housing needs.  |  |
| REP209/934                                  | Horsham<br>District<br>Council | Para. 9.21                        | Economy As you know, work is currently being undertaken to update the Employment Growth Assessment (EGA). We agree that this study will help inform the level of employment growth that is required over the plan period in both Crawley and wider northwest Sussex including within Horsham District. We note the statement in paragraph 9.21 which sets out that your Council will continue to work alongside other authorities in the Gatwick Diamond to help investigate the scope and implications of additional employment land coming forward in areas adjoining Crawley / Gatwick. Horsham District. We welcomes this approach. It should be noted that this Council is seeking to ensure that the step change in housing numbers required by government does not come forward at the expense of the opportunities for new residents to be able to live and work locally, either within Horsham District or within the wider northwest Sussex / Gatwick Diamond as a whole. We consider that it will be important to consider how best a range of high quality and complementary employment opportunities can be provided within the northwest Sussex area and Gatwick Diamond more generally. | Noted. CBC will continue to liaise with HDC.   |
| REP209/935                                  | Horsham<br>District<br>Council | Policy GAT1<br>and Policy<br>GAT2 | Gatwick Airport  We are pleased to note that the draft Crawley Borough Local Plan recognises that Gatwick Airport Limited (GAL) has longer term aspirations as set out in their 2018 Masterplan documentation. You are of course aware that that GAL has now commenced formal consultation under the Development Consent Order (DCO) process. Although the outcome of this process is not yet known, we would wish to highlight that any growth of the airport will have impacts for Horsham District as well as Crawley Borough, and that this may ultimately have implications for our own Local Plan Review, particularly in relation to economic   | Reference to joint working to be included in para 10.13 to GAT1.  The council does not consider the government's draft Aviation Strategy, Aviation 2050, provides a definitive steer as to whether or not the council will be required to safeguard land for a southern runway at Gatwick Airport moving forward. There is a significant need for Strategic Employment Land in Crawley over the Plan period to 2035, which cannot be met |

| Representor/<br>Representation<br>Reference | Name/<br>Organisation | Policy/<br>Para/ Page<br>No. | Comments  | CBC Response   |
|---|-----------------------|------------------------------|---|--|
|   |                       |                              | development and future housing growth. We would therefore welcome further ongoing discussion and joint working with you on this matter as may be appropriate.  We also note your options set out in Policy GAT2: Safeguarded Land, where you state that depending upon the outcome of the Government's Aviation Strategy / and the aspirations set out in the 2018 draft Master Plan the safeguarding land will either be retained or deleted. As you will be aware, a small portion of the North West corner of Horsham district is also covered by the same safeguarding designation. The extent of this area is set out on our current Horsham District Framework Policies map. The uncertainty surrounding this matter is therefore also an issue for our Council, and we have also responded to recent consultations requesting that certainty is provided in relation to this matter. We are therefore supportive of the current approach set out in your documentation and would ask that further dialogue on this matter continues between the two authorities as we undertake our own Local Plan review. | within the borough boundary if safeguarding remains in place. Therefore, the Local Plan makes a commitment to assess, through an Area Action Plan (AAP), how land that has been subject to safeguarding can most appropriately be planned for. Therefore, the Regulation 19 Local Plan does not retain the safeguarded land designation. It instead designates an AAP. This will enable the potential growth and operational needs of the airport to be properly considered, alongside significant other development needs in Crawley, including employment and housing opportunities; infrastructure needs including a western link road, sustainable transport, and education; environmental, landscape and heritage assets to be protected. Should the evidence demonstrate that part or all of the area previously safeguarded could be used for other purposes, the AAP will fully assess the economic growth potential of the borough in a less constrained scenario. The most appropriate, sustainable locations for development and infrastructure within the AAP area will be assessed and identified as part of the AAP. Prior to the adoption of the AAP, only minor extensions to existing buildings will be permitted in the previously safeguarded area. |
| REP209/936                                  | Horsham<br>District   | Policy TC3<br>(repeated in   | Housing We recognise that your bound administrative area presents challenges  | Support for Crawley maximising its housing delivery welcomed. Further detailed   |
|   | Council               | Housing)                     | in meeting the identified housing needs of Crawley in the period to 2035. We are therefore pleased to see that the draft plan has sought to identify a number of different mechanisms by which the standard housing methodology figures as calculated for Crawley Borough could be achieved. We note that this covers a range of approaches, including through increased densities, estate regeneration, the development of   | assessments of sites have been undertaken as Crawley's supply figure has been increased. Ongoing liaison with HDC will continue as part of Housing Market Area and Duty to Cooperate discussions.  |

| Representor/<br>Representation<br>Reference | Name/<br>Organisation          | Policy/<br>Para/ Page<br>No. | Comments   | CBC Response  |
|---|--------------------------------|------------------------------|--|---|
|   |                                |                              | any surplus open spaces, town centre development and upward extensions, increased building heights and garden sites. What is not clear to us at this stage is the extent to which the potential yield that such approaches could generate over the plan period has been considered, and whether there is potential for this to assist housing delivery, particularly in the latter part of the plan period. Given the very significant levels of housing need for Crawley as well as Horsham District (and the wider north west Sussex authorities as a whole), it will be important to ensure that 'no stone is left unturned' in considering how the additional housing could be delivered. Although we recognise this may not be a straightforward exercise, we would request that further examination of the likely extent and timing of such delivery is undertaken as far as is possible. For example, it may be possible to identify older estates where renewal schemes might come forward. In addition, an examination of existing rates of loss of garden development / surplus open space together with any emerging evidence on sports and open spaces could help to predict if other land can be converted over the plan period. Further work and consideration of the potential location and extent of any densification would also be welcome to establish the potential delivery of additional housing through this mechanism. It is also suggested that the flexibility of the town centre policy TC3 could be improved by reflecting the statement in para 11.22 that the currently identified sites are not comprehensive, for example by adding wording along the lines of "or other opportunity areas which are identified" in the first line of paragraph 3. | Policy TC3 is an allocation policy for the Town Centre Key Opportunity Sites. However, Policy H2 identifies the Town Centre as a Broad Location for Housing, Policy H3d sets criteria for Town Centre Sites as a housing typology, and other policies in the Town Centre and Economic Growth chapters are supportive of appropriate residential development in the Town Centre. |
| REP209/936                                  | Horsham<br>District<br>Council | Policy H1                    | Housing We recognise that your bound administrative area presents challenges in meeting the identified housing needs of Crawley in the period to 2035. We are therefore pleased to see that the draft plan has sought to identify a number of different mechanisms by which the standard housing methodology figures as calculated for Crawley Borough could be achieved. We note that this covers a range of approaches, including through increased densities, estate regeneration, the development of any surplus open spaces, town centre development and upward extensions, increased building heights and garden sites.  | Support for Crawley maximising its housing delivery welcomed. Further detailed assessments of sites have been undertaken and Crawley's supply figure has been increased. Ongoing liaison with HDC will continue as part of Housing Market Area and Duty to Cooperate discussions.   |

| Representor/<br>Representation<br>Reference | Name/<br>Organisation          | Policy/<br>Para/ Page<br>No.     | Comments  | CBC Response   |
|---|--------------------------------|----------------------------------|---|--|
|   |                                |                                  | What is not clear to us at this stage is the extent to which the potential yield that such approaches could generate over the plan period has been considered, and whether there is potential for this to assist housing delivery, particularly in the latter part of the plan period. Given the very significant levels of housing need for Crawley as well as Horsham District (and the wider north west Sussex authorities as a whole), it will be important to ensure that 'no stone is left unturned' in considering how the additional housing could be delivered. Although we recognise this may not be a straightforward exercise, we would request that further examination of the likely extent and timing of such delivery is undertaken as far as is possible. For example, it may be possible to identify older estates where renewal schemes might come forward. In addition, an examination of existing rates of loss of garden development / surplus open space together with any emerging evidence on sports and open spaces could help to predict if other land can be converted over the plan period. Further work and consideration of the potential location and extent of any densification would also be welcome to establish the potential delivery of additional housing through this mechanism. It is also suggested that the flexibility of the town centre policy TC3 could be improved by reflecting the statement in para 11.22 that the currently identified sites are not comprehensive, for example by adding wording along the lines of "or other opportunity areas which are identified" in the first line of paragraph 3. |  |
| REP209/937                                  | Horsham<br>District<br>Council | Policy H3g<br>and Para.<br>12.75 | Our own Local Plan Review is underway, and our own Regulation 18 documentation is scheduled for consultation in February and March of 2020. Land on the edge of Crawley Borough, but within our administrative boundaries has been put forward to Horsham District Council for consideration as a future location for housing growth. At this stage, no decisions have been made in relation to these sites or any supporting infrastructure such as the proposed relief road. A key requirement of the NPPF is that Local Authorities ensure that they can meet their own development needs, including affordable housing provision and taking account of infrastructure provision and viability issues. This is therefore the starting point for the preparation of our own Local Plan, before we then consider how we can meet the needs of others, to ensure that we can prepare a sound plan.  | Support and recognition for the purpose of the Policy is welcomed. CBC welcome HDC's confirmation they are committed to ongoing discussions with CBC during the preparations for the Horsham Local Plan Review. Suggestion agreed – Paragraph 12.75 has been moved to now come before the policy, rather than forming the first paragraph of the reasoned justification. This establishes up-front the different purpose of this policy. However, through Duty to Cooperate and positive, effective strategic planning, it is anticipated it |

| Representor/<br>Representation<br>Reference | Name/<br>Organisation             | Policy/<br>Para/ Page<br>No. | Comments  | CBC Response   |
|---|-----------------------------------|------------------------------|---|--|
|   |                                   |                              | We recognise that in the event that land is allocated on the edge of Crawley that this will have impacts for the town, and presume this has influenced your thinking in the development of Policy H3g. Horsham District Council is committed to ongoing discussions with Crawley Borough during our plan preparation process.  We note that paragraph 12.75 states that the purpose of Policy H3g is to inform your discussions with neighbouring authorities as it relates to land outside the Crawley administrative area. This statement is welcome. However we are concerned that as this wording comes after the policy this important point may not be totally explicit to everyone who reads your plan. To ensure that the context of Policy Hg3 is completely clear, we would ask that the wording of this paragraph is brought forward and placed before the policy. | will form a useful starting point for any future discussions regarding developments and allocations for developments on Crawley's administrative boundaries.   |
| Mid Sussex                                  | District Coun                     | cil                          |   |  |
| REP205/910                                  | Mid Sussex<br>District<br>Council | Policies<br>CD4a and<br>CD4b | Efficient Use of Land and Built-up Areas Mid Sussex supports policies CD4a and CD4b relating to making more efficient use of land. The Council recognises that Crawley considers it has an unmet need for housing, and welcomes the fact that Crawley is exploring mechanisms to increase housing supply, including the requirement for higher densities.   | Support noted.   |
| REP205/909                                  | Mid Sussex<br>District<br>Council | Policy H1                    | Planned Housing Growth Mid Sussex has been kept informed of the updates to the Crawley and Horsham commissioned 'Strategic Housing Market Assessment', as part of the authorities continued joint working on housing matters. Mid Sussex will continue to work together with the Northern West Sussex Housing Market Area (HMA) authorities to understand the housing need within the HMA and the extent to which this can be delivered.  | Noted.   |
| REP205/913                                  | Mid Sussex<br>District<br>Council | Policy H3g                   | Urban Extensions: 'At Crawley' Policy H3g: Urban Extensions and the supporting text indicates that some of Crawley's growth could be met through urban extensions. Policy H3g provides the framework by which Crawley would assess applications outside the borough boundaries but are adjacent to Crawley. Mid Sussex have a number of comments to make on this policy, which are set out below:   | Crawley is pursuing opportunities to maximise housing development within its own administrative boundaries, through identification of sites (including small sites within its own ownership) and increasing densities. It is considered Crawley is going as far as it can to meet its own needs within the |

| Representor/ Representation Reference  Name/ Organisation | Policy/<br>Para/ Page<br>No. | Comments   | CBC Response   |
|---|------------------------------|--|--|
|   |                              | It is unclear how this policy can be effective as it relates to land outside of the Crawley boundary. An application within Mid Sussex, for example, would not be assessed against the policies within the Crawley Local Plan. As such the criteria within the policy can only be considered to inform Crawley's response during the consultation process on an application within an adjoining authority; and this should be made clear. It is not sufficiently clear what is meant by the term 'Urban Extension', both in terms of scale and location. This is important because some criteria would not apply to all developments. For example, smaller scale sites would not support a neighbourhood centre, or require a masterplan. The preparation of a Joint Area Action Plan may not be necessary in all circumstances. This is acknowledged in the supporting text but not within the policy. Through Duty to Co-Operate discussions, Mid Sussex will continue to liaise with Crawley on any sites within Mid Sussex that would have cross-boundary impacts, particularly any that are promoted to the Council as part of the District Plan Review. The evidence prepared to support the preparation of the adopted Mid Sussex District Plan (2014 - 2031) indicated that there was some capacity for the District to accommodate some of the unmet needs of Crawley, in addition to meeting its own housing need. As such, the Mid Sussex District Plan includes a provision to provide 1,498 dwellings to meet the unmet needs of Crawley during this period. However, until the review of the District Plan is undertaken, (scheduled to commence in 2021) Mid Sussex is unable to confirm its own housing need and the extent to which the need within Mid Sussex can be met. Therefore, at this time it is not possible to confirm the extent to which Mid Sussex can continue to meet the unmet needs of Crawley. In addition, should any sites be promoted to Mid Sussex during the District Plan review in this location, they may firstly be required to meet Mid Sussex need. It would therefore be unwise | tight administrative boundaries, and maintaining good quality of life levels for residents, employers and visitors and avoiding negative impacts of 'town cramming'. However, this will not meet the full housing need as required by the standard methodology and unmet need will need to be considered by authorities within the housing market area, as part of their Local Plan Review processes, and potentially beyond should this not then be sufficient alone. There is an acknowledgement in the Local Plan Review that properly planned urban extensions to Crawley may come forward through neighbouring authorities' own Local Plans, and these may then seek to meet unmet development needs arising from Crawley.  Crawley Borough Council is working closely with its neighbouring authorities to consider the unmet needs of Crawley over the Plan period, including Mid Sussex. Notwithstanding this, Crawley Borough Council is aware that it is not able to direct development outside of its administrative area or set the planning policy framework for these to be considered, nor does it intend to set an "overspill" adjacent to Crawley. This is a matter for the individual authorities as part of their own Local Plan Reviews. This is set out in the agreed Position Statement (to be updated in the form of a Statement of Common Ground).  However, the Crawley Local Plan Review acknowledges that development on the edges of Crawley's administrative boundaries has taken place over the years to varying degrees of involvement, and agreement, of CBC |

| Representor/<br>Representation<br>Reference | Name/<br>Organisation | Policy/<br>Para/ Page | Comments  | CBC Response  |
|---|-----------------------|-----------------------|---|---|
| Reference                                   |                       | No.                   | boundaries of the authorities. Broad locations for growth were assessed based on distance and linkages between areas based on historic commutting patterns. These broad locations cover most of Mid Sussex, which indicate any unmet need from Crawley could be located anywhere in this District. Locations 'At Crawley' may not be the most sustainable location for growth in Mid Sussex, but until work on the District Plan Review is undertaken and all broad locations and sites are assessed, it is not known.  In this context, we cannot support the wording of paragraph H3g: Urban Extensions and paragraph 12.79 where it refers to any urban extension on the edge of Crawley and within MSDC should be meeting the unmet needs arising from Crawley. | outstanding objections from CBC). In such cases, much of the impact on infrastructure and strategic facilities and services, access to the countryside and visual landscape setting falls on Crawley. Crawley's proposed draft policy on urban extensions seeks to establish the expectations of the council should an urban extension or proposed development come forward on the borough's administrative boundaries. It also establishes CBC's clear expectations that where development is next to Crawley it should be meeting Crawley's needs (as is reflected in the Mid Sussex District Plan Policy allocation for Pease Pottage). The SHMA advises that duty to cooperate discussions should take place to inform clear policies regarding the mix of housing brought forward on sites "at Crawley" informed by the SHMA and should take into account the profile of Crawley's housing needs and consider how affordable housing will be allocated. It is considered reasonable that where sites are meeting or contributing to meeting the housing needs of Crawley, they should take account of the nature of Crawley's housing need. CBC welcomes ongoing positive and effective discussions with Mid Sussex as part of the Plan making process to agree the most appropriate approach this should take. However, CBC maintain that as there is a high housing need arising from Crawley and land is scarce, any development of land immediately adjacent to Crawley should not be used if not able to meet any of Crawley's needs at all. Mid Sussex's physical and policy constraints, and own housing needs, are acknowledged and the district's ability to meet unmet needs |

| Representor/<br>Representation<br>Reference | Name/<br>Organisation              | Policy/<br>Para/ Page<br>No. | Comments   | CBC Response  |
|---|------------------------------------|------------------------------|--|---|
|   |                                    |                              |  | arising from Crawley will form part of the District Plan Review.  |
| Mole Valley                                 | District Cour                      | ncil                         |  |   |
| REP120/334                                  | Mole Valley<br>District<br>Council |                              | Economic growth The constrained land supply position in Crawley means there is also an unmet need for employment land of between 44.6 and 57.6 hectares over the Plan period (it is noted that these figures still need to be refined). The unmet need for employment land is significantly affected by the uncertainty of a possible additional runway at Gatwick Airport and the need to safeguard land for this reason. It is understood that the unmet employment need could be accommodated within this area of safeguarded land in the event that the safeguarding is lifted. We support CBC in seeking to remove the current safeguarding.  It is understood that some of the unmet business need could be met through a new business park at Horley within Reigate and Banstead, Given that the new business park would be unable to accommodate all of the unmet need, it would be helpful to receive clarification on what unmet employment land need that is likely to remain.  There are significant physical and policy constraints on development in the south eastern part of Mole Valley, adjacent to Crawley, which limit the potential for growth in this area. Transport links between Mole Valley and Crawley are weak, mainly comprising rural lanes with limited capacity. The only A-road connections are the A217 and A264/A24. The A217 reduces to a single carriageway north of the CBC boundary and serves only one small settlement (Hookwood) in Mole Valley before continuing north to Reigate. The A264/24 is far from a direct route; the A264 lying to the south of Crawley and connections are also weak, with limited or no bus service in the rural areas of Mole Valley. Gatwick Airport is a major constraint, both in physical terms and in terms of the consequences of air traffic on the southern part of Mole Valley. The south eastern part of Mole Valley is also significantly impacted by flooding (Flood Zones 2 and 3).  For the reasons outlined above, we consider that Mole Valley would be unable to accommodate CBC's unmet employment land needs owing to the identifie | Support for removing safeguarding noted. The council does not consider that the government's draft Aviation Strategy, Aviation 2050, provides a definitive steer as to whether or not the council will be required to safeguard land for a southern runway at Gatwick Airport moving forward. There is a significant need for Strategic Employment Land in Crawley over the Plan period to 2035, which cannot be met within the borough boundary if safeguarding remains in place.  Therefore, the Local Plan makes a commitment to assess, through an Area Action Plan (AAP), how land that has been subject to safeguarding can most appropriately be planned for. The Regulation 19 Local Plan does not therefore retain the safeguarded land designation. It instead designates an AAP. This will enable the potential growth and operational needs of the airport to be properly considered, alongside significant other development needs in Crawley, including employment and housing opportunities; infrastructure needs including a western link road, sustainable transport, and education; environmental, landscape and heritage assets to be protected. Should the evidence demonstrate that part or all of the area previously safeguarded could be used for other purposes, the AAP will fully assess the economic growth potential of the borough in a less constrained scenario. The most appropriate, sustainable locations for economic development within the AAP area will be |

| Representor/<br>Representation<br>Reference | Name/<br>Organisation              | Policy/<br>Para/ Page<br>No. | Comments  | CBC Response  |
|---|------------------------------------|------------------------------|---|---|
|   |                                    |                              | limited available employment land within the south eastern part of the District.  Based on current evidence, we do not believe there is any realistic prospect of Mole Valley contributing to the unmet housing or employment land needs of Crawley.  | assessed and identified as part of the AAP. Prior to the adoption of the AAP, only minor extensions to existing buildings will be permitted in the previously safeguarded area. The EGA also provides a constrained, past trends scenario of 33ha need which is the level of growth the Local Plan plans for. There is an unmet need of 21ha, and ongoing liaison is taking place with RBBC to determine how much of this could be met by the Horley Business Park. The poor connections and transport links from Mole Valley into Crawley are recognised.  |
| REP120/335                                  | Mole Valley<br>District<br>Council | Policy GAT2                  | Gatwick Airport MVDC notes that CBC are considering extending the land safeguarded under Policy GAT2 to match the boundary proposed for Option 3 in Gatwick Airport's Master Plan (subject to resolving the safeguarding issue). Currently, MVDC safeguards a small area of land along Lowfield Heath Road to the north west of the existing runway for airport expansion purposes. The Gatwick Master Plan's proposed expanded boundary includes further land within Mole Valley. Should CBC decide to expand the area of land that is safeguarded, it would be pertinent for MVDC to follow suit and for both CBC and MVDC to safeguard land for the same boundary.  MVDC intends to hold a Regulation 18 consultation on a draft Future Mole Valley Local Plan in October of this year. We will continue to safeguard the existing parcel of land in Mole Valley for airport expansion purposes, unless CBC come to a decision before then to either expand the safeguarded area, or to remove the safeguarding policy entirely. We would be grateful if you would keep us informed on the matter. | Noted. The council does not consider the government's draft Aviation Strategy, Aviation 2050, provides a definitive steer as to whether or not the council will be required to safeguard land for a southern runway at Gatwick Airport moving forward. There is a significant need for Strategic Employment Land in Crawley over the Plan period to 2035, which cannot be met within the borough boundary if safeguarding remains in place. Therefore, the Local Plan makes a commitment to assess, through an Area Action Plan (AAP), how land that has been subject to safeguarding can most appropriately be planned for. Therefore, the Regulation 19 Local Plan does not retain the safeguarded land designation. It instead designates an AAP. This will enable the potential growth and operational needs of the airport to be properly considered, alongside significant other development needs in Crawley, including employment and housing opportunities; infrastructure needs including a |

| Representation Reference Name/ Organisation | Policy/<br>Para/ Page<br>No. | Comments   | CBC Response   |
|---|------------------------------|--|--|
| REP120/333 Mole Valley District Council     |                              | Meeting housing needs MVDC recognises the difficulties in delivering sustainable growth and the challenge of balancing competing environmental, social and economic pressures. We further recognise the physically constrained nature of Crawley. Nonetheless MVDC are concerned that CBC will have an unmet need of approximately 6,475 dwellings over the Plan Period (2020-2035).  Three quarters of Mole Valley is within the Metropolitan Green Belt and is therefore heavily constrained. That includes all of the land adjacent to Crawley. In addition, further constraints include the AONB, a SAC, areas prone to flooding and other environmental constraints. MVDC is currently updating its own Local Plan and based on current assessments it is clear that it will have difficulty meeting its own housing need let alone having any spare capacity.  Crawley is a functional component of the Northern West Sussex Housing Market Area, which includes Horsham, Mid Sussex and a small part of the Reigate and Banstead Council areas. Mole Valley does not form part of the same housing market area.  On this basis, we do not consider that MVDC should be expected to meet any of CBC's unmet housing need. CBC have not to date requested that MVDC accommodate any of its unmet housing need | western link road, sustainable transport, and education; environmental, landscape and heritage assets to be protected. Should the evidence demonstrate that part or all of the area previously safeguarded could be used for other purposes, the AAP will fully assess the economic growth potential of the borough in a less constrained scenario. The most appropriate, sustainable locations for development and infrastructure within the AAP area will be assessed and identified as part of the AAP. Prior to the adoption of the AAP, only minor extensions to existing buildings will be permitted in the previously safeguarded area.  The different Housing Market Area (HMA) boundaries are noted – it is recognised that Mole Valley does not form a part of the main Northern West Sussex HMA. This is supported by the most recent evidence gathered as part of the Northern West Sussex Strategic Housing Market Assessment (NWS SHMA) commissioned jointly by Crawley Borough and Horsham District Councils. However, overlaps between the areas are acknowledged. At this point, Crawley is pursuing opportunities to maximise housing development within its own administrative boundaries, through identification of sites (including small sites within its own ownership) and increasing densities. It is considered Crawley is going as far as it can to meet its own needs within the tight administrative boundaries, and maintaining good quality of life levels for residents, employers and visitors and avoiding negative impacts of 'town cramming'. However, this will not meet the full housing need as |

| Representor/<br>Representation<br>Reference | Name/<br>Organisation | Policy/<br>Para/ Page<br>No. | Comments   | CBC Response  |
|---|-----------------------|------------------------------|--|---|
|   |                       |                              | because of the constraints mentioned above and differences in housing market. It would be helpful if that situation could be acknowledged. Based on current evidence, we do not believe there is any realistic prospect of Mole Valley contributing to the unmet housing or employment land needs of Crawley.  | required by the standard methodology and unmet need will need to be considered by authorities within the housing market area, as part of their Local Plan Review processes, and potentially beyond should this not then be sufficient alone. There is an acknowledgement in the Local Plan Review that properly planned urban extensions to Crawley may come forward through neighbouring authorities' own Local Plans, and these may then seek to meet unmet development needs arising from Crawley.  Mole Valley's physical and policy constraints are acknowledged and will form part of the Mole Valley Local Plan preparation and examination. |
| National Gri                                |                       | T                            | T  |   |
| REP85/201                                   | National Grid         |                              | National Grid has appointed Wood to review and respond to development plan consultations on its behalf.  We have reviewed the above consultation document and can confirm that National Grid has no comments to make in response to this consultation.  Further Advice  National Grid is happy to provide advice and guidance to the Council concerning our networks. If we can be of any assistance to you in providing informal comments in confidence during your policy development, please do not hesitate to contact us.  To help ensure the continued safe operation of existing sites and equipment and to facilitate future infrastructure investment, National Grid wishes to be involved in the preparation, alteration and review of plans and strategies which may affect our assets. Please remember to consult National Grid on any Development Plan Document (DPD) or site-specific proposals that could affect our infrastructure. We would be grateful if you could add our details shown below to your consultation database. |   |

| Representor/<br>Representation<br>Reference | Name/<br>Organisation | Policy/<br>Para/ Page<br>No. | Comments  | CBC Response |
|---|-----------------------|------------------------------|---|--------------|
| Natural Engl                                | and                   |                              |   |              |
| REP/211/939                                 | Natural<br>England    | CD6                          | CD6 Normal Requirements of All New Development We support this policy's requirement to "retain positively contributing trees" as this helps maintain valuable Green infrastructure (GI) assets and key features of the existing ecological network. Which is in line with the National Planning Policy Framework (NPPF) (paragraphs 20. 91. 150. 171. & 181.) and the Government's 25 year environment plan (chapter 3 section 3.i.).  However we advise that, this policy could be used to strengthen requirements of new development to provide biodiversity net gains and Green infrastructure of later policies.  This policy could also be used to introduce a requirement of developments to enhance the natural capital stock of Crawley, in line with the NPPF (paragraphs 170. & 171.) and the Government's 25 year environment plan.  This could be done by adding something akin to the following wording: "g) demonstrate how they will contribute to the multi-functional green infrastructure network while also delivering measureable and robust net gains in biodiversity as set out in policies GI1 and GI 2."  See Annex A for further advice on Natural Capital:  Annex A – Further Advice  Natural capital is a concept which assigns monetary value to natural assets and the ecosystem services they provide, the value of natural capital assets can be from a physical products generated or the value of the service they provide.  Natural capital assets can be any asset which is natural or semi-natural, from street trees to arable fields and even whole habitats such as a woodland.  A single asset may generate is value from a number of sources; for example a woodland has a clear value as a timber product but while the woodland is growing it provides valuable services such as carbon sequestration, recreation, nutrient cycling and air/water quality management.  Incorporating natural capital concepts into the Local Plan will enable more efficient communication of Crawley's needs to developers, using |              |

| Representor/<br>Representation<br>Reference | Name/<br>Organisation | Policy/<br>Para/ Page<br>No. | Comments   | CBC Response |
|---|-----------------------|------------------------------|--|--------------|
|   |                       |                              | the most recent environmental planning terminology. Furthermore having a larger stock of natural capital assets will be only positive for Crawley and its residents/visitors.  The requirement to incorporate natural capital into your Local Plan is driven by the NPPF in paragraphs 170. 171. As well as being a key concept within the Government's 25 year environment plan being ubiquitously mentioned throughout its length.   |              |
| REP/211/940                                 | Natural<br>England    | LC3                          | LC3 Tree and Landscape Character Planting We support the requirement that landscape proposals for residential developments add at least 1 new tree or equivalent soft landscaping feature, is a good way to ensure developments provide GI assets and enhance the existing ecological network, in line with the NPPF and Government's 25 year environment plan the Government's 25 Year Environment Plan However we advise, this requirement to provide at least 1 new tree should be expanded to all developments where practical to maximise enhancements. Furthermore, this policy should also be amended to support planting of native trees to better enhance the existing ecological network. We recommend incorporating the following wording.  "or equivalent soft landscaping, for each new dwelling, of an appropriate native species and planted in an appropriate location." |              |
| REP/211/941                                 | Natural<br>England    | LC4                          | We support the requirement for developments to retain and replace trees, as a good method to protect existing GI assets and preserve the existing ecological network, in line with the NPPF and Government's 25 year environment plan.  We would advise that specific mention of veteran trees could be included within this policy to strengthen their protection.  |              |
| REP/211/942                                 | Natural<br>England    | LC6                          | LC6 High Weald Area of Outstanding Natural Beauty We strongly support the requirements of this policy specifically ensure the qualities and features of the High Weald AONB are protected and enhanced by development. We recommend that this policy could make direct mention of the specific characteristics of the High Weald AONB and could directly reference the High Weald AONB management plan to help further support development which enhances the AONB.  |              |

| Representor/<br>Representation<br>Reference | Name/<br>Organisation | Policy/<br>Para/ Page<br>No. | Comments  | CBC Response |
|---|-----------------------|------------------------------|---|--------------|
| REP/211/943                                 | Natural<br>England    | Policy H2                    | H2 Key Housing Sites  We note that the proposed sites are unlikely to have negative impacts on any designated sites.  However, many of the proposed allocation sites encompass or are in close proximity to ancient woodland parcels. We strongly recommend any such allocations have specific requirements that any proposal must significantly conserve and enhance relevant ancient woodland parcels, in line with the aims of the NPPF (175.) and the Government's 25 year environment plan (1.4).  For example the Forge Wood, Pound Hill allocation looks to contain many parcels of ancient woodland; these should not only be protected but the development should provide enhancement measures such as native species planting to increase connectivity between parcels. |              |
| REP211/944                                  | Natural<br>England    | GI1                          | Gl1 Green Infrastructure  We strongly support the requirements of this policy to conserve and enhance Crawley's Gl network and Gl being afforded "the highest protection".  We also support the requirement of proposals to provide links to and create new Gl.  However, we recommend a change in wording (detailed below) for point vi to strengthen this policy.  "Large All proposals will be required to provide new and/or create links to appropriate green infrastructure where possible."  |              |
| REP211/945                                  | Natural<br>England    | GI2                          | GI2 Biodiversity and Net Gain  We strongly support this policies expectation of all proposals to encourage biodiversity and demonstrate how it will secure Net Gain, which is in line with the NPPF (paragraphs 8. 170. 174. & 175.) and the Government's 25 year environment plan's aims (1.1.).  We support your authority considering financial contributions as an effective method of delivering meaningful Net Gain for proposals which are not achievable on site. We would advise that financial contributions should still deliver like for like net gains.  However, we recommend a change in wording (detailed below) to strengthen this policy.  "All development proposals will be expected to incorporate features to encourage biodiversity where appropriate".    |              |

|  | CBC Response   |
|--|--|
| See Annex A for further advice on Net Gain  Green infrastructure (GI):  GI is a strategically planned and delivered network comprising the broadest range of high quality green spaces and other environmental features.  It should be designed and managed as a multifunctional resource capable of delivering those ecological services and quality of life benefits required by the communities it serves and needed to underpin sustainability. Its design and management should also respect and enhance the character and distinctiveness of an area with regard to habitats and landscape types.  GI includes established green spaces and new sites and should thread through and surround the built environment and connect the urban area to its wider rural landscape. Consequently it needs to be delivered at all spatial scales, accommodating both accessible natural green spaces within local communities and often much larger sites in the wider countryside.  Incorporating GI concepts into your Local Plan will enable effective communication of your Crawley's needs to developers using the most recent environmental planning terminology.  Further information on GI can be found in Natural England's green infrastructure guidance available at:  http://publications.naturalengland.org.uk/publication/35033  GI is a key concept within the NPPF and the requirement to incorporate GI into your Local Plan is driven by the NPPF in paragraphs 20. 91. 150. 171. & 181. As well the Government's 25 year environment plan in chapter 3 section 3.i.  Natural capital  Natural capital is a concept which assigns monetary value to natural assets and the ecosystem services they provide, the value of natural capital assets can be from a physical products generated or the value of the service they provide.  Natural capital assets can be any asset which is natural or semi-natural, from street trees to arable fields and even whole habitats such as a woodland.  A single asset may generate is value from a number of sources; for |  |
|  | See Annex A for further advice on Net Gain  Green infrastructure (GI):  GI is a strategically planned and delivered network comprising the broadest range of high quality green spaces and other environmental features.  It should be designed and managed as a multifunctional resource capable of delivering those ecological services and quality of life benefits required by the communities it serves and needed to underpin sustainability. Its design and management should also respect and enhance the character and distinctiveness of an area with regard to habitats and landscape types.  GI includes established green spaces and new sites and should thread through and surround the built environment and connect the urban area to its wider rural landscape. Consequently it needs to be delivered at all spatial scales, accommodating both accessible natural green spaces within local communities and often much larger sites in the wider countryside.  Incorporating GI concepts into your Local Plan will enable effective communication of your Crawley's needs to developers using the most recent environmental planning terminology.  Further information on GI can be found in Natural England's green infrastructure guidance available at:  http://publications.naturalengland.org.uk/publication/35033  GI is a key concept within the NPPF and the requirement to incorporate GI into your Local Plan is driven by the NPPF in paragraphs 20. 91. 150. 171. & 181. As well the Government's 25 year environment plan in chapter 3 section 3.i.  Natural capital  Natural Capital is a concept which assigns monetary value to natural assets and the ecosystem services they provide, the value of natural capital assets can be from a physical products generated or the value of the service they provide.  Natural capital assets can be any asset which is natural or semi-natural, from street trees to arable fields and even whole habitats such as a woodland. |

|           | Name/        | Policy/<br>Para/ Page | Comments   | CBC Response |
|-----------|--------------|-----------------------|--|--------------|
| Reference | Organisation | No.                   |  |              |
|           |              | NO.                   | woodland is growing it provides valuable services such as carbon sequestration, recreation, nutrient cycling and air/water quality management.  Incorporating natural capital concepts into the Local Plan will enable more efficient communication of Crawley's needs to developers, using the most recent environmental planning terminology. Furthermore having a larger stock of natural capital assets will be only positive for Crawley and its residents/visitors.  The requirement to incorporate natural capital into your Local Plan is driven by the NPPF in paragraphs 170. 171. As well as being a key concept within the Government's 25 year environment plan being ubiquitously mentioned throughout its length  Net Gain  Net Gain can refer to biodiversity net gain, natural capital net gain (also including ecosystem services like provision of clean air, water, natural beauty) or environmental net gain if delivering the full range of goals set out in the Government's 25 year environment plan. It can be delivered within the footprint of a development or at an alternative "offset" location By making it a requirement for all developments in Crawley to achieve net gain it significantly improves the protection to the natural environment and minimises the negative impacts of development.  Net gain also serves as a tool to ensure continuous increases in GI throughout Crawley which increases the natural capital assets of Crawley making the District an even better place to live.  Net gain can be quantified and measured using the DEFRA biodiversity metric 2.0 beta on which more information can be found at: http://publications.naturalengland.org.uk/publication/5850908674228224 Any feedback on the metric should be provided to https://consult.defra.gov.uk/natural-england/the-biodiversity-metric-2-0/ by the end of 2019.  The requirement to incorporate Net gain into your Local Plan is driven by the NPPF in paragraphs 8. 170. 174. & 175. As well as the Government's 25 year environment plan especially in chapter 1 section 1.  Ecological networks |              |
|           |              |                       | complex interactions with each other.  |              |

| Representor/<br>Representation<br>Reference | Name/<br>Organisation | Policy/<br>Para/ Page<br>No. | Comments   | CBC Response |
|---|-----------------------|------------------------------|--|--------------|
|   |                       |                              | These networks can be considered at a variety of scales such as at a landscape scale where larger habitats and species meta-populations are important or at a specific site scale where individual environmental features of a site such as hedges and ponds are important.  By understanding the existing ecological networks that are present throughout Crawley it will enable better protection and enhancement of biodiversity in the District and minimise the negative impacts can developments have on the natural environment.  The requirement to incorporate ecological networks into your Local Plan is driven by the NPPF in paragraphs 170. & 174.  Soils  The Local Plan should give appropriate weight to the roles performed by the area's soils. These should be valued as a finite multi-functional resource which underpins our wellbeing and prosperity. Decisions about development should take full account of the impact on soils, their intrinsic character and the sustainability of the many ecosystem services they deliver.  The plan should safeguard the long term capability of best and most versatile agricultural land (Grades 1, 2 and 3a in the Agricultural Land Classification) as a resource for the future in line with National Planning Policy Framework paragraph 170. |              |
| REP211/946                                  | Natural<br>England    | GI3                          | Gl3 Biodiversity Sites  We support the requirements of this policy to conserve and enhance nationally designated sites, NPPF sites and locally designated sites, in line with the NPPF (paragraphs 8. 170. 174. & 175.) and the Government's 25 year environment plan's aims (1.1.).  We also support the requirement of planning applications to provide habitat and species surveys.  However, we recommend a change in wording (detailed below) to strengthen this policy.  "To ensure a net gain in biodiversity, the following areas will be conserved and enhanced where possible and, furthermore the council will support their designation and management:"   |              |
| REP211/947                                  | Natural<br>England    | SDC1                         | SDC1 Sustainable Design and Construction   |              |

| Representor/<br>Representation<br>Reference | Name/<br>Organisation | Policy/<br>Para/ Page<br>No. | Comments   | CBC Response |
|---|-----------------------|------------------------------|--|--------------|
|   |                       |                              | We strongly support the requirements of this policy for all developments to respond to climate change in line with section 14 of the NPPF and a key concept of the Government's 25 year environment plan.  |              |
| REP211948                                   | Natural<br>England    | SDC3                         | SDC3 Tackling Water Stress  We strongly support this policy's requirements to meet the tighter water efficiency requirements.  However, we strongly recommend a change in wording (detailed below).  "Building Regulations optional requirement for tighter water efficiency, and should, where feasible, achieve a the more advanced target of 100 litres/person/day."  See Annex A for further advice on tackling water stress  Soils  The Local Plan should give appropriate weight to the roles performed by the area's soils. These should be valued as a finite multi-functional resource which underpins our wellbeing and prosperity. Decisions about development should take full account of the impact on soils, their intrinsic character and the sustainability of the many ecosystem services they deliver.  The plan should safeguard the long term capability of best and most versatile agricultural land (Grades 1, 2 and 3a in the Agricultural Land Classification) as a resource for the future in line with National Planning Policy Framework paragraph 170.  Water Stress  Your Authority contains areas of Serious Water Stress as designated by the Environment Agency. For developments in Southern Water Services drinking water supply area Natural England recommends water efficiency polices should be developed to support Southern Water's "Target 100". This target, of 100 litres per person per day by 2040 is needed by Southern Water to avoid the need for water supply options that are likely to damage biodiversity or/and effect protected landscapes. For development in other companies' supply area Natural England support the Environment Agency recommendation of a maximum of 110 litres per person per day. Water efficiency measures will help reduce the current impact of water resources on the natural environment and thereby contribute to more resilient landscapes and |              |

| Representor/<br>Representation<br>Reference | Name/<br>Organisation    | Policy/<br>Para/ Page<br>No. | Comments  | CBC Response  |
|---|--------------------------|------------------------------|---|---|
|   |                          |                              | seas in line with Natural England's conservation 21 and the Governments' aspirations for thriving plants and wildlife. Reducing the water we use will contribute to the Government's 25 Year Environment Plan aspirations for clean and plentiful water and to restore sustainable abstraction in rivers.  Sustainable Drainage Schemes (SuDS) Larger developments should be supported and encouraged to replace antiquated surface drainage systems such as gully pots with SuDS, in accordance with best practice. These SuDS have significantly reduced impacts on surrounding water quality and contribute to Green Infrastructure and natural capital. |   |
| REP211/950                                  | Natural<br>England       |                              | HABITATS REGULATIONS ASSESSMENT (HRA) COMMENTS Natural England concurs with the findings of the HRA Screening report.   |   |
| REP211/049                                  | Natural<br>England       |                              | SUSTAINABILITY APPRAISAL (SA) COMMENTS  Natural England concurs with the findings of the SA scoping report and SA draft report.   |   |
| Network Rai                                 | 1                        |                              |   |   |
| REP145/430                                  | Network Rail             |                              | Thank you for consulting Network Rail on the Crawley Local Plan review.  We note that the plan says that Network Rail is already committed to improving all four rail stations in the Borough (Crawley, Three Bridges, Gatwick and Ifield) over the plan period, with major improvements already underway at Three Bridges Station.  Just to clarify; works haven't begun at Three Bridges, however we are aware of the proposed improvements. We don't have any plans for Ifield Station at this stage. This statement is correct in terms of Crawley and Gatwick improvements.  Other than this, we don't have any comments on the plan at this stage.    | Text amended.   |
| NHS Propert                                 | ty Services              |                              |   |   |
| REP206/916                                  | NHS Property<br>Services | Policy IN1                   | Thank you for the opportunity to comment on the above document. The following comments are submitted by NHS Property Services (NHSPS). Foreword  NHSPS manages, maintains and improves NHS properties and facilities, working in partnership with NHS organisations to create safe, efficient, sustainable, modern healthcare and working environments.   | Policy IN1 has been amended to reflect this comment. However, examples are not listed within the policy text as the risk is that this would have to turn into a comprehensive list. The glossary identifies health facilities as coming under the definition of Infrastructure. |

| Representor/<br>Representation | Name/<br>Organisation | Policy/<br>Para/ Page | Comments  | CBC Response   |
|--------------------------------|-----------------------|-----------------------|---|--|
| Reference                      |                       | No.                   |   |  |
|                                |                       |                       | NHSPS has a clear mandate to provide a quality service to its tenants and minimise the cost of the NHS estate to those organisations using it. Any savings made are passed back to the NHS.  Overview  In April 2013, the Primary Care Trust and Strategic Health Authority estate transferred to NHSPS, Community Health Partnerships and NHS community health and hospital trusts. All organisations are looking to make more effective use of the health estate and support strategies to reconfigure healthcare services, improve the quality of care and ensure that the estate is managed sustainably and effectively.  NHS Property Strategy teams support Clinical Commissioning Groups (CCGs) and Sustainability and Transformation Plan (STP) groups to consider ways the local health and public estate can be put to better use. This includes identifying opportunities to reconfigure the estate to meet commissioning needs, as well as opportunities for delivering new homes (and other appropriate land uses) on surplus sites.  Strategic Policy IN1 (Infrastructure Provision)  NHSPS notes that infrastructure includes 'health' in Paragraph 8.7 of Strategic Policy IN1 (Infrastructure Provision), which seeks to protect existing infrastructure services and facilities 'where they contribute to the neighbourhood or town overall, unless an equivalent replacement or improvement to services is provided or there is sufficient alternative provision in the area.'  The ability to continually review the healthcare estate, optimise land use, and deliver health services from modern facilities is crucial. The health estate must be allowed to develop, modernise or be protected in line with the integrated approaches set out within NHS Health Estate Plans. Planning policies should support this and be prepared in consultation with the NHS to ensure they help deliver estate transformation.  It is important to note that there are separate, rigorous testing and approval processes employed by NHS commissioners to identify unneeded and unsuitable healthcare facilities. | Noted. Health facilities will be eligible for CIL contributions subject to the prioritisation of projects in accordance with the council's CIL governance process. |

| Representor/<br>Representation<br>Reference | Name/<br>Organisation    | Policy/<br>Para/ Page<br>No. | Comments  | CBC Response  |
|---|--------------------------|------------------------------|---|---|
|   |                          |                              | declared surplus, it should be accepted that this provides sufficient evidence that a facility is neither needed nor viable for its current use or other community uses and that adequate facilities, which meet the needs of the local population, are or will be made available. Indeed, whilst an NHS facility may sometimes require a physical replacement, this is not always the case. In some circumstances it would be possible to meet the needs of the local population through existing facilities and IN1 gives provision for this. However, to ensure policy IN1 is sufficiently flexible and supportive of NHS estate management priorities, the following amendment has been suggested; Existing infrastructure services and facilities will be protected where they contribute to the neighbourhood or town overall, unless an equivalent replacement or improvement to services is provided or there is sufficient alternative provision, for that type of infrastructure, (for example health), in the area.  IN1 also rightly identifies the importance of CIL and planning obligations in delivering infrastructure as part of development proposals. NHSPS would request that the Council and other partners work together to forecast the infrastructure and costs required to support the projected growth and development across the borough. A vital part of this is ensuring the NHS continues to receive a commensurate share of s106 and CIL contributions to mitigate the impacts of growth and help deliver transformation plans. |   |
| REP206/917                                  | NHS Property<br>Services | Para. 8.9                    | NHSPS supports Paragraph 8.9, which requires developer contributions to mitigate the impacts of planned growth on existing infrastructure in the area and the recognition of the cumulative impact development can have on infrastructure.  The cumulative impacts of smaller residential developments should continue to be recognised, and health facilities should be put on a level footing with affordable housing and public transport improvements, given their strategic importance, when receiving funds.  NHSPS thanks the Council for the opportunity to comment on the Early Engagement Document and looks forward to working on future rounds of consultation.   | Noted. The council has sought further clarification from the CCGs on the approach to health in terms of developer contributions, and no concerns were raised regarding the use of CIL for health provision. |

| Representor/<br>Representation<br>Reference | Name/<br>Organisation              | Policy/<br>Para/ Page<br>No. | Comments  | CBC Response   |  |  |  |  |
|---|------------------------------------|------------------------------|---|--|--|--|--|--|
| Reigate & Ba                                | eigate & Banstead Borough Council  |                              |   |  |  |  |  |  |
| REP197/824                                  | Reigate & Banstead Borough Council |                              | Economic Growth We note that Crawley is currently updating its Economic Growth Assessment (EGA) and that the needs set out in the draft Local Plan is based on the emerging findings from this ongoing study. At the appropriate time, we would welcome the opportunity to review and input into this study, particularly given the specific economic and employment land issues between our respective areas. We note – at paragraph 9.12 – that this EGA study will also "explore in greater detail the relationship of Horley Business Park in helping to accommodate Crawley's unmet business land needs". In this respect, we would direct you to our existing published evidence on this matter, notably the Strategic Employment Provision Opportunity Study (2016) and the Strategic Employment Site Economic Assessment (Chilmark, 2017). The latter of these studies specifically considers the need for the business park and its scope to meet employment needs from Crawley and other surrounding areas. Given this established, detailed evidence, we are concerned to ensure that any evidence prepared by Crawley has regard to, and is consistent with, its findings. Clearly, it also needs to be recognised that our own employment needs may evolve over the life of any development on the business park. Through the duty to cooperate, we would expect to be directly and closely involved in any evidence that Crawley prepares on this matter and would ask that you provide urgent clarity and confirmation to this effect. It is noted that, given constraints, the draft Plan identifies a potential shortfall in employment land supply over the longer term compared to the latest evidence of needs. In this respect, we appreciate and agree that there will need to be ongoing joint working between ourselves, and other areas within the Gatwick Diamond, on this matter. This is consistent with our own Core Strategy (para 5.5.8) which acknowledges in broad terms that as partners we will "work closelyto deliver the vision of the area as an internationally recognised business | CBC welcomes opportunities to continue ongoing cooperation with RBBC and the EGA evidence has been shared with them for discussions to continue. The EGA recognises that the Horley Business Park is likely to meet some of Crawley's unmet employment floorspace need.  The Local Plan plans for a constrained "past trends" scenario for employment growth which cannot all be accommodated in Crawley, and Policy EC1 has been amended to state that CBC will work with neighbouring authorities to assess the scope to help accommodate Crawley's outstanding business land needs in appropriate and sustainable locations accessible to Crawley. However, the Plan also commits the council to the preparation of a North Crawley Area Action Plan, to consider the potential future needs of the airport alongside other development needs, including employment. Should this determine that some or all of the land currently safeguarded for airport expansion could be available for other uses, then the potential for further employment growth, in a less constrained scenario, will be considered. CBC will liaise with its neighbouring authorities during the preparation of the AAP.  Policy EC5 (previously EC3) (Office Provision) is not seeking to promote office uses over other uses. The EGA identifies need for a minimum 27,200sqm office floorspace, and 103,700sqm industrial floorspace over the Plan period, and the Local Plan sets in place a framework that supports the delivery of both. |  |  |  |  |

| Representor/<br>Representation<br>Reference | Name/<br>Organisation | Policy/<br>Para/ Page<br>No. | Comments  | CBC Response   |
|---|-----------------------|------------------------------|---|--|
|   |                       |                              | potential new strategic employment land; some of which could clearly relate to land in Reigate & Banstead, without any meaningful evidence to support potential deliverability/availability of land, introducing uncertainty for all stakeholders, including communities in Reigate & Banstead. We believe that, at this stage, that Policy EC1 should be limited to a clear commitment to joint working on strategic opportunities, without the specificity on locations outside of Crawley.  Given the potential scale of unmet employment needs arising from the draft Plan, we support in broad general terms, the commitment in Policies EC1 and EC2 to make best use of and intensify existing employment sites. However, we have significant concerns regarding the suggestion in paragraph 9.36 and the questions to Policy EC3 that the employment strategy should "prioritise offices over other types of employment uses", including industrial and distribution.  In our view, such an approach would fail to provide a broad cross section of employment opportunities and is likely to lead to lower skilled, lower value uses being disproportionately "exported" to neighbouring areas. It would also likely displace uses which are genuinely unsustainable transport patterns.  Furthermore, in respect of our own Plan, the proposed Horley Business Park allocation in our own plan (DMP – HOR9) does offer scope to accommodate unmet strategic office needs arising from Crawley but, given the allocation specifies that the site will include only "limited B1b, B1c, B8 and non-B class uses", it offers little scope to meet absorb the greater unmet industrial and warehouse needs. In this context, we are not convinced that it is necessary for Crawley to prioritise offices over other employment uses and we are concerned that doing so would likely lead to significant displaced industrial and warehouse needs which would have no realistic prospect of being met elsewhere across the economic sub-region.  In view of the above, we look forward to engaging with you further in the | The EGA also identifies specific qualitative issues relating to Crawley's office floorspace, with much of the stock not of the quality/type that is sought by the market. This is serving to repress the office market in Crawley's, and there is an opportunity for economic growth if offices of the right quality and type can be delivered.  The policy is, therefore, seeking to encourage the delivery of Grade A offices within the Main Employment Areas. To help achieve this, the policy removes the NPPF requirement that planning applications for office development outside the Town Centre satisfy the sequential test. By removing this requirement for office uses, the Local Plan recognises that the Main Employment Areas are appropriate locations for office uses. In being positive to support high quality office uses, the policy is not seeking to preferentially support office uses at the expense of other business uses. Rather, it is seeking to address an identified qualitative provision issue and provide a supporting framework through which to help achieve this. |
| REP197/826                                  | Reigate &<br>Banstead | Policy GAT1                  | Gatwick Airport and associated issues We note the overarching approach in draft Policy GAT1, which supports the sustainable growth of Gatwick Airport as a single runway, two   | Support noted. Text of para 10.13 to be amended to reference joint working.  |

| Representor/<br>Representation<br>Reference | Name/<br>Organisation              | Policy/<br>Para/ Page<br>No. | Comments  | CBC Response  |
|---|------------------------------------|------------------------------|---|---|
|   | Borough<br>Council                 |                              | terminal airport. This is broadly consistent with our own Core Strategy (Policy CS9) which supports development of Gatwick Airport within the existing boundary and existing legal limits.  We agree that, as set out in GAT1 and paragraph 10.13, it is important that any future growth minimises the impacts of operation of the airport on the local environment and surrounding residents (including in Reigate & Banstead), is supported by appropriate infrastructure and maximises benefits across surrounding authorities. We would welcome reference in GAT1 and its reasoned justification to the importance of joint working with neighbouring authorities and partners across the Gatwick Diamond through existing mechanisms such as Gatwick Officers Group (GOG), to ensure that these shared strategic objectives are achieved for all. |   |
| REP197/827                                  | Reigate & Banstead Borough Council | Policy GAT2                  | With respect to safeguarding (GAT2), we tentatively support maintaining of safeguarded land in order to provide future flexibility; however, we stress that this should not be interpreted as Council support for a new southern runway. We do not have a particular view on the delineation of the boundary.   | Position noted. The council does not consider the government's draft Aviation Strategy, Aviation 2050, provides a definitive steer as to whether or not the council will be required to safeguard land for a southern runway at Gatwick Airport moving forward. There is a significant need for Strategic Employment Land in Crawley over the Plan period to 2035, which cannot be met within the borough boundary if safeguarding remains in place.  Therefore, the Local Plan makes a commitment to assess, through an Area Action Plan (AAP), how land that has been subject to safeguarding can most appropriately be planned for. Therefore, the Regulation 19 Local Plan does not retain the safeguarded land designation. It instead designates an AAP. This will enable the potential growth and operational needs of the airport to be properly considered, alongside significant other development needs in Crawley, including employment and housing opportunities; infrastructure needs including a western link road. sustainable transport, and |

| Representor/<br>Representation<br>Reference | Name/<br>Organisation                       | Policy/<br>Para/ Page<br>No. | Comments   | CBC Response   |
|---|---|------------------------------|--|--|
|   |   |                              |  | education; environmental, landscape and heritage assets to be protected. Should the evidence demonstrate that part or all of the area previously safeguarded could be used for other purposes, the AAP will fully assess the economic growth potential of the borough in a less constrained scenario. The most appropriate, sustainable locations for development and infrastructure within the AAP area will be assessed and identified as part of the AAP. Prior to the adoption of the AAP, only minor extensions to existing buildings will be permitted in the previously safeguarded area. |
| REP197/828                                  | Reigate &<br>Banstead<br>Borough<br>Council | Policy GAT3                  | We strongly support the approach set out in draft Policy GAT3 which seeks to ensure that airport-related parking is not provided outside of the airport boundary and that any additional parking is fully justified. This approach is aligned with policies in our own DMP (TAP2) and reflects the long-standing, cross-boundary approach to the management of parking associated with the airport in order to promote sustainable travel and minimise the adverse impacts which inappropriately located airport car parking can have on host communities.                     | Support noted.   |
| REP197/829                                  | Reigate &<br>Banstead<br>Borough<br>Council | Policy GAT4                  | We support the approach in GAT4 relating to commercial uses within the airport boundary but would welcome recognition of the need to consider impacts on the roles and function of town centres and employment areas beyond Crawley's boundaries which could equally be affected by such development.  | Support noted. Policy GAT4 (now GAT3) to be amended.   |
| REP197/825                                  | Reigate &<br>Banstead<br>Borough<br>Council | Policy TC5                   | Retail and town centres We support the town centre first approach in Policy TC5 which is consistent with national policy and the approach set out in our DMP (Policy RET5). We do however note that, in respect of considering retail impact, the policy narrowly focusses on "the town centre" which we assume to mean Crawley Town Centre. We are concerned that this may exclude consideration of potential impacts on town centres in neighbouring areas, such as Horley, which could arise depending upon the location of any out of centre proposals. We would therefore | Noted. Policy wording and supporting text has been amended to refer specifically to Crawley Town Centre and other centres within the retail catchment.   |

| Representor/<br>Representation<br>Reference | Name/<br>Organisation | Policy/<br>Para/ Page<br>No. | Comments   | CBC Response |
|---|-----------------------|------------------------------|--|--------------|
|   |                       |                              | welcome clarification in the policy or reasoned justification to ensure  |              |
| 555455455                                   | <b>5</b>              |                              | that cross-boundary impacts are properly considered.   |              |
| REP197/822                                  | Reigate &             |                              | Thank you for the opportunity to comment on the Draft Crawley Borough  |              |
|   | Banstead              |                              | Local Plan 2020-35 (June 2019).  |              |
|   | Borough               |                              | We appreciate that some of the key evidence base supporting the Local  |              |
|   | Council               |                              | Plan is still being prepared and, therefore, not available for detailed  |              |
|   |                       |                              | review at this stage of consultation. Our comments below are therefore   |              |
|   |                       |                              | made in this context. We would of course welcome – at the appropriate  |              |
|   |                       |                              | time – the opportunity to input into and comment upon such evidence,   |              |
|   |                       |                              | particularly on matters of shared strategic importance as part of our ongoing obligations under the duty to cooperate. |              |
|   |                       |                              | Housing  |              |
|   |                       |                              | We note the latest position in respect of housing needs and the likely   |              |
|   |                       |                              | scale of unmet needs which could arise from the Crawley Local Plan.  |              |
|   |                       |                              | Clearly, the scale of potential unmet needs is significant (c.6,500 homes  |              |
|   |                       |                              | over a 15 year period); however, we acknowledge the challenges and   |              |
|   |                       |                              | constraints faced by Crawley.  |              |
|   |                       |                              | Reigate & Banstead also faces considerable constraints, including  |              |
|   |                       |                              | significant extent of Green Belt, which limits our own ability to  |              |
|   |                       |                              | accommodate growth. Horley, which is acknowledged as sharing some  |              |
|   |                       |                              | housing market overlaps with Crawley, is particularly constrained by   |              |
|   |                       |                              | large areas of land at risk of flooding both in and around the town.   |              |
|   |                       |                              | Our constrained nature was acknowledged and accepted through our   |              |
|   |                       |                              | adopted Core Strategy (2014) which recognised we were unable to fully  |              |
|   |                       |                              | meet our objectively assessed needs in a sustainable manner, giving  |              |
|   |                       |                              | rise to a shortfall of our own of over 2,000 homes over the plan period.   |              |
|   |                       |                              | As such, whilst we are committed to maximising housing supply, as  |              |
|   |                       |                              | demonstrated through our recent delivery record, and to working  |              |
|   |                       |                              | together to understand how housing needs can be met as fully as  |              |
|   |                       |                              | possible, we are not in a position at this stage to accommodate any of   |              |
|   |                       |                              | the unmet needs which would arise from Crawley. Whilst it is   |              |
|   |                       |                              | appreciated that our Core Strategy recognises that migration between   |              |
|   |                       |                              | our respective areas (and beyond) would continue and be facilitated  |              |
|   |                       |                              | within our requirement of 460 homes per annum, we would reiterate that   |              |
|   |                       |                              | there is no specific quantified allowance for Crawley's unmet needs  |              |
|   |                       |                              | within our adopted plan. We would welcome additional clarity in  |              |

| Representor/<br>Representation<br>Reference | Name/<br>Organisation                       | Policy/<br>Para/ Page<br>No. | Comments   | CBC Response |
|---|---|------------------------------|--|--------------|
|   |   |                              | paragraph 2.31 to acknowledge that the new neighbourhoods currently under construction around Horley are meeting Reigate & Banstead's own housing needs; as currently drafted and read in the context of the preceding paragraph, it could be interpreted otherwise. With respect to our housing markets, we would welcome additional clarification within paragraph 12.39 to more accurately reflect the relationships which exist between our respective areas. Whilst we acknowledge and agree that, as set out earlier in the document (paragraph 2.27), there are some overlaps between the housing markets of Reigate & Banstead (which is within an East Surrey HMA) and Crawley (within the Northern West Sussex HMA), these links are localised, particularly to our southernmost settlement of Horley which shares some characteristics of the NWS HMA but is fundamentally separated from it. As drafted, paragraph 12.39 could be interpreted as suggesting a much greater degree of interaction between our housing markets than the evidence supports.  Given the likely scale of unmet need, we welcome and support the commitment in Policy H1 to consider all reasonable opportunities for housing development and the expression of the housing requirement as a minimum figure. Allied to this, we also strongly support the proposed application of minimum density ranges (Policy CD4) to all new development to support the most effective use of Crawley's constrained supply of land within the built up area. This approach is broadly consistent with the "urban areas first" strategy set out in our own Core Strategy. |              |
| REP197/823                                  | Reigate &<br>Banstead<br>Borough<br>Council | Policy H8                    | Gypsies, Travellers and Travelling Showpeople Through our own Development Management Plan (DMP), we have sought to meet full need identified in our latest Gypsy & Traveller Accommodation Assessment, including those households who meet the equalities definition but not necessarily the planning definitions within the Planning Policy for Traveller Sites. It is our expectation that our partners across Surrey and the Gatwick Diamond will seek to do likewise through their emerging Plans in order to ensure the needs of this group are properly planned for. The proposed allocations within our DMP, including provision on sustainable urban extensions, are capable of meeting our pitch and plot   |              |

| Representor/<br>Representation<br>Reference | Name/<br>Organisation       | Policy/<br>Para/ Page<br>No. | Comments   | CBC Response   |
|---|-----------------------------|------------------------------|--|--|
|   |                             |                              | needs over the plan period in full; however, there is no surplus available to accommodate unmet needs from elsewhere.  We note the latest evidence that there is no immediate need for gypsy and traveller sites within Crawley, but that a need for 10 pitches later in the plan period is likely due to household formation. It is noted that the draft Plan proposes to meet this potential need in full through the allocation of a reserve site and we strongly support this positive approach to planning for future needs. We believe that it is important that this allocation is maintained to provide flexibility, particularly the plan acknowledges that local constraints result in "limited opportunities for Gypsies, Travellers and Travelling Showpeople to bring forward sites themselves".  |  |
| Rusper Paris                                | h Council                   |                              |  |  |
| REP183/705                                  | Rusper<br>Parish<br>Council | Policy H3g                   | Rusper Parish Council would like to comment on your Local Plan Review as follows:  Policy H3g: Urban Extensions Rusper Parish Council has concerns about the suitability of this policy in relation to Rusper for the following reasons:  Your plan states that the Crawley character is a compact town within a countryside setting. If development to the west takes place the countryside would be harmed. This would impact the wellbeing of both Rusper and Ifield residents who enjoy open access direct to the countryside.  This area of countryside is an important habitat.  More information is required for the proposed Western Relief road. If this travels through Rusper the impact would be devastating to the countryside, homes and life quality of residents. Rusper Parish Council would ask to be involved in the development of this.  Expansion into Rusper would impact heavily on the character of Rusper, the lifestyle of its residents and its infrastructure.  Rusper Parish Council would propose an addition to this policy that if expansion to the west is proposed that the impact assessment takes into account the effect of development here on Rusper, considering the combined effects of Kilnwood Vale and Land North of Horsham. | Comments noted. The land promoted by Homes England is located within Horsham and will be considered as part of the Horsham District Plan review (including being assessed as part of their Sustainability Appraisal and other supporting evidence documents and subject to public consultation and independent examination). The Horsham Local Plan Review timetable can be found at:  https://beta.horsham.gov.uk/planning/planning-policy/local-development-scheme However, the Crawley Local Plan Review acknowledges that development on the edges of Crawley's administrative boundaries has taken place over the years to varying degrees of involvement, and agreement, of Crawley Borough Council. In such cases, much of the impact on infrastructure and strategic facilities and services falls on Crawley.  Whilst Crawley Borough Council is not able to direct development outside of its administrative area, Crawley's proposed draft policy on urban extensions seeks to establish the expectations |

| Representor/<br>Representation<br>Reference | Name/<br>Organisation | Policy/<br>Para/ Page<br>No. | Comments  | CBC Response  |
|---|-----------------------|------------------------------|---|---|
|   |                       |                              | Please note that expansion to the west of Crawley does not accord with the emerging Rusper Neighbourhood Plan, which can be viewed here: <a href="https://rusper-np.org.uk/regulation-14-rusper-neighbourhood-pre-submission-plan">https://rusper-np.org.uk/regulation-14-rusper-neighbourhood-pre-submission-plan</a> Rusper Parish Council would appreciate being part of any discussions that take place surrounding expansion to the west or a relief road.   | of the council should an urban extension or proposed development come forward on the borough's administrative boundaries. Furthermore, Crawley Borough Council is working closely with its neighbouring authorities to consider the unmet needs of Crawley over the Plan period, including working with Horsham District Council in respect of considering the promotion of the land to the west of Crawley by Homes England. |
| Southern W                                  | ater                  |                              |   |   |
| REP131/365                                  | Southern<br>Water     | Policy IN1                   | Southern Water supplies potable water to the majority of the urbanised area of Crawley Borough. In this regard, please find our responses to consultation questions in respect of specific policies set out below.  Strategic Policy IN1 – Infrastructure Provision (p84)  Is the approach taken by this policy in respect of the infrastructure demands arising from development, and direct impacts of development on infrastructure, appropriate and justified?  This policy is both appropriate and justified, as it is important to ensure that there is adequate water supply infrastructure to serve new development in order to ensure the level of service to existing customers is not adversely impacted.  Are there ways in which the policy can/should provide further clarification regarding the relationship between different types of developer contributions?  Network reinforcement, required as a result of new development, is funded through the new infrastructure charge, introduced in April 2018. There is currently a charge to developers of £200 per property, however this charge is waived for water efficient development. Details can be found on our website https://www.southernwater.co.uk/infrastructure-charges. NB charges are reviewed annually. | Support noted.  |
| REP131/366                                  | Southern<br>Water     | Policy IN2                   | Policy IN2 – The Location and Provision of New Infrastructure (p85)  → Is this policy justified and necessary?  This policy is both appropriate and justified, as it is important to ensure that new or improved water supply infrastructure can be provided as   | Support noted.  |

| Representor/<br>Representation<br>Reference | Name/<br>Organisation | Policy/<br>Para/ Page<br>No. | Comments  | CBC Response   |
|---|-----------------------|------------------------------|---|----------------|
|   |                       |                              | required during the lifetime of the Local Plan. This will help to ensure timely provision of additional capacity to meet the demand arising from new and existing development.  |                |
| REP131/367                                  | Southern<br>Water     | Policy H2                    | Strategic Policy H2 – Key Housing Sites (p140) For information purposes, we would highlight that our assessment of the proposed development sites revealed that there are pipelines under the following sites that will need to be taken into account when designing the proposed developments; Forge Wood, Pound Hill Zurich House, East Park Upper Floors, 7 – 13 The Broadway & 1 - 3 Queens Square, Northgate, Crawley Breezehurst Drive Playing Fields, Bewbush 102 – 112 London Road & 2 – 4 Tushmore Lane 116 – 136 London Road Oak Tree Filling Station, 114 London Road Telford Place, Three Bridges County Buildings Land North of the Boulevard Crawley College Easements would be required, the width being dependent on existing pipe sizes and depths. Any easement should be clear of all proposed buildings and substantial tree planting. Developers of these sites should contact Southern Water for further information. | Noted.         |
| REP131/368                                  | Southern<br>Water     | Policy SDC1                  | Strategic Policy SDC1 – Sustainable Design and Construction (p180)  Do the minimum Energy and Water requirements for BREEAM  'Excellent' represent an appropriate standard for new non-domestic buildings? If not, what (if any) benchmark or requirement should be used?  Southern Water supports the council's aim to require minimum BREEAM 'Excellent' standards for water for non-domestic buildings.  | Support Noted. |
| REP131/369                                  | Southern<br>Water     | Policy SDC3                  | Strategic Policy SDC3 – Tackling Water Stress (p186)  → Is the 'optional' building regulations standard for water efficiency in new dwellings still appropriate and justified in Crawley?  Crawley is within an area of serious water stress, as identified by the Environment Agency. It is therefore appropriate to apply the optional  | Support Noted. |

| Representor/<br>Representation<br>Reference | Name/<br>Organisation | Policy/<br>Para/ Page<br>No. | Comments  | CBC Response         |
|---|-----------------------|------------------------------|---|----------------------|
|   |                       |                              | building regulations standard of 110 l/p/d water efficiency for new development as a minimum standard. Southern Water is encouraging developers to meet or exceed this standard by waiving the new connection charge for water efficient development (https://www.southernwater.co.uk/infrastructure-charges)  → Is it reasonable and appropriate to set a more advanced aspirational target of 100 or 80 litres/person/day?  Southern Water supports this approach as it aligns with our own 'Target 100' water efficiency programme. Target 100 is our long-term plan to reduce daily water consumption to 100 litres per person by 2040, with a mid-term target of 120 litres by 2025 (from current consumption rates of around 129 litres). In turn, Southern Water plans to reduce the amount of water lost through leakage from our pipes by 15% by 2025 and by 40% by 2050.  In addition, higher standards of water efficiency in new development will equate to greater long term sustainability — with the potential to delay or reduce the need to increase abstraction or find new sources of water supply, which in turn will help to minimise impacts on the environment and save customers' money.  We would add that in conjunction with measures to improve water efficiency, the policy should also seek to protect existing water resources, by ensuring new development does not have an unacceptable impact on the quality and potential yield of ground and surface water sources.  → Is it appropriate and reasonable for the Policy to anticipate any future tightening of water efficiency standards by the government in relation to new dwellings?  Scientific research around climate change and its predicted impacts is continuously evolving, and in tandem with this is an ongoing requirement to increase water supplies to meet the needs of a growing population. It is therefore important to ensure that water efficiency policies can quickly adapt to any changes to the predicted future availability of water in the environment. Southern Water therefore supports the council's app | Policy SDC3 amended. |

| Representor/<br>Representation<br>Reference | Name/<br>Organisation | Policy/<br>Para/ Page<br>No.    | Comments  | CBC Response   |
|---|-----------------------|---------------------------------|---|--|
|   |                       |                                 | → Are the BREEAM requirements in respect of new non-residential buildings and extensions/ changes of use appropriate and justified? It is important that not only residential, but all new development should be required to meet higher standards of water efficiency. Without a comprehensive approach, it will be more difficult to achieve meaningful savings.  |  |
| Sport Englar                                | nd                    |                                 |   |  |
| REP150/450                                  | Sport<br>England      | 1.14                            | Thank you for inviting Sport England to review the draft local plan. Sport England is current working with Crawley Borough Council (CBC) on the Playing Pitch Assessment and Indoor Sports Study which are mentioned in 1.14 page 11 of the draft local plan (DLP). The current documents which are referenced in the Background Studies and Evidence Base Documents (pages 209 – 213), i.e. The Crawley PPG 17 Open sport and Recreation Assessment (2008), <i>The</i> Crawley Playing Pitch Strategy for Outdoor Sports (2005) and the <i>Crawley Playing Pitch Assessment</i> (2013), are in my opinion not sound. It is anticipated that the joint work we are doing with CDC will be completed in Spring 2020 and will ensure that Crawley has a sound evidence base for sport.  An advantage of carrying out the work following the Sport England methodology is that it advises that annual reviews of the studies known as Stage E meetings which will assist in the monitoring and review. | Noted. The Playing Pitch Strategy and Indoor and Outdoor Sports Facilities Strategy are underway, alongside the Open Space, Sport and Recreation Study. Sport England's involvement is welcomed. |
| REP150/451                                  | Sport<br>England      | Vision                          | Sport England supports Crawley's vision, in particular that <i>Crawley's</i> parklands and open spaces, its sporting, and leisure facilities along with its cultural offer will be enhanced, for the benefit of local people and visitors. The council is to be commended for making such a bold statement on the commitment of enhancing the area with sporting and leisure facilities.  | Support noted  |
| REP150/453                                  | Sport<br>England      | Wellbeing & Communities page 33 | Sport England supports the aims set out in the Wellbeing & Communities on page 33 of the DLP.   | Support noted  |
| REP150/452                                  | Sport<br>England      | Policy SD2                      | I would like to make a couple of observations on Strategic Policy SD2: Enabling Healthy Lifestyles and Wellbeing. Sport England & Public Health England's Active Design guidance <a href="http://www.sportengland.org/facilities-planning/planning-for-">http://www.sportengland.org/facilities-planning/planning-for-</a>  | Reference to the Sport England and Public Heath Active Design guidance has been referenced in the Reasoned Justification supporting the Policy (para. 3.16). This has                            |

| Representor/<br>Representation<br>Reference | Name/<br>Organisation | Policy/<br>Para/ Page<br>No. | Comments   | CBC Response  |
|---|-----------------------|------------------------------|--|---|
|   |                       |                              | sport/planning-tools-and-guidance/active-design/ sets out established guidance on how the design and layout of new developments can be planned to make communities more active and healthier and some of the principles in this guidance could be referenced in the policy. This is in line with Section 8 promoting healthy and safe communities in the revised NPPF.  The policy or the supporting text could also make reference to the expectation that development will accord with the guidance in the Essex Design Guide. The latest review of the guide: <a href="https://www.essexdesignguide.co.uk">https://www.essexdesignguide.co.uk</a> which covers the full range of residential urban design guidance matters has embedded Active Design principles throughout the guidance. The supporting text to the policy should refer to the Essex Design Guide and/or the Active Design | included setting out the "Ten Principles of Active Design" and providing the weblink.  The principles in Essex guide will be considered to be incorporated into the Urban Design SPD Review where useful and relevant. Reference has been made to this, including the link, in the Reasoned Justification supporting the Policy (para. 3.16). |
| REP150/454                                  | Sport<br>England      | Policy CD2<br>& CD3          | guidance to signpost applicants to detailed advice.  Again, with reference to Strategic Policy CD2: Making Successful Places: Principles of Good Urban Design and Strategic Policy CD3: Local Character and Design of New Development, I believe the inclusion of Active Design, as mentioned above will strengthen these policies.  | Comment noted. Reference to 'active travel' has been included into Policy CD2g).  |
| REP150/455                                  | Sport<br>England      | Policy CD3                   | With regards to Strategic Policy CD3: Local Character and Design of New Development, Sport England produced specialist design guidance many years ago to ensure that all sections of the community could easily access every type of sports building: <a href="https://www.sportengland.org/media/4508/accessible-sports-facilities-2010.pdf">https://www.sportengland.org/media/4508/accessible-sports-facilities-2010.pdf</a> I would advise that this document is referenced as a design document.  | Detailed design guidance can be considered later as part of any review of the Crawley Urban Design SPD.   |
| REP150/456                                  | Sport<br>England      |                              | Sport England is supportive of principles in the <i>Open Space, Sport and Recreation</i> section. This will be better underpinned when the new studies mentioned at the beginning are completed and adopted.   | Support for policies OS1 – OS3 in relation to Open Space, Sport and Recreation noted. The study review is expected to be completed by mid-2020.   |
| REP150/457                                  | Sport<br>England      | Policy OS1                   | Strategic Policy OS1: Open Space, Sport and Recreation, is basically from the NPPF paragraph 97, but I welcome the final paragraph of the policy: Whilst a site may be surplus to requirements as open space it may still be of environmental or cultural value; or the site's development may have unacceptable visual or amenity impact, or adversely affect its wider green infrastructure functions, including for climate change  | Support Noted.  |

| Representor/<br>Representation<br>Reference | Name/<br>Organisation | Policy/<br>Para/ Page<br>No. | Comments  | CBC Response   |
|---|-----------------------|------------------------------|---|--|
|   |                       |                              | mitigation. Therefore, applicants should also carefully consider the character and other environmental policies in the Plan. I would also suggest that the site should be tested in the market place to gauge interest from other sports and community groups to use the site, but the valuation should be for D2 use, not the hope value of the site.  |  |
| REP150/458                                  | Sport<br>England      | Policy OS2                   | Sport England supports Strategic Policy OS2: Provision of Open Space and Recreational Facilities.   | Support noted  |
| REP150/459                                  | Sport<br>England      |                              | Sport England supports Crawley's <i>Economic Growth &amp; Social Mobility</i> vision as set out on page 88. I would like CBC to consider the following when assessing uses within employment land:  Sport makes a huge contribution to the lives of individuals, to the economy and to society. Sport England has undertaken research to examine the economic value of sport in England. The main conclusions are:  In 2010, sport and sport-related activity generated Gross Value Added (GVA) of £20.3 billion – 1.9% of the England total. This placed sport within the top 15 industry sectors in England and larger than sale and repair of motor vehicles, insurance, telecoms services, legal services and accounting  Sport and sport-related activity is estimated to support over 400,000 full-time equivalent jobs – 2.3% of all jobs in England. Sport also generates a range of wider benefits, both for individuals and society.  The benefits of playing sport include the well-being/happiness of individuals taking part, improved health and education, a reduction in youth crime, environmental benefits, stimulating regeneration and community development, and benefits to the individual and wider society through volunteering  Consumption of sport benefits include the well-being/happiness of spectators, and the national pride/feel good factor through sporting success/achievement.  Sport England's Economic Value of Sport – Local Model (updated Nov 2015)  All local authorities in England can demonstrate how sport benefits their economy using our new Economic Value of Sport – Local Model.  The model produces area based (local authority, county sport partnership and local enterprise partnership) estimates on sports' | Noted. The Local Plan recognises that the sport and recreation industry makes an important contribution to the Crawley economy. This is reflected in the Economy Chapter of the plan which specifically designates Broadfield Stadium and K2 Crawley as a Main Employment Area.  Within the Main Employment Areas, the Local Plan applies a flexible approach that supports a range of economic growth, including through commercial sport and leisure. The Plan also recognises that Crawley Town Centre itself provides an important commercial recreational and leisure offer, and also provides flexibility for commercial sport/recreational uses at Manor Royal Business District where these are of a scale and function that supports, and does not undermine, its established business role and function. |

| • | lame/<br>Organisation | Policy/<br>Para/ Page<br>No. | Comments  | CBC Response |
|---|-----------------------|------------------------------|---|--------------|
|   | Organisation          | _                            | contribution to the local economy in the form of business output (GVA) and jobs plus wider benefits like health. I am attaching a copy of the model for Crawley Borough Council which can be found at https://www.sportengland.org/research/benefits-of-sport/economic-value-of-sport/ Some of the key headlines for the Crawley are: It is estimated that there are 852 jobs created as a result of participation in sport in the District at GVA of £31.1m https://www.sportengland.org/our-work/partnering-local-government/tools-directory/economic-value-of-sport-local-model/ The total direct economic value of sport to the District as whole is £50.3m with a total employment of 1289 people. This is interesting because referring to nomis http://www.nomisweb.co.uk/reports/lmp/la/1946157342/report.aspx, they suggest that the latest figures indicate that 1,250 people were employed in the Arts, Entertainment and Recreation Industry (section) in 2017. This equates to 1.3% of the working population, which is the same number as people employed in the Electricity, Gas Steam and Air Condition Supply and more than employed within Water Supply, Sewage Waste Management and remediation Activates, Real Estate and Other Service Activities. Non-participation GVA of sport (spectating, gambling etc.) is estimated to be £18.2m, creating 437 jobs. Another benefit of sport is the £49.4m in health savings, £11.9 in volunteering and a further £5.9m in wider spending. Another impact which should be considered is sport's education and mentoring programs for young people which are continually highlighted for their success in engaging with low achievers at school and equipping them with jobs and qualifications, which other employment sectors have not been able to achieve: https://www.sportengland.org/research/benefits-of-sport/social-value-of-sport/ |              |
|   |                       |                              | It is Sport England's contention that the Crawley Borough Plan should consider D2 sports uses, e.g. fitness clubs, gyms, climbing centres and five aside centres, to be acceptable on employment sites, as they do create sustainable employment opportunities and provide work   |              |

| Representor/<br>Representation<br>Reference | Name/<br>Organisation       | Policy/<br>Para/ Page<br>No. | Comments   | CBC Response   |
|---|-----------------------------|------------------------------|--|--|
|   |                             |                              | experience and qualifications in cases for the less academically inclined.  When sports facilities are designed in as part of an employment park e.g. Wolverhampton Business Park or Harwell Science Park, it creates a better and more sustainable working environment and therefore an attractive area for business to locate in or relocate to.  It should also not be overlooked that there are usually more employment opportunities generated through a commercial gym, e.g. David Lloyd Gyms or commercial football like Football First, or a gymnastics club D2 use, than a 500,000m2 B8 use.  In conclusion, Sport England wishes the Crawley Borough Plan to acknowledge that commercial sports (not retail) are a Bona Fide use on Industrial and Business parks creating employment as well as inputting into the local economy. Therefore, they should be treated like any other business when applying for planning permission for change of use or new development on sites covered in this Plan.  I trust that my suggestions and comments will be given due consideration. However, if you require any clarification on any of the issues raised, please do not hesitate to contact me. |  |
| Surrey Coun                                 | ity Council                 |                              |  |  |
| REP147/434                                  | Surrey<br>County<br>Council | Para. 6.1 –<br>6.4           | Our heritage comments reflect SCC's position as archaeological advisors to Crawley Borough Council (CBC).  Heritage  We would strongly recommend revisiting the introductory section (paragraphs 6.1 – 6.4), which misunderstands the archaeology of the area and omits key periods including the Palaeolithic, Mesolithic, Roman and Medieval. CBC could consult SCC or the WSCC Historic Environment Record (HER) in order to have this section drafted more accurately.  Part of the section also relies on the Borough's 2008 Heritage Strategy however, apart from providing HER access, this relationship with WSCC for archaeological advice has now been dissolved and advice is now sought from an external provider on a case-by-case basis. As a result, there is a lack of strategic coverage for archaeology; the Local Plan could be more robust on its archaeological position and policy   | This has been redrafted to provide a more accurate summary of Crawley's archaeology. Policy HA7 has been added to provide specific coverage of archaeological heritage assets. |

| Representor/<br>Representation<br>Reference | Name/<br>Organisation       | Policy/<br>Para/ Page<br>No. | Comments  | CBC Response  |
|---|-----------------------------|------------------------------|---|---|
|   |                             |                              | statements to ensure the Borough remains compliant with national planning policy and guidance.  |   |
| REP147/435                                  | Surrey<br>County<br>Council | Policy HA1                   | Strategic Policy HA1: Heritage Assets In order to set out the clear operation of the policy in practice, the policy itself should specify in what circumstances a Heritage Impact Assessment or an archaeological Desk Based Assessment would be required. It is also not made clear why Historic England "Level 2" is the minimum acceptable level of recording structures: this determination should be made on a case-by-case basis, and this level of recording is not appropriate for archaeological heritage assets - which is not clarified. In addition, Scheduled Ancient Monuments and Other Assets should be given their own specific archaeological policy to better accommodate their individual special requirements. This would provide clarity for developers and residents in line with Crawley's other Heritage Assets listed in the policy.  In response to the five questions posed on p.71, our responses are as follows:  1. Yes.  2. Natural environment heritage assets such as Ancient Woodland, Veteran Trees and Hedgerows should be added to the list to ensure that should development proposals affect these features, they can be considered for their heritage value within written assessments, as well as their environmental contribution.  3. The policy does not adequately reflect national planning policy as the archaeological coverage is thin and conflated with Heritage Impact Assessments.  4. No comments.  5. The requirements for the production of an archaeological assessment should be set out more clearly as we've outlined above and as they are in the validation documents. | The policy text and Reasoned Justification in relation to recording have been amended to clarify that the recording level/scheme of investigation must be agreed with the council. Policy HA7 has been added to provide specific coverage of archaeological heritage assets. Text added to the Reasoned Justification of HA1 acknowledging that Ancient Woodland/Veteran Trees can have or contribute to heritage significance and should be considered as part of HIA where appropriate, even though other strong protections may also be applicable. See additional policy HA7 in respect of archaeology. |
| REP147/436                                  | Surrey<br>County<br>Council | Policy HA4                   | Strategic Policy HA4: Listed Buildings and Structures and Strategic Policy HA5: Locally Listed Buildings Strategic policy HA4 and HA5 both demonstrate a requirement to record Listed Buildings and Locally Listed Buildings to Historic England "Level 4" should demolition be proposed. However, similar to strategic policy HA1, further justification of this is required as this is usually a  | The policy text in each case has been altered to state instead that the scheme of investigation is to be agreed with the council and proportionate to the importance of the asset and the nature of the impact, in line with NPPF para. 199.  |

| Representor/<br>Representation<br>Reference | Name/<br>Organisation       | Policy/<br>Para/ Page<br>No. | Comments   | CBC Response  |
|---|-----------------------------|------------------------------|--|---|
|   |                             |                              | determination that should be made on a case-by-case basis. In response to question 3 on p.76, there is no specific need to include Listed Buildings provisions where demolition is required as these can be dealt with through the Conservation Area process or Listed Buildings legislation and guidance.   | Demolition of an unlisted building in a Conservation Area requires planning permission, CA consent no longer applying in England. Provisions in respect of Listed Buildings have been amended to refer to 'substantial loss or harm' for consistency with the NPPF, enabling the decision-maker to weigh impacts in relation to the benefits or justification of a proposal.  |
| REP147/437                                  | Surrey<br>County<br>Council | Policy HA6                   | Strategic Policy HA6: Historic Parks and Gardens In response to question 1 on p.77, as Crawley has no nationally Registered Parks and/or Gardens, we would question whether this policy is necessary. Instead, we suggest that Strategic Policy HA3 could be amended and reinforced to include the class of locally-significant sites that Strategic Policy HA6 is designed to cover.  | Noted. However, we believe that the ASLC designation and the Historic Parks and Gardens designation are sufficiently different to justify distinct policies. The risk of consolidating them into a combined policy is that the policy may either become too vague, or too unwieldy.   |
| REP147/438                                  | Surrey<br>County<br>Council |                              | Early Years Education Provision Our Early Years comments are based on the vast majority of new housing to be delivered through the new Forge Wood neighbourhood in the north east of the borough. There are 2 full day care nurseries within 1.1 miles of the West Sussex/Surrey border in the north eastern area of Crawley. There are 6 other settings in this area which are extended day care provisions that offer a combination of different sessions running between 8am – 3pm. Early Years census information indicates that our full day care settings (8am-6pm) in the north east of Crawley were running at an average of 50% full in January 2019. Therefore there is potential capacity to accommodate additional children within a full day care setting. Most of the extended day care settings (9am-3pm) in the same area are operating at near capacity. There is sufficient childcare for extended day care at this current time but the settings could not withstand any additional pressure from development close by. Therefore SCC would expect any developer to contribute towards early years provision should any development within Crawley generate an additional need. | The Forge Wood neighbourhood already has planning permission and includes provision for Early Years Education as part of the Community Centre which will be delivered as part of the development.  More widely developer contributions can be sought towards Education facilities as part of a planning permission. This could be in the form of CIL or S106. The position set out in the Planning Obligations Annex for the draft Regulation 19 consultation Local Plan review document is to seek S106. |
| REP147/433                                  | Surrey<br>County<br>Council |                              | Highways Our highways comments concern the A23 and B2036, two of the main roads running through Crawley into Surrey.   | The Transport strategy and modelling is to be updated and will assess the cumulative  |

| Representor/<br>Representation<br>Reference | Name/<br>Organisation | Policy/<br>Para/ Page<br>No. | Comments   | CBC Response   |
|---|-----------------------|------------------------------|--|--|
|   |                       |                              | The plan includes about 1400 dwellings within the Pound Hill North and Forge Wood ward located west of the B2036. Such development at Pound Hill North and Forge Wood would have an impact on the B2036 which crosses into Surrey at Horley up to the junction with the A23 at the Chequers junction north of Horley. The enhanced employment opportunities at Manor Royal would also lead to additional traffic on the A23, with impacts at the Chequers junction north of Horley. Any development proposals would have to include an assessment of vehicle movements on the B2036 and A23 into Reigate and Banstead. Furthermore, wider Transport Assessment should take place before committing to strategic sites. The process should include the cumulative assessment of committed developments in southern Reigate and Banstead, Mole Valley and Tandridge along with any known implications of the Gatwick expansion proposals.  | impacts of planned developments beyond Crawley. Liaison with SCC will form part of this work.  The Forge Wood development is already permitted and under construction with over 1000 properties already occupied.  |
| Thames Wat                                  | ter                   |                              |  |  |
| REP22/059                                   | Thames<br>Water       | 5.18                         | We support paragraph 5.18. We recognise the environmental benefits of trees and supports increased tree planting. However, in order for the public sewers and water supply network to operate satisfactorily, trees, and shrubs should not be planted over the route of the sewers or water pipes.   | Support noted. For clarity, this paragraph has been repeated in the supporting text to the tree replacement policy (now Policy DD6).   |
| REP22/057                                   | Thames<br>Water       | Policy IN1                   | General wastewater [and water supply] infrastructure comments  We support Policy IN1 in principle, but consider that it should be improved in relation to water supply and wastewater/sewerage infrastructure.  Thames Water seeks to co-operate and maintain a good working relationship with local planning authorities in its area and to provide the support they need with regards to the provision of water supply and sewerage/wastewater treatment infrastructure.  Water and wastewater infrastructure is essential to any development. Failure to ensure that any required upgrades to the infrastructure network are delivered alongside development could result in adverse impacts in the form of internal and external sewer flooding and pollution of land and water courses and/or low water pressure.  A key sustainability objective for the preparation of Local Plans and Neighbourhood Plans should be for new development to be co-ordinated with the infrastructure it demands and to take into account the | 'In Principle' Support Noted. See comments below. The council has commissioned an updated Water Cycle Study in conjunction with neighbouring authorities to provide a clearer view of infrastructure requirements for water supply and sewage which are likely to arise over the Local Plan period, and of the deliverability of the growth strategy set out in the Local Plan. Amendments have been made to Policies IN1 and H3g in respect of the phasing of infrastructure in relation to development. It is noted that concerns regarding the phasing of |

| Representor/<br>Representation<br>Reference | Name/<br>Organisation | Policy/<br>Para/ Page<br>No. | Comments  | CBC Response  |
|---|-----------------------|------------------------------|---|---|
|   |                       |                              | capacity of existing infrastructure. Paragraph 20 of the revised National Planning Policy Framework (NPPF), July 2018, states: "Strategic policies should set out an overall strategy for the pattern, scale and quality of development, and make sufficient provision for infrastructure for waste management, water supply, wastewater" Paragraph 28 relates to non-strategic policies and states: "Non-strategic policies should be used by local planning authorities and communities to set out more detailed policies for specific areas, neighbourhoods or types of development. This can include allocating sites, the provision of infrastructure"  Paragraph 26 of the revised NPPF goes on to state: "Effective and ongoing joint working between strategic policy-making authorities and relevant bodies is integral to the production of a positively prepared and justified strategy. In particular, joint working should help to determine where additional infrastructure is necessary"  The web based National Planning Practice Guidance (NPPG) includes a section on 'water supply, wastewater and water quality' and sets out that Local Plans should be the focus for ensuring that investment plans of water and sewerage/wastewater companies align with development needs. The introduction to this section also sets out that "Adequate water and wastewater infrastructure is needed to support sustainable development" (Paragraph: 001, Reference ID: 34-001-20140306). It is important to consider the net increase in water and wastewater demand to serve the development and also any impact that developments may have off site, further down the network. The new Local Plan should therefore seek to ensure that there is adequate water and wastewater infrastructure to serve all new developments. Thames Water will work with developers and local authorities to ensure that any necessary infrastructure reinforcement is delivered ahead of the occupation of development. Where there are infrastructure constraints, it is important not to under estimate the time r | waste-water infrastructure, as set out in the table accompanying this representation, relate specifically to the new Forge Wood neighbourhood, which remains Crawley's only strategic site. This site already has outline planning permission, with reserved matters approval also having been granted in respect of over two-thirds of the development, and with over one third having already been built. Allocation of residual land in Forge Wood is proposed for a further 150 dwellings, with any further significant development north of Forge Wood likely to depend upon the progress of the proposed Area Action Plan for North Crawley. The projected phasing of residential development in Forge Wood and elsewhere is set out in Policy H2 and in the Housing Trajectory accompanying the plan. It is anticipated that the updated Water Cycle Study will identify any further amendments required to the Infrastructure chapter of the Plan in respect of the phasing of development and waste water infrastructure upgrades. |

| Representor/<br>Representation<br>Reference | Name/<br>Organisation | Policy/<br>Para/ Page<br>No. | Comments  | CBC Response |
|---|-----------------------|------------------------------|---|--------------|
|   |                       |                              | 2018 network improvements will be from infrastructure charges per new dwelling.  As from 1st April 2018, the way Thames Water and all other water and wastewater companies charge for new connections has changed. The changes mean that more of Thames Water's charges will be fixed and published, rather than provided on application, enabling you to estimate your costs without needing to contact us. The services affected include new water connections, lateral drain connections, water mains and sewers (requisitions), traffic management costs, income offsetting and infrastructure charges.  Information on how off site network reinforcement is funded can be found here <a href="https://developers.thameswater.co.uk/New-connection-charging">https://developers.thameswater.co.uk/New-connection-charging</a> Thames Water therefore recommends that developers engage with them at the earliest opportunity (in line with paragraph 26 of the revised NPPF) to establish the following:  The developments demand for water supply and network infrastructure both on and off site;  The developments demand for Sewage/Wastewater Treatment and network infrastructure both on and off site and can it be met; and  The surface water drainage requirements and flood risk of the development both on and off site and can it be met.  Thames Water offer a free Pre-Planning service which confirms if capacity exists to serve the development or if upgrades are required for potable water, waste water and surface water requirements. Details on Thames Water's free pre planning service are available at: https://www.thameswater.co.uk/preplanning  In light of the above comments and Government guidance we consider that the New Local Plan should include a specific policy on the key issue of the provision of water and sewerage/wastewater infrastructure to service development. This is necessary because it will not be possible to identify all of the water/sewerage infrastructure required over the plan period due to the way water companies are regulated and plan in 5 year |              |
|   |                       |                              | the Local Plan include the following policy/supporting text:  |              |

| Representor/<br>Representation<br>Reference | Name/<br>Organisation | Policy/<br>Para/ Page<br>No. | Comments  | CBC Response   |
|---|-----------------------|------------------------------|---|--|
|   |                       |                              | PROPOSED NEW WATER SUPPLY/WASTEWATER INFRASTRUCTURE POLICY TEXT: "Where appropriate, planning permission for developments which result in the need for off-site upgrades, will be subject to conditions to ensure the occupation is aligned with the delivery of necessary infrastructure upgrades." "The Local Planning Authority will seek to ensure that there is adequate water and wastewater infrastructure to serve all new developments. Developers are encouraged to contact the water/waste water company as early as possible to discuss their development proposals and intended delivery programme to assist with identifying any potential water and wastewater network reinforcement requirements. Where there is a capacity constraint the Local Planning Authority will, where appropriate, apply phasing conditions to any approval to ensure that any necessary infrastructure upgrades are delivered ahead of the occupation of the relevant phase of development."   |  |
| REP22/08                                    | Thames<br>Water       | IN2                          | We support Policy IN2 in principle, but consider that it should be improved in relation to water supply and wastewater/sewerage infrastructure.  Local Plans should consider the requirements of the utilities for land to enable them to meet the demands that will be placed upon them. This is necessary because it will not be possible to identify all the water and wastewater/sewerage infrastructure required over the plan period due to the way water companies are regulated and plan in 5 year periods (AMPs). Thames Water are currently in the AMP6 period which runs from 1st April 2015 to 31st March 2020 and does not therefore cover the whole Local Plan period. AMP7 will cover the period from 1st April 2020 to 31st March 2025. The Price Review, whereby the water companies' AMP7 Business Plan will be agreed with Ofwat during 2019. We therefore request that the new Local Plan include the following policy/supporting text:  "The development or expansion of water supply or waste water facilities will normally be permitted, either where needed to serve existing or proposed development in accordance with the provisions of the Development Plan, or in the interests of long | Clause added to Policy IN2 relating to long/medium term resilience of infrastructure. Otherwise the wording included in the Regulation 19 draft seems at least as supportive as proposed here. |

| Representor/<br>Representation | Name/<br>Organisation | Policy/<br>Para/ Page | Comments   | CBC Response   |
|--------------------------------|-----------------------|-----------------------|--|--|
| Reference                      | Organisation          | No.                   |  |  |
|                                |                       |                       | term water supply and waste water management, provided that the  |  |
|                                |                       |                       | need for such facilities outweighs any adverse land use or   |  |
| DED00/500                      | Tl                    | Dalian OATO           | environmental impact that any such adverse impact is minimised."   | Own and for a consider a set of a consider a set of                                |
| REP22/529                      | Thames<br>Water       | Policy GAT2           | Further to our letter dated 2nd August we would like to make the following additional comments:  | Support for removing safeguarding noted.  The council does not consider the        |
|                                | VVGtor                |                       | Strategic Policy GAT2: Safeguarded Land Consultation Questions:  | government's draft Aviation Strategy, Aviation                                     |
|                                |                       |                       | Should the Local Plan 2035 continue to safeguard land for a future   | 2050, provides a definitive steer as to whether                                    |
|                                |                       |                       | wide-spaced runway at Gatwick Airport, or not? Why do you think  | or not the council will be required to safeguard                                   |
|                                |                       |                       | this?  | land for a southern runway at Gatwick Airport                                      |
|                                |                       |                       | We support Option 2 to delete the Gatwick Airport Safeguarded Land   | moving forward. There is a significant need for                                    |
|                                |                       |                       | policy.  | Strategic Employment Land in Crawley over  |
|                                |                       |                       | The safeguarded area includes Thames Water's Crawley Sewage  | the Plan period to 2035, which cannot be met                                       |
|                                |                       |                       | Works and therefore is directly affected by Policy GAT2 which provides   | within the borough boundary if safeguarding  |
|                                |                       |                       | uncertainty in relation to future upgrades at the sewage works.  | remains in place.  |
|                                |                       |                       | There are currently no approved plans for an additional runway at  | Therefore, the Local Plan makes a  |
|                                |                       |                       | Gatwick Airport and this does not form part of the Government's  | commitment to assess, through an Area Action                                       |
|                                |                       |                       | Aviation Strategy and therefore the safeguarding should be removed.  | Plan (AAP), how land that has been subject to                                      |
|                                |                       |                       | The consultation sets out at paragraph 10.21 that if the safeguarding is removed "the council will consider appropriate land uses across the | safeguarding can most appropriately be planned for. Therefore, Regulation 19 Local |
|                                |                       |                       | whole area, potentially through an Area-wide Action Plan. Individual   | Plan does not retain the safeguarded land  |
|                                |                       |                       | applications in this area in advance of the conclusion of that work will be  | designation. It instead designates an AAP. This                                    |
|                                |                       |                       | considered to be premature."   | will enable the potential growth and operational                                   |
|                                |                       |                       | Any such review of development opportunities in the area, where they   | needs of the airport to be properly considered,                                    |
|                                |                       |                       | are within 800m of Crawley Sewage Works, the developer or local  | alongside significant other development needs                                      |
|                                |                       |                       | authority should liaise with Thames Water to consider whether an odour   | in Crawley, including employment and housing                                       |
|                                |                       |                       | impact assessment is required as part of the promotion of the site and   | opportunities; infrastructure needs including a                                    |
|                                |                       |                       | potential planning application submission. The odour impact  | western link road, sustainable transport, and                                      |
|                                |                       |                       | assessment would determine whether the proposed development would  | education; environmental, landscape and  |
|                                |                       |                       | result in adverse amenity impact for new occupiers, as those new   | heritage assets to be protected. The   |
|                                |                       |                       | occupiers would be located in closer proximity to a sewage treatment   | implications of the presence of the Crawley  |
|                                |                       |                       | works.   | Sewage Treatment Works will be considered  |
|                                |                       |                       | Paragraph 170 of the NPPF, February 2019, sets out that: "Planning   | as part of this work. Should the evidence  |
|                                |                       |                       | policies and decisions should contribute to and enhance the natural and  | demonstrate that part or all of the area   |
|                                |                       |                       | local environment by:e) preventing new and existing development  | previously safeguarded could be used for other                                     |
|                                |                       |                       | from contributing to, being put at unacceptable risk from, or being  | purposes, the AAP will fully assess the  |
|                                |                       |                       | adversely affected by, unacceptable levels of soil, air, water or noise  | economic growth potential of the borough in a                                      |

| Representor/<br>Representation<br>Reference | Name/<br>Organisation | Policy/<br>Para/ Page<br>No. | Comments  | CBC Response  |
|---|-----------------------|------------------------------|---|---|
|   |                       |                              | pollution or land instability. Development should, wherever possible, help to improve local environmental conditions such as air and water quality, taking into account relevant information such as river basin management plans"  Paragraph 180 goes on to state: "Planning policies and decisions should also ensure that new development is appropriate for its location taking into account the likely effects (including cumulative effects) of pollution on health, living conditions and the natural environment, as well as the potential sensitivity of the site or the wider area to impacts that could arise from the development"  The odour impact study would establish whether new resident's amenity will be adversely affected by the sewage works and it would set the evidence to establish an appropriate amenity buffer. On this basis, text similar to the following should be incorporated into the Neighbourhood Plan: "When considering sensitive development, such as residential uses, close to the Sewage Treatment Works, a technical assessment should be undertaken by the developer or by the Council. The technical assessment should be undertaken in consultation with Thames Water. The technical assessment should confirm that either: (a) there is no adverse amenity impact on future occupiers of the proposed development or; (b) the development can be conditioned and mitigated to ensure that any potential for adverse amenity impact is avoided."  If the Local Plan does continue to safeguard land, should the boundary proposed for Option 3 in Gatwick Airport's draft Master Plan be used as the boundary of the safeguarded area?  We do not agree that the Local Plan should continue to safeguard the land as there is no justification for this. However, if it does, Crawley Sewage Works should be removed from the safeguarding. | less constrained scenario. The most appropriate, sustainable locations for development and infrastructure with the AAP area will be assessed and identified as part of the AAP. Prior to the adoption of the AAP, only minor extensions to existing buildings will be permitted in the previously safeguarded area.         |
| REP22/061                                   | Thames<br>Water       | H2                           | The information contained within the new Local Plan will be of significant value to Thames Water as we prepare for the provision of future infrastructure.  The attached table provides Thames Water's site specific comments from desktop assessments on sewerage/waste water network and waste water treatment infrastructure in relation to the proposed sites, but more detailed modelling may be required to refine the requirements.  | Comments and information noted. The current Housing Trajectory shows levels of anticipated developments and timescales for this to be brought forward. However, this only applies to development within Crawley, and needs to be considered against impact from potential wider strategic proposals (west of Crawley etc.). |

| Representor/<br>Representation<br>Reference | Name/<br>Organisation | Policy/<br>Para/ Page<br>No. | Comments   | CBC Response   |
|---|-----------------------|------------------------------|--|--|
|   |                       |                              | Early engagement between the developers and Thames Water would be beneficial to understand:  What drainage requirements are required on and off site  Clarity on what loading/flow from the development is anticipated It should be noted that in the event of an upgrade to our sewerage network assets being required, up to three years lead in time is usual to enable for the planning and delivery of the upgrade. As a developer has the automatic right to connect to our sewer network under the Water Industry Act we may also request a drainage planning condition if a network upgrade is required to ensure the infrastructure is in place ahead of occupation of the development. This will avoid adverse environmental impacts such as sewer flooding and / or water pollution. Waste-water/Sewage Treatment Works upgrades take longer to design and build. Implementing new technologies and the construction of a major treatment works extension or new treatment works could take up to ten years to plan, design, obtain approvals and build. (*attached site spreadsheet*)  | Amendments have been made to the supporting text to Policy IN1 to reflect the comments made.   |
| REP22/060                                   | Thames<br>Water       | Policy EP1                   | The National Planning Practice Guidance (NPPG) states that a sequential approach should be used by local planning authorities in areas known to be at risk from forms of flooding other than from river and sea, which includes "Flooding from Sewers".  When reviewing development and flood risk it is important to recognise that water and/or sewerage infrastructure may be required to be developed in flood risk areas. By their very nature water and sewage treatment works are located close or adjacent to rivers (to abstract water for treatment and supply or to discharge treated effluent). It is likely that these existing works will need to be upgraded or extended to provide the increase in treatment capacity required to service new development. Flood risk sustainability objectives should therefore accept that water and sewerage infrastructure development may be necessary in flood risk areas.  Flood risk sustainability objectives should also make reference to 'sewer flooding' and an acceptance that flooding can occur away from the flood plain as a result of development where off site sewerage infrastructure and capacity is not in place ahead of development. | Noted. Draft Policy EP1 has been prepared to reflect national policy requirements as set out in the NPPF and Planning Practice Guidance: Flood Risk and Coastal Change.  Noted. Water and/or Sewerage infrastructure is identified by PPG: Flood Risk and Coastal Change (Table 2) as Essential Infrastructure which has to be located in a flood risk area for operational reasons. The draft policy reflects this guidance.  Noted. The policy has been worded so as to refer to floor risk from all sources, including fluvial, pluvial (surface water) and sewer |

| Representor/<br>Representation<br>Reference | Name/<br>Organisation | Policy/<br>Para/ Page<br>No. | Comments  | CBC Response   |
|---|-----------------------|------------------------------|---|--|
|   |                       |                              | With regard to surface water drainage it is the responsibility of the developer to make proper provision for drainage to ground, watercourses or surface water sewer. It is important to reduce the quantity of surface water entering the sewerage system in order to maximise the capacity for foul sewage to reduce the risk of sewer flooding.  | flooding. There is specific acknowledgement in relation to flooding from surface water and sewer overload at paragraph 15.12 of the supporting text.   |
|   |                       |                              | Limiting the opportunity for surface water entering the foul and combined sewer networks is of critical importance to Thames Water. Thames Water have advocated an approach to SuDS that limits as far as possible the volume of and rate at which surface water enters the public sewer system. By doing this, SuDS have the potential to play an important role in helping to ensure the sewerage network has the capacity to cater for population growth and the effects of climate change.  SuDS not only help to mitigate flooding, they can also help to: improve water quality; provide opportunities for water efficiency; provide enhanced landscape and visual features; support wildlife; and provide amenity and recreational benefits.  With regard to surface water drainage, Thames Water request that the following paragraph should be included in the Neighbourhood Plan: "It is the responsibility of a developer to make proper provision for surface water drainage to ground, water courses or surface water sewer. It must not be allowed to drain to the foul sewer, as this is the major contributor to sewer flooding." | Noted. Part iii of draft Policy EC1 requires development to reduce peak surface water runoff rates and annual volumes of run-off through the effective implementation, use and maintenance of SuDs (subject to technical feasibility or viability)  Noted. This is consistent with the recommendations of the Water Cycle Study, and wording has been added to Policy EC1 to reflect this comment. |
| West Sussex                                 | County Cou            | ncil                         | 1   |  |
| REP155/498                                  |                       |                              | Introduction This note sets out West Sussex County Council's (WSCC) officer level response to the consultation on the Crawley Local Plan Review: Reg 18 Consultation and the Draft Infrastructure Plan. It highlights key issues and suggested changes to which Crawley Borough Council (CBC) is requested to give consideration. We will continue to work with CBC in the preparation of the Local Plan Review and the Infrastructure Delivery Plan regarding WSCC service requirements in order to mitigate planned development.  | Responses provided on specific comments in later sections.   |

| Representor/<br>Representation<br>Reference | Name/<br>Organisation            | Policy/<br>Para/ Page<br>No. | Comments   | CBC Response  |
|---|----------------------------------|------------------------------|--|---|
| REP155/499                                  | West Sussex<br>County<br>Council |                              | Minerals and Waste (Planning) A steady and adequate supply of minerals and the achievement of sustainable waste management can help to achieve a District or Borough Council's goals in relation to the economy, housing, transport, communications, strategic infrastructure and the environment. Therefore, District and Borough Local Plans should recognise the importance of minerals and waste issues as relevant to the scope of their overall strategies.  Please consider the location of sites in relation to minerals and waste sites and safeguarded uses. Consideration should be given to the Joint Minerals Local Plan, particularly Policy M9 (and associated guidance) on mineral safeguarding.  Policy M9 of the West Sussex Joint Minerals Local Plan (2018) requires the safeguarding of existing minerals sites from non-mineral development, it also safeguards soft sand (including potential silica sand), sharp sand and gravel, brick-making clay, building stone resources and chalk reserves against sterilisation. The policy sets out proposals for non-mineral development within the Minerals Safeguarded Areas will not be permitted unless they meet the criteria set out. The implementation of M9 requires cooperation between West Sussex County Council and the local planning authorities. Applications for any development in a minerals safeguarding area should be the subject of consultation with West Sussex County Council.  The West Sussex Waste Local Plan, 2014 (WLP) sets out the vision and strategic objectives for waste planning. Policy W10 of the WLP allocates sites to meet the identified shortfalls in transfers, recycling and recovery capacity set out in Policy W1 (Need for Waste Management). Policy W2 (Safeguarding Waste Management Sites and Infrastructure) seeks to safeguard existing waste sites and infrastructure for the achievement of sustainable waste management. A list of safeguarded waste sites is listed in the West Sussex Monitoring Report 2017/18 (www.westsussex.gov.uk/mwdf). | Noted. Local Plan paragraph 9.46 outlines that the existing minerals site (the railhead and associated storage and handling facilities) at Crawley Goods Yard is safeguarded from other forms of development. Crawley Goods Yard, including its 250 metre buffer, is shown on the Local Plan Map, with a cross reference to the West Sussex Minerals Local Plan 2018. |
| REP155/500                                  | West Sussex<br>County<br>Council | Para. 4.32                   | WSCC Highways  To help with clarity there are a number of suggested amendments to paragraphs and policies: Paragraph 4.32 criterion 1 (Transport – Rail):  | Agreed: amendment made.   |

| Representor/<br>Representation<br>Reference | Name/<br>Organisation            | Policy/<br>Para/ Page<br>No. | Comments  | CBC Response   |
|---|----------------------------------|------------------------------|---|--|
|   |                                  |                              | To aid clarity, it is suggested that criterion 1 is amended to read – Two of the best rail stations south of London, in terms of connectivity:  |  |
| REP155/501                                  | West Sussex<br>County<br>Council | Policy CD9                   | WSCC Highways: CD9 Crossovers  There is concern that any 'vehicle crossovers' could result in a loss of public on street parking as it will effectively create private parking spaces.  | Comment noted. The policy seeks to cover this concern.   |
| REP155/520                                  | West Sussex<br>County<br>Council | Policy LC6                   | Countryside WSCC own the Buchan Country Park which although in Horsham DC area is located in south east part of the CBC, bordering land to south of Broadfield in the High Weald AONB. Buchan Country Park is also referred to in the plan as the Country Park. Specific comments are as follows:  Policy LC6 High Weald Area of Outstanding Natural Beauty: Buchan Country Park is within the High Weald AONB and WSCC support the policy to include key requirements from the High Weald Management Plan.   | Support for inclusion of key requirements from the High Weald Management Plan is noted. Reference is made to the need to have regard to the Management Plan in the policy. More detail has now been provided in the supporting text to this policy drawn from the Management Plan and advice from the AONB Unit. |
| REP155/517                                  | West Sussex<br>County<br>Council | Policy OS3                   | WSCC Highways Policy OS3 – Rights of Way and Access to the Countryside: it is welcomed that PROWs will be protected and enhanced where appropriate; however, this is stated as only where PROWs are not considered unnecessary or not-needed within a development site. The policy should be extended to enhance PROWs whenever part of a development proposal – laying improved, year-round useable surfaces or extending rights to cyclists (and horse riders where appropriate) will be of great value to achieve the plans Vision. CBC may wish to consider improvements or aspirations for sustainable travel in the wider area, such as:  i. establishing a 'Green Circle' for walking and cycling around the borough with routes linking the centre; ii. developing links to surrounding areas, e.g. Kilnwood Vale, Buchan Country Park, the new Pease Pottage strategic site, Copthorne, Charlwood, Ifieldwood; | Policy OS2 encourages provision of new public rights of way, and OS3 seeks to protect and enhance routes, to multi-functional routes. The further suggestions will be beneficial for the emerging Crawley draft Transport Strategy.  |

| Representor/<br>Representation<br>Reference | Name/<br>Organisation            | Policy/<br>Para/ Page<br>No. | Comments  | CBC Response   |
|---|----------------------------------|------------------------------|---|--|
|   |                                  |                              | iii. requiring all future footways/ footpaths to be provided for use by walkers and cyclists as a minimum. Routes that can reasonably be used by horse riders too should be provided as new public bridleways; iv. paths designed and delivered for use by all ages and abilities.  |  |
| REP155/521                                  | West Sussex<br>County<br>Council | Policy OS3                   | Countryside WSCC own the Buchan Country Park which although in Horsham DC area is located in south east part of the CBC, bordering land to south of Broadfield in the High Weald AONB. Buchan Country Park is also referred to in the plan as the Country Park. Specific comments are as follows:  Policy OS3 Rights of Way and Access to the Countryside: the policy is clear and justified and reflects the aims of the West Sussex Rights of Way Improvement Plan.   | Comments and Support for Policy OS3 noted.   |
| REP155/502                                  | West Sussex<br>County<br>Council | Policy IN1                   | WSCC Highways IN1: Infrastructure Provision: First paragraph This text should be strengthened by amending 'and if mitigation can be provided' to 'and where mitigation is to be provided'. This will require the applicant to commit to a deliverable and funded strategy to provide the mitigation, rather than merely to demonstrate that such mitigation would be possible.  | This section of policy text has been reworked, and it is considered that the amended text incorporates the sense of this suggestion. |
| REP155/518                                  | West Sussex<br>County<br>Council |                              | Education The numbers of new developments proposed, in addition to the adopted Local Plan (approx. 420) will equate to about 15 additional places per year of age. While these might be provided in the existing schools, it will ultimately depend on the housing mix. It is likely that an additional ½ FE is required at all secondary and primary schools. WSCC will continue to work with CBC to ensure that the correct provision is identified to be provided to mitigate planned development as the Plan develops to be identified in policy and/or the Infrastructure Delivery Plan. | Noted. CBC will continue to liaise with WSCC.  |
| REP155/523                                  | West Sussex<br>County<br>Council | Policy IN3                   | Digital Infrastructure Policy IN3 supporting high quality communications: WSCC supports the NPPF section 10 paragraphs 112 – 116 which outline the approach to be taken through planning policy and decisions in planning in regard to supporting high quality communications and the siting of telecommunications infrastructure. This is also supported by the 'Code  | Policy IN3 has been amended in accordance with WSCC advice.  |

| Representor/<br>Representation<br>Reference | Name/<br>Organisation   | Policy/<br>Para/ Page                   | Comments   | CBC Response   |
|---|---|---|--|--|
| Reference                                   |   | No.                                     | of best practice on mobile network development in England' published by DCLG. WSCC strongly support that planning authorities hold policies that prioritise how, in making planning deliberations, they ensure developers make provision for gigabit-capable full fibre network and welcomes Policy IN3 in ensuring new development is full-fibre ready. Policy IN3 refers to incorporating fibre optic cables directly into development, however it is requested that reference is made to 'gigabit-capable full fibre infrastructure' in order to provide future-proofed broadband services and to support the delivery of future  |  |
| REP155/524                                  | West Sussex<br>County<br>Council                                      |   | technologies.  Fire and Rescue Services  Any increase in population, particularly over 65, will increase pressure on the service, as will any increase in commercial floorspace. WSCC would like to work with CBC following the Reg. 18 consultation to identify mitigation requirements from planned development to be reflected in policy and/or the Infrastructure Delivery Plan.   | This seems to concern cumulative pressures rather than individual site-specific mitigations, so we would anticipate this to be via CIL. There remains scope to seek fire hydrants on site, including through S106. |
| REP207/918                                  | West Sussex<br>County<br>Council<br>Digital<br>Infrastructure<br>Team | Policy IN3<br>and Paras.<br>8.15 – 8.22 | I can answer the consultation questions on behalf of WSCC's Digital Infrastructure Team:  1) Yes, I agree that the policy is justified and necessary. 2) I would suggest not including further detail regarding the specification and standards of cabling as the technology is moving at pace and there is a danger that detailing specifications now will inhibit developers incorporating the latest technology in the future.  3) No further clarification needed as the policy details all residential, employment and commercial development.  4) Yes, reference is made to gigabit-capable full fibre broadband. 5) We mooted creating a best practice guidance document along the lines of the WSCC Environmental guidance. I'll ask Caroline West about the process for getting one drafted and how the Environment document was introduced and used with colleagues in planning authorities.  *Attached Policy with suggested track changes* | Support noted.  The suggested amendments have been incorporated into the draft Plan Policy.  |

| Representor/<br>Representation<br>Reference | Name/<br>Organisation            | Policy/<br>Para/ Page<br>No. | Comments  | CBC Response  |
|---|----------------------------------|------------------------------|---|---|
| REP155/503                                  | West Sussex<br>County<br>Council | Policy EC1                   | WSCC Highways EC1: Sustainable Economic Growth The policy refers to between 44.6 and 57.63 hectares of additional land for business use, on top of 13.19 hectares already identified - assumed to mean already allocated or consented - whilst the supporting text refers to 35 hectares unmet need. At present, although there is a hierarchy of land proposed, it is not yet clear what new employment land will be delivered in the borough over the plan period, what the plot ratio will be – floorspace per site area - nor what the mix is likely to be between different employment uses which have greatly differing density of square metres of floor area per job and proportions of traditional working times versus shift working.  The provision of 44.6 hectares of additional employment space could lead to an increased demand for car travel in the morning peak hour (8-9am) of between approximately 600 and 6000 vehicle trips, depending on these considerations, based on comparison to existing trip generation patterns for towns in Great Britain, excluding Greater London obtained from the TRICS database. This leads to the need for a full transport study to examine potential locations, site density and employment mix and how travel demand should be managed. | Noted. The initial figures referred to in the Regulation 18 Local Plan have been subject to further work through the Economic Growth Assessment. The Regulation 19 Local Plan is therefore planning for a business land requirement of 33 hectares, which taking account of the current 12 hectares land supply pipeline, results in an outstanding business land requirement of 21 hectares over the Plan period. Based on the council's uncapped housing requirement, there is a potential need for higher growth of 113 hectares business land. The scope to accommodate this within Crawley's administrative area will be assessed in full through the Area Action Plan.  Transport modelling will be updated in partnership with WSCC to commence based on the planned figure of 33 hectares business land growth, and will be updated through the Area Action Plan process. |
| REP155/504                                  | West Sussex<br>County<br>Council | Policy EC3                   | WSCC Highways EC3: Office Provision Identified need is stated at 169,020 office floorspace, although it is not stated whether this figure is for GIA or external floorspace. Reference to the TRICs database indicates that that this level of GIA floorspace in B1(a) use could lead to 2160 additional motor vehicle trips in the AM peak hour, but this would be associated with a far greater level of uplift in jobs than that suggested in paragraph 9.35 of the supporting text of 2800 jobs. Reference to employment density guidance from the HCA suggests that for this level of jobs to be associated with 169,020 square metres GIA, the employment would need to be at the lowest density of B1(b) research and development. A 50% B1(a) office/50% B1(b) mix would be associated with 5450 jobs at this floorspace leading to 1050 AM peak trips. If floorspace is to be provided for 2800 additional jobs, this would be associated with around 500 AM peak hour trips. This analysis is broad brush and intended to illustrate the need for a   | Noted. As set out above, the Local Plan business land requirement, as informed by the Economic Growth Assessment, has now been updated. Based on the 33 hectare growth figure, a total need is identified for 27,200sqm new office floorspace. The EGA provides further detail on the Northern West Sussex office market, finding that the challenge for Crawley is not one of quantitative office supply, but qualitative, with a lack of Grade A office space supressing the Crawley office market. The Regulation 19 policy therefore seeks to address the qualitative office supply issue. The updated office figure will be factored into the transport modelling to inform the Local Plan. Any possible increase beyond this figure, as   |

| Representor/<br>Representation<br>Reference | Name/<br>Organisation            | Policy/<br>Para/ Page<br>No. | Comments   | CBC Response  |
|---|----------------------------------|------------------------------|--|---|
|   |                                  |                              | transport study to consider this provision and its spatial strategy in more detail.  | part of a Baseline Labour Supply scenario,<br>would form part of the transport modelling to<br>inform the Area Action Plan.   |
| REP155/506                                  | West Sussex<br>County<br>Council | Para. 10.4                   | WSCC Highways Gatwick Airport Paragraph 10.4: rather than the draft Gatwick Airport Master Plan (October 2018), it is pertinent to refer to the final Gatwick Airport Final Master Plan 2019 and figures in this report.   | Noted. Text to be updated to refer to the Gatwick Airport Master Plan 2019.   |
| REP155/507                                  | West Sussex<br>County<br>Council | Para. 10.6                   | WSCC Highways Paragraph 10.6: Development Consent Order: it is suggested that CBC consider inserting a paragraph on the current status of the DCO and proposed DCO timescales.   | The most up to date position on the DCO process has been added at para 10.13.   |
| REP155/508                                  | West Sussex<br>County<br>Council | Para. 10.9                   | WSCC Highways Paragraph 10.9: Under the main evidence based documents reference is made to Draft Gatwick Airport Master Plan (Gatwick Airport Limited, October 2018). This should be amended to refer to 'Gatwick Airport Final Master Plan (Gatwick Airport Limited, 2019)'   | Noted. Evidence base documents list has been updated to reflect publication of Gatwick Airport Master Plan 2019.  |
| REP155/509                                  | West Sussex<br>County<br>Council | Para. 10.11                  | WSCC Highways Paragraph 10.11: the last sentence should be amended to read: 'additional runway to the south of the airport which could increase capacity to around 95mppa within 20 or 25 years from opening the additional runway'  | Noted and text amended.   |
| REP155/505                                  | West Sussex<br>County<br>Council | Policies H1<br>& H2          | WSCC Highways H1: Housing provision and H2: Key housing sites It is unclear at present how much of the net housing provision will be over and above the sites already allocated and considered in the previous transport assessment. Reference to H2 Key Housing Sites does make it clear that the contribution of existing sites is significant. Transport study work is required to consider this further and to ensure that the transport package provided will continue to support the network performance until the end of plan year of 2036, including identification of any further transport mitigation schemes or amendments to design of those transport schemes associated with the adopted Local Plan yet to be delivered. | The transport study work is to be undertaken with WSCC as a lead partner in commissioning. This will set out the additional sites beyond those already included in the reference case (and above those already allocated in the adopted Local Plan). The Local Plan at the point of submission will reflect the outcomes of this study. |

| Representor/<br>Representation<br>Reference | Name/<br>Organisation            | Policy/<br>Para/ Page<br>No. | Comments  | CBC Response  |
|---|----------------------------------|------------------------------|---|---|
| REP155/510                                  | West Sussex<br>County<br>Council | Policy H3g                   | WSCC Highways H3g: Urban Extensions Transport study work is currently underway in the neighbouring district of Horsham and there is potential for a joint approach to consider this issue further.  | On-going joint working, through the Duty to Cooperate and across administrative boundaries, is welcomed. It is anticipated that the transport study work in the neighbouring authorities will form part of transport modelling and will be reflected in the final draft Policy. |
| REP155/522                                  | West Sussex<br>County<br>Council | Policy H8                    | Countryside WSCC own the Buchan Country Park which although in Horsham DC area is located in south east part of the CBC, bordering land to south of Broadfield in the High Weald AONB. Buchan Country Park is also referred to in the plan as the Country Park. Specific comments are as follows:  Policy H8 Gypsy, Traveller and Travelling Showpeople Sites: WSCC welcome the stated aim in reasoned justification 12.110 that 'The council will continue to search for and analyse the potential for alternative sites as factors change over the Local Plan period'. WSCC regard the current location of the potential settlement to not meet the set assessment criteria, as it is located within the High Weald AONB and outside the current Built-Up Area Boundary but have previously accepted its inclusion after discussion with CBC providing appropriate mitigation stated is included in any planning application. | Acceptance of allocated site noted.   |
| REP155/519                                  | West Sussex<br>County<br>Council | Para. 15.18                  | Lead Local Flood Authority With regard to flooding there are no additional comments on the proposed allocated sites. Support is given to paragraph 15.18.   | Noted and support welcomed.   |
| REP155/511                                  | West Sussex<br>County<br>Council | Para. 16.1                   | WSCC Highways – Sustainable Transport Paragraph 16.1 "The retention of existing essential transport infrastructure"; it is suggested that the word 'essential' is removed from this statement.  | Agreed. Amendment made.   |
| REP155/512                                  | West Sussex<br>County<br>Council | Policy ST1                   | WSCC Highways – Strategic Policy ST1: Development and Requirements for Sustainable Transport - Amendments to the policy are suggested as follows: iii. For development which generates a significant demand for travel, and/or is likely to have other transport implications: contributing to improved sustainable transport infrastructure, including, where appropriate, bus priority measures, enhanced passenger information and / or routes identified in the council's Local Cycling and Walking Infrastructure Plan;  | Policy amended to this effect.  Amendments made.  |

| Representor/<br>Representation<br>Reference | Name/<br>Organisation            | Policy/<br>Para/ Page<br>No. | Comments  | CBC Response   |
|---|----------------------------------|------------------------------|---|--|
|   |                                  |                              | a) Transport Statement, which assesses the impact of a development with relatively small transport implications and <i>a Travel Plan Statement</i> , which identifies how the development will maximise the usage of sustainable modes of transport as opposed to the private motor vehicle; or a b) Transport Assessment, which assesses the impact of a development when there are significant transport implications, <i>and a Mobility Strategy (for large developments) or</i> Travel Plan, which identifies how the development will optimise the usage of sustainable modes of transport as opposed to the private motor vehicle. <i>The Mobility strategy or Travel Plan will identify appropriate improvements to sustainable modes, or the introduction of new infrastructure that are required to adequately mitigate development impacts and detail how these will be delivered and operated.</i> |  |
| REP155/513                                  | West Sussex<br>County<br>Council | Policy ST2                   | WSCC Highways Strategic Policy ST2: Car and Cycle Parking Standards It is suggested that the final paragraph is amended to read: Provision of new car parking spaces should include a proportion of spaces with electrical charging facilities installed and operational, in accordance with the most recently published West Sussex County Council Guidance on Parking at New Developments and its emerging EV Strategy.   | Para 16.15 amended to include this reference.  |
| REP155/514                                  | West Sussex<br>County<br>Council | Para. 16.14                  | WSCC Highways Paragraph 16.14 - Rail Stations: It is suggested that some form of supporting text reference the potential development of new stations that may be located near the boundary (Kilnwood Vale) of CBC but may have a major role to play in sustainable travel of existing residents and potential new developments. The text may indicate how the council will support neighbouring authorities in delivering appropriately located new rail stations.  | Noted. Policy H3g Urban Extensions encourages sustainable transport and the delivery of infrastructure to support development beyond the borough boundary. |
| REP155/515                                  | West Sussex<br>County<br>Council | Policy ST4                   | WSCC Highways Strategic Policy ST4: Safeguarding of a Search Corridor for a Crawley Western Relief Road It is requested that the final paragraph is amended to read: The design and route of the Western Relief Road must take account of its impact on residential properties close to the route, provision of   | Noted. Policy amended to better reflect this advice.   |

| Representor/<br>Representation<br>Reference | Name/<br>Organisation            | Policy/<br>Para/ Page<br>No. | Comments  | CBC Response   |
|---|----------------------------------|------------------------------|---|--|
|   |                                  |                              | suitable bus priority measures (including future proofing for forecast traffic growth and congestion), future proofing for technological developments in transport provision, the flood plain, the rural landscape, local biodiversity, heritage and heritage landscape assets and visual intrusion.  |  |
| REP155/516                                  | West Sussex<br>County<br>Council |                              | WSCC Highways Highways – Public Rights of Way (PROW) PROWs are mentioned but not significantly. It is suggested that they are recognised as a valuable access resource separately and additionally to the road highway network. PROWs minimises local vehicle journeys, thereby reducing road congestion and enhancing air quality; they are a means for activity for health and wellbeing; they support local community integration/ interaction, so combatting isolation and loneliness; and give good reason to establish wildlife corridors, so aiding the local environment. Given all those positive benefits, PROWs will be a valuable means to meet the ambitions set out in the Local Plan Vision and add to residents' quality of life as part of new housing developments, and so it is suggested should be recognised further in the plan.  Ensuring the availability of the PROW network and enhancing it will deliver a number of the Plan's policy ambitions:  i. SD1 – Sustainable Development and a target of being carbon neutral;  ii. SD2 – Enabling Healthy Lifestyles and Wellbeing;  iii. CD4(a) – Effective Use of Land;  iv. OS2 – Provision of Open Space and Recreational Facilities;  v. IN2 – Location and Provision of New Infrastructure;  vi. EC12 – Rural Economy (in that businesses support local cyclists and horse riders with goods and services, also walkers through tea rooms, etc.);  vii. H3c – Open Spaces within new housing developments;  viii. GI1 – Green Infrastructure;  ix. ST1 – Development and Requirements for Sustainable Transport (it is welcomed to prioritise need of non-motorised users over private motorised users). | Noted. Policy OS3 is a specific policy for Rights of Way and Access to the Countryside. Policy ST1 (Development and Requirements for Sustainable Transport) also emphasises the importance of developments' linkages to the importance of the walking and cycling network and provides a basis for securing contributions to support routes identified on the Local Cycling and Walking Infrastructure Plan. |

| Representor/<br>Representation<br>Reference | Name/<br>Organisation            | Policy/<br>Para/ Page<br>No. | Comments   | CBC Response   |
|---|----------------------------------|------------------------------|--|--|
| REP155/525                                  | West Sussex<br>County<br>Council | Page 30                      | Transport – Rail (page 30) Current Findings - 5 <sup>th</sup> bullet point: The Network Rail Croydon Area Remodelling Scheme (CARS), which includes improvements to junctions in the 'Selhurst Triangle' – this includes Windmill Bridge Junction - north of East Croydon station, along with two additional platforms at East Croydon station is key to capacity improvements on the Brighton Main Line which will allow for increased services along with greater reliability and faster recovery of service from incidents of disruption. This major project has been consulted upon in Autumn 2018 for a Transport and Works Act Order, but is currently funded for the design stage including a further consultation on design in 2020, with funding for construction remaining to be confirmed.  | This has been included.  |
| REP155/526                                  | West Sussex<br>County<br>Council | Page 32                      | Transport – Road (page 32) Evidence base: A number of the documents listed in the evidence base, notably including the Transport Assessment documents which are specific to the Local Plan are now ageing. There were also weaknesses in the model accuracy for representing the PM peak, which were accepted at the time for reasons of resources but should not be carried forward to the new plan. Whilst the transport modelling for the Crawley Sustainable Transport Package is more recent, being based on a 2015 base year with forecasting years of 2030 and 2045, this is still considering infrastructure schemes based on adopted Local Plan assumptions along with updated consents and does not consider continued Local Plan allocations to the new end of Local Plan year of 2036. There is therefore a need to renew the transport evidence base to inform Reg 19 consultation, submission and examination. | Transport Modelling is to be updated to inform the Plan.   |
|   |                                  |                              | Current Findings – 2 <sup>nd</sup> bullet: This requires re-wording for improved clarity, as whilst these junctions were not over capacity due to background growth, the reason for requiring mitigation is that the travel demand resulting from adopted Local Plan development is forecast to push them over capacity. It is suggested that it is rewritten to read "Transport Assessment identified a number of junctions that perform significantly worse as a result of development proposed in the Local Plan, although not already over capacity from background growth and would require mitigation to return them to capacity."   | Change made.  We understand that this is required to support Kilnwood Vale rather than development within Crawley. |

| Representor/<br>Representation<br>Reference | Name/<br>Organisation            | Policy/<br>Para/ Page<br>No. | Comments   | CBC Response    |
|---|----------------------------------|------------------------------|--|-----------------|
|   |                                  |                              | In addition, the signalisation of Bewbush Manor Roundabout is not mentioned in this section.  Future Studies and Plans: This point is supported by WSCC, for the reasons stated in the comments on the existing evidence base. Prior to forecasting for the Local Plan period to 2036, there is a need to update the base year transport model from 2015 to ensure that that the model base year validation remains less than five years prior to when the evidence is considered at examination. The County Council is happy to discuss the methodology and likely timescale for this with the Borough Council in more detail within officer level meetings. The transport study should prioritise transport solutions increasing the use of sustainable modes including public transport, walking and cycling ahead of further improvements to highway capacity within the urban area of Crawley, whilst residual capacity improvements should not be precluded to resolve identified severe impacts, when other measures alone cannot achieve sufficient mitigation to meet the NPPF policy test. | Comments noted. |
| REP155/527                                  | West Sussex<br>County<br>Council | Page 34                      | Transport – Walking and Cycling (page 34) Future Studies and Plans: this currently reads "Crawley Borough Council is currently developing an LCWIP (Local Cycling and Walking Infrastructure Plan). This will identity future around 10 or so routes or further development following a 6-step process prescribed by the Department for Transport (and will include cost estimates)."  Should this read, "Crawley Borough Council is currently developing an LCWIP (Local Cycling and Walking Infrastructure Plan). This will identify approximately 10 routes for further development following a 6-step process prescribed by the Department for Transport"?   | Change made.    |
| REP155/528                                  | West Sussex<br>County<br>Council | Page 35                      | <b>Transport – Bus (page 35):</b> improvements are needed at Broadfield bus stopping area at Broadfield shops; the current stopping area does not have the capacity to accommodate the number of buses that use this area.   | Change made.    |

## ii. Initial Publication Consultation (20 January – 2 March 2020)

| Ref.<br>No. | Respondent               | Policy/<br>Para        | Comments   |  |  |   |  |
|-------------|--------------------------|------------------------|--|--|--|---|--|
| Arun        | District Cour            | ncil                   |  |  |  |   |  |
| REP/<br>019 | Arun District<br>Council | Duty to Co-<br>Operate | Arun District Council's response is in agreed the recommendations of the the Duty to Cooperate but that this publing addressed satisfactorily.  The Crawley Reg 19 Publication Locate CLP is housing supply 'constraing supply'.   | report - which is attache<br>osition is conditional on<br>cal Plan (CLP) is being<br>ned' and consequently o   | ed. This response doe<br>the recommendations<br>consulted on for sour<br>only sets out provision   | s not make an objection of the Council's respondness. The consultate as follows:-   | on to the Local Plan under<br>conse set out in the report,<br>cion closes on 2 March 2020.   |
|             |                          |                        | Plan period  | 2020-25  | 2025-30  | 2030-35   | 2020-2035  |
|             |                          |                        | Housing Provision  | +2,500   | +2,250   | +605  | +5,335   |
|             |                          |                        | OAN Requirement  |  |  |   | 11,280   |
|             |                          |                        | Shortfall The planned housing provision of 1   | 4 000 1 11' 44   | - 2000 2005  |   | -5,945   |
|             |                          |                        | dwellings compared to the OAN required The CLP suggests that the residual Sussex Housing Market Area (NWS provision in respective local plans Government's SHM has increased hereCurrently, the adopted Local Plans, above their objectively assessed how this figure is likely to change, particula adopted Plan commitments (see partin context, the issue of an existing let to the urgency to achieve progress of 'Duty to Cooperate'. For example, or and other authorities seeking assistated While ADC is remote from and does Borough), until Crawley's unmet nee planning authority area.  Currently – there appears to be no up to Cooperate' and 'Statements of Cooperate' and 'Statements of Cooperate' and though adjacent local It is understood that Horsham Distriments March. Amongst other options, that dadjacent to Crawley urban area. This | unmet need should be SHMA), specifically Hor (e.g. the potential for ousing figures for these is for Horsham and Midwising needs, in order to larly as the Standard Magraph 2.28)" wel of unmet housing not the update to the Local 27 January 2020 Elmince with unmet housing is not have direct crossed is resolved by neighbout to date evidence on Common Ground' or 'I al plans or via the LSS3 ct's draft Local Plan (2 raft Local Plan will inclu | accommodated in neigham and Mid Susse<br>urban extensions are<br>authorities so that thi<br>Sussex districts are a<br>meet Crawley's unmodethod increases their<br>eed identified across that<br>al Strategic Statement<br>bridge Borough Councy<br>need (of circa 4,000<br>boundary/strategic is<br>ouring districts, there<br>rawley Borough's web<br>Memoranda of Unders<br>B process.<br>019-2036) will underg<br>de a potential urban e | ghbouring authorities ex, through the Duty bund Crawley). It is is is now also becominanticipated to provide the through the West Sussex and it (i.e. LSS3). This proposal (in Surrey) wrote to dwellings), under the sues with Crawley Bomay be consequent in a site in support of the estanding, addressing to a Regulation 18 coxtension of circa 10,000 | falling within the North West to Cooperate by negotiating also acknowledged that the ng more difficult: an additional 3,150 dwellings ough the Local Plan Reviews ements to above their current  Greater Brighton Area, adds gress is needed to inform the Arun District Council (ADC) 'Duty to Cooperate'. Crough (or indeed Elmbridge emplications for the Arun local et CLP with regard to the 'Duty grown how unmet need is to be consultation 17 February — 30 00 dwellings on a site at Ifield |

| Ref.<br>No. | Respondent     | Policy/<br>Para | Comments  |
|-------------|----------------|-----------------|---|
|             |                |                 | Borough Council is therefore, urged to set out in Statements of Common Ground with neighbouring authorities within its Housing Market Area, how its unmet need is to be resolved before the plan is submitted for examination. It must be stressed that Crawley Borough Council has not asked ADC to assist with any unmet housing need given the CLP seeks assistance from Horsham and Mid Sussex and other authorities within the NWSHMA. However, given the wider unmet need outlined above, and risks should there be insufficient progress on LSS3, ADC should seek a specific Statement of Common Ground with Crawley Borough consolidating this position.  |
|             |                |                 | Suggested Modifications:  Before the plan is submitted, there needs to be up to date evidence via signed Statements of Common Ground with neighbouring authorities within the North West Sussex Housing Market Area (WSHMA) on how any residual unmet housing need is to be accommodated. Similarly, a Statement of Common Ground needs to be agreed with Arun District Council given that there is a formal request from Crawley Borough Council for authorities outside of the WSHMA to consider whether assistance can be provided on a level of unmet housing need.  That Planning Policy Sub Committee agrees that:-   |
|             |                |                 | 1) In response to the Crawley Local Plan Regulation 19 consultation, Crawley Borough Council is urged to clearly set out in updated Statements of Common Ground with neighbouring authorities within its Housing Market Area, how its unmet need is to be resolved before the plan is submitted for examination; and In the absence of progress on the LSS3 update, a Statement of Common Ground is agreed specifically with Arun District Council to clarify that no assistance will be required in order to help with the level of unmet need arising from the Borough.   |
| Craw        | ley CCG        | •               |   |
| REP/<br>039 | Crawley<br>CCG | IN1             | Crawley Clinical Commissioning Group (CCG The CCG is mindful of the minimum projected new housing numbers to 2035 being 5355. This will relate to a potential increase of 13,387 new residents/patients across the borough.  Crawley Borough Council will already be aware that current and recent past new house and flat building spanning the past 4 years has created significant pressure on a number of Crawley's GP practices delivering Primary Care NHS services.  In relation to this, in the absence of Section 106, the CCG has made a Community Infrastructure Levy (CIL) bid to the council for NHS capital infrastructure improvements so that Pound Hill Medical Group and Saxonbrook, Northgate Surgery could carry out internal redesign projects to enable these practices to be able to accommodate more patients as a result of new areas of building in the town within their catchment areas.  However, whilst these bids were approved in cabinet there has apparently been insufficient CIL monies which the council has had to satisfy the above bids which were relatively modest in size.  Suggested Modifications: |
|             |                |                 | Given the minimum increase in new building forecast by Crawley Borough Council to 2035, the CCG would like Primary Health care elevated so that as far as CIL distribution is concerned, it becomes a priority sector as other local authorities have done E.G. Reigate & Banstead Borough Council, Tandridge District Council and recently, Horsham District Council where CIL has been fully adopted.   |

| Ref.<br>No. | Respondent              | Policy/<br>Para | Comments   |
|-------------|-------------------------|-----------------|--|
|             |                         |                 | The importance of this cannot be stressed enough as there are limited allocations of NHS capital funding available This will enable those GP practices operating from older premises to be able to benefit from infrastructure funding for capital improvements where there are new housing developments within their own catchment areas. This will then be an advantage to the residents of Crawley and will take some of the pressures away to enable new patients to be taken on.  |
| Depa        | rtment of Ed            | ucation         |  |
| REP/<br>012 | Department of Education | IN1             | DfE supports the reference to developer contributions being sought for education schemes. However, it is noted that a number of housing delivery policies include intensification, infill, extensions and changes of use, which are more likely to cumulatively generate the need for school places, but are unlikely to justify the need for new built physical education infrastructure on site in isolation. Therefore, DfE would recommend that policy IN1 clarifies that where development generates the need for new school places, developer contributions will be sought.  DfE notes that the draft Local Plan anticipates an annual housing target of 451 dwellings per year until 2024/25 and then 255 dwellings per year until the end of the plan period in 2035. This will place additional pressure on social infrastructure such as education facilities. The Local Plan will need to be 'positively prepared' to meet the objectively assessed development needs and infrastructure requirements.  Please note that there are two routes available for establishing a new school. Firstly, a local authority may seek proposals from new school proposers (academy trusts) to establish a free school, after which the Regional Schools Commissioner will select the successful trust. Under this 'local authority presumption route' the local authority is responsible for finding the site, providing the capital and managing the build process. Secondly, school proposers can apply directly to DfE during an application round or 'wave' to set up a free school. The local authority is less involved in this route but may support groups in pre-opening and/or provide a site. Either of these routes can be used to deliver schools on land that has been provided as a developer contribution. DfE has published further general information on opening free schools' as well as specifically in relation to opening free schools in garden communities.\(^2\)  DfE welcomes reference within the plan's vision to the role of education provision in creating stronger communities. Paragraph 1.2 |

https://www.gov.uk/government/collections/opening-a-free-school
 https://www.gov.uk/government/publications/establishing-a-new-school-free-school-presumption

| Ref. | Respondent | Policy/ | Comments   |
|------|------------|---------|--|
| No.  |            | Para    |  |
| _    | Respondent |         | there are no proposals in the plan to allocate sites for education, and the draft Infrastructure Delivery Plan (IDP) provides very little detail on school provision to meet demand from anticipated housing growth. The lack of detail on school provision in the current Local Plan is one of the reasons why it has been difficult to successfully progress schemes for new education provision in the Crawley area.  For the plan to be effective and positively prepared, the IDP should identify which developments the planned school provision will serve (including cumulative or windfall developments where appropriate), the costs of provision, the predicted timescales in line with the housing trajectory, and the funding sources for each identified education project. The IDP should be prepared in conjunction with an updated viability assessment to ensure that realistic education costs are factored into any decisions about the amount and type of developer contributions that will be required.  15. Viability assessment should inform options analysis and site selection, with site typologies reflecting the type and size of developments that are envisaged in the borough. This enables an informed judgement about which developments would be able to deliver the range of infrastructure required, including schools, leading to policy requirements that are fair, realistic and evidence-based. In accordance with Planning Practice Guidance, there should be an initial assumption that applicable developments will provide both land and funding for the construction of new schools. The total cumulative cost of complying with all relevant policies should not undermine deliverability of the plan, so it is important that anticipated education needs and costs of provision are incorporated at the outset, to inform local decisions about site selection and infrastructure priorities. <sup>3</sup> Site allocations (for standalone school sites or schools within housing developments) should also seek to clarify requirements for the delivery of new schools, including w |
|      |            |         | <ul> <li>specific requirements for developer contributions to increasing capacity of existing schools and the provision of new schools for any particular site will be confirmed at application stage to ensure the latest data on identified need informs delivery; and that</li> <li>Requirements to deliver schools on some sites could change in future if it were demonstrated and agreed that the site had become surplus to requirements, and is therefore no longer required for school use.</li> </ul>  |
|      |            |         | With regard to the consultation questions on key infrastructure priorities and whether any community facilities are missing or need improvement (page 83), DfE recommends that the next version of the Local Plan make reference to the provision of new schools on suitable sites when required, with a key priority that the provision of infrastructure should be in step with housing development, making appropriate use of developer contributions.  |
|      |            |         | With regard to the consultation questions for draft Policy IN1 (Infrastructure Provision), asking whether the proposed approach is appropriate, justified and consistent with the Community Infrastructure Levy (CIL) Regulations, DfE advises that the approach is reviewed following the introduction of the revised CIL Regulations on 1st September 2019. The CIL Charging Schedule should be  |

<sup>&</sup>lt;sup>3</sup> PPG on viability and planning obligations: https://www.gov.uk/government/collections/planning-practice-guidance

| Ref.<br>No. | Respondent | Policy/<br>Para | Comments   |
|-------------|------------|-----------------|--|
|             |            |                 | reviewed alongside the Local Plan review, giving consideration to new Planning Practice Guidance on viability, CIL and planning obligations as well as the new CIL Regulations which remove the pooling limitation on planning obligations and allow both CIL and Section 106 funding to be used for the same item of infrastructure. These considerations are fundamental to your assessment of the deliverability of the plan, including the size of any infrastructure funding gap and how developer contributions should be secured. All phases and types of education should be considered, including the need for special educational needs provision, with needs and plans for provision set out in the plan.  20. We note the statement in the IDP that provision of schools will form part of the calculation of CIL and additional funding sources will need to be considered. In light of the removal of the Section 106 pooling restriction and increased flexibility in how CIL and Section 106 funds are used, we recommend that the Council revisit this matter and consider using Section 106 planning obligations for the provision of new schools and school expansions in all cases where the development will give rise to a need for new school places and there is insufficient capacity in applicable schools to meet that need. It is important to consider the size of any CIL funding gap and whether there will be sufficient CIL funds available to cover the cost of these school places. If CIL will be insufficient or unavailable at the point of need, it would be preferable to seek developer contributions through a planning obligation, to mitigate the direct impacts of development.  One of the tests of soundness is that a Local Plan is 'effective', meaning the plan should be deliverable over its period. In this context and with specific regard to planning for schools, there is a need to ensure that education contributions made by developers are sufficient to deliver the additional school places required to meet the increase in demand generated by new developme |

| Ref.<br>No. | Respondent                 | Policy/<br>Para | Comments  |
|-------------|----------------------------|-----------------|---|
| NO.         |                            | raia            | 3. In addition to this, we request a minor amendment either to this policy or its supporting text, to clarify that developer contributions may be secured retrospectively, when it has been necessary to forward fund infrastructure projects in advance of anticipated housing. In order to comply with this national policy, the Local Plan should safeguard land for the provision of new schools and school expansions where appropriate. When new schools are developed, local authorities should also seek to safeguard land for any future expansion of new schools where demand indicates this might be necessary, in accordance with Planning Practice Guidance and DfE guidance on securing developer contributions for education. <sup>4</sup> Crawley Borough Council should also have regard to the Joint Policy Statement from the Secretary of State for Communities and Local Government and the Secretary of State for Education on Planning for Schools Development <sup>5</sup> (2011) which sets out the government's commitment to support the development of state-funded schools and their delivery through the planning system. In light of the above and the Duty to Cooperate on strategic priorities such as community infrastructure (NPPF para 24-27) <sup>6</sup> , DfE encourages close working with local authorities during all stages of planning policy development to help guide the development of new school infrastructure and to meet the predicted demand for primary and secondary school places. Please add DfE to your list of relevant organisations with which you engage in preparation of the plan.  Where there is significant cross-boundary movement of school pupils between a borough and adjoining areas, DfE recommends that the Council covers this matter and progress in cooperating to address it as part of its Statement of Common Ground. <sup>7</sup> This should be regularly updated during the plan-making process to reflect emerging agreements between participating authorities and the Council's own plan-making progress.  As recommended above, construction costs and land requirements shoul |
| REP/<br>012 | Department<br>of Education | IN2             | Policy IN2 considers the provision of new infrastructure. With regards to education, the relevant elements of the policy are that community facilities (including education) may be provided alongside allocated housing sites where there is evident need, suitability in relation to the community needs and compliance with other relevant planning policies.  6. It should be noted that the NPPF (paragraph 94) sets out that:   |

https://www.gov.uk/government/publications/delivering-schools-to-support-housing-growth
 https://www.gov.uk/government/publications/national-planning-policy-framework--2
 NPPF paragraph 24-27 specifies that this collaborative working should include infrastructure providers.
 NPPF paragraph 27; and the PPG on Plan-Making - https://www.gov.uk/guidance/plan-making#maintaining-effective-cooperation
 https://www.gov.uk/government/publications/delivering-schools-to-support-housing-growth

| Ref.<br>No. | Respondent | Policy/<br>Para | Comments   |
|-------------|------------|-----------------|--|
|             |            |                 | It is important that a sufficient choice of school places is available to meet the needs of existing and new communities. Local planning authorities should take a proactive, positive and collaborative approach to meeting this requirement, and to development that will widen choice in education.   |
|             |            |                 | 7. As such, the policy approach at IN2 must reflect the need for sufficient choice and proactivity in planning for school places, rather than simply relating to existing communities.   |
|             |            |                 | 8. The policy goes on to state that: Subject to the requirements above, education facilities may be considered acceptable as an alternative use on sites allocated for uses including housing where the educational need met is demonstrated to outweigh the needs that would have been met by the allocated use(s).   |
|             |            |                 | 9. Whilst we welcome the inclusion of specific reference to education provision as requested in DfE's Reg 18 representations, this specific wording is too restrictive and could lead to challenges when delivering much needed school places as part of this policy. Indeed, the IDP notes that there is a need for c.8-10FE of secondary school capacity and no suitable sites have yet been identified. It would therefore be advisable to create a more supportive and proactive policy position in relation to school place planning. When implemented, the policy would require the applicant to demonstrate that the education development would meet needs outweighed by the need for new housing. This comparison exercise is inherently flawed as it is not possible to compare the acuteness of education need versus housing need. In any case, a shortage of school places would be exacerbated further by new housing development that does not include sufficient provision. Without a sufficiently flexible approach to infrastructure delivery, to encourage the location of infrastructure where new housing is located, the plan is not sound.  DfE supports the sustainability objectives of draft Policy IN2 (New Infrastructure Provision). As explained above, DfE recommends that sites for schools are allocated in the plan, but in the absence of specific allocations the plan should at least recognise that essential community infrastructure such as schools may be considered an acceptable alternative use to other allocated uses, provided the location is proven to be environmentally sustainable and suitable to meet the needs of the community served. This is important in view of the land availability constraints in the borough and the importance of providing infrastructure for existing and new communities. It would also align with the "great weight" placed on the provision of school places in the NPPF. Making this clear in the plan would simplify the decision-making process when planning applications are considered. DfE requests this clarification in answer |

\_

<sup>&</sup>lt;sup>9</sup> PPG on Plan-Making: https://www.gov.uk/guidance/plan-making#maintaining-effective-cooperation

| Ref.<br>No. | Respondent              | Policy/<br>Para | Comments  |
|-------------|-------------------------|-----------------|---|
|             |                         |                 | DfE would be particularly interested in responding to any update to the IDP/Infrastructure Funding Statement, viability assessment or other evidence relevant to education which may be used to inform local planning policies and CIL charging schedules. As such, please add DfE to the database for future consultations on relevant plans and proposals.  |
|             |                         |                 | Suggested Modifications: Therefore, we would propose the following changes to the policy: The provision of community facilities alongside housing within sites allocated for uses including housing may will be considered acceptable where: - there is an evident need for the type of facility concerned; - the infrastructure/facilities are suitable to meet the needs of the community served and the needs of future communities; - the proposal complies with other policies in this Plan, including any site-specific requirements for additional or replacement services,  |
| REP/<br>012 | Department of Education | Viability       | The viability assessment for the Local Plan should take into account the full education needs and likely costs of provision associated with the level of development proposed, in accordance with Planning Practice Guidance on viability and DfE's guidance for local authorities on securing developer contributions for education. Viability assessment should inform options analysis and site selection, with site typologies reflecting the type and size of developments that are envisaged in the borough/district. The total cumulative cost of complying with all relevant policies should not undermine deliverability of the plan, so it is important that anticipated education needs and costs of provision are properly incorporated in the Local Plan evidence base, to inform local decisions about site selection and infrastructure priorities. It is important that Local Plan viability factors in the cost of providing new school places as developers are expected to contribute towards this proportionally.  In determining the number of early years children, school pupils and post-16 students likely to arise from development (an essential step before understanding the cost of provision), you may be interested in DfE's planned pupil yield methodology, which we aim to publish by the end of this year. This will enable a consistent approach among local authorities to the calculation of pupil yields, based on local evidence from recent developments. In the meantime, existing local approaches to estimate pupil yields remain valid and the Local Plan viability assessment and other evidence should include assumptions about the number of new school places generated by the level development required.  Suggested Modifications: |
|             |                         |                 | DfE can offer the following advice in relation to build cost evidence for the delivery of schools.  DfE's Guidance <sup>11</sup> advises that the assumed cost of school places should be based on the national average costs (for both new schools and school expansions) published in the DfE school place scorecards. The scorecards and their supporting guidance direct you on how to adjust the averages to factor in regional variation. It is advised that the national average is used as a baseline,  |

<sup>&</sup>lt;sup>10</sup> Planning Practice Guidance at https://www.gov.uk/government/collections/planning-practice-guidance and DfE guidance at https://www.gov.uk/government/publications/delivering-schools-to-support-housing-growth.

https://www.gov.uk/government/publications/delivering-schools-to-support-housing-growth
 https://www.gov.uk/government/collections/school-places-scorecards

| Ref.<br>No. | Respondent            | Policy/<br>Para      | Comments   |
|-------------|-----------------------|----------------------|--|
|             |                       |                      | as local evidence is likely to provide too small a sample for underpinning a robust evidence approach. However, for particular projects where there are known abnormals or other evidence for higher costs, these can be used instead. Please also refer to paragraph 17 of the Guidance regarding Special Educational Needs school places.  Conclusion  Finally, I hope the above comments are helpful in assessing CBC's Local Plan viability, with specific regard to the provision of new school places as critical social infrastructure.  Please notify DfE when any further evidence is published.  Please do not hesitate to contact me if you have any queries regarding this response. DfE looks forward to continuing to work with you and CBC to develop a sound Local Plan which will aid in the delivery of new schools. |
| Enviro      | onment Agei           | ncy                  |  |
| REP/<br>062 | Environment<br>Agency | Vision para.<br>2.34 | Dear Sir/Madam  Crawley Submission Local Plan Regulation 19 Consultation  Thank you for consulting us on the draft Local Plan.  Having reviewed your document, we find it "SOUND" subject to some minor changes for clarification purposes.  DRAFT LOCAL PLAN  Crawley 2035  Paragraph 2.34 (page 25)  The last 2 sentences of the paragraph – "Another point that should possibly be included in the section of environmental sustainability is the risk of stress on sewage infrastructure as the population grows. This may lead to negative impacts on water   |
|             |                       |                      | quality." These comments were provided by us after reviewing the draft Local Plan, which have been included in this paragraph, however, this does not explain whether the issue of stress on sewage infrastructure is being included in the Local Plan or not. Please clarify whether stress on sewage infrastructure will be considered in this section on environmental sustainability.  |
| REP/<br>062 | Environment<br>Agency | SD1                  | Sustainable Development Strategic Policy SD1: Presumption in Favour of Sustainable Development We recommend the following for clarification purposes. Although this policy is directed at Sustainable Development, there is no reference to water resources / water quality. As water quality is closely related to water use, which in turn is an important part of sustainable development.  Suggested Modifications: We would recommend an additional strategic objective within SD1 to ensure that the water environment is also a consideration. For example, no development should impact negatively on the quality or status of water bodies.   |
| REP/<br>062 | Environment<br>Agency | IN1                  | Infrastructure Provision Strategic Policy IN1: Infrastructure Provision Last Paragraph "Where appropriate, developer contributions will be sought in the form of planning obligations to address site specific issues, in accordance with the tests in the CIL Regulations."  Suggested Modifications:   |

| Ref.<br>No. | Respondent            | Policy/<br>Para   | Comments   |
|-------------|-----------------------|-------------------|--|
|             |                       |                   | Considering the threat to water quality from the growing population and large developments, it would be beneficial to include water quality monitoring in section 106 agreements to ensure no deterioration of the status of water bodies, especially with large developments. Monitoring should be during construction and post-construction. Water quality should be more clearly highlighted as a concern, as has been done for example with air quality and green infrastructure. Water quality has been included within infrastructure, but impacts on water quality are wide ranging and not only related to provision of sewage infrastructure.   |
| REP/        | Environment           | GAT1              | Gatwick Airport  |
| 062         | Agency                |                   | Development of the Airport Strategic Policy GAT1: Development of the Airport with a Single Runway We support this policy. We welcome the reference in Policy GAT1 regarding flood risk in relation to the development of Gatwick Airport with a single runway. Areas of the Airport are at risk to fluvial flooding, additional areas with impermeable surfaces could also lead to an increase in the rate and volume of surface water runoff. Future development at the Airport will need to ensure that flooding can be managed on site and not increase the risk to flooding elsewhere.   |
| REP/<br>062 | Environment<br>Agency | H2                | Meeting Housing Needs Strategic Policy H2: Key Housing Sites Housing, Biodiversity and Heritage Site  Land east of Balcombe Road/Street Hill, Pound Hill This policy needs to be amended for clarification purposes before we can support it.  Suggested Modifications:  This allocation of this site must also ensure that biodiversity net gain is achieved, and that sufficient corridor for wildlife is retained along the stream corridor as highlighted in the previous local plan.  The highlighting of the area for housing is not helpful as it includes areas of floodplain along the stream corridor and does not therefore demonstrate full protection of the site's assets. We therefore recommend the way housing area is highlighted is altered or some of the principles of the development change. E.g. reducing the amount of land take by the proposed housing allocation.  Forge Farm (page 150)  It is not clear from the mapping where the additional housing supply land is proposed. Given the amount of semi natural habitat covering remaining areas of this site and the requirement to provide biodiversity net gain the authority may need to think strategically whether on site net gain is realistic and may have to work with neighbouring authorities in order to help provide strategic corridors for wildlife elsewhere.  No significant new sites are proposed within the borough boundaries.  It would be helpful if supplementary guidance looks realistically at how Biodiversity Net Gain can be achieved in collaboration with neighbouring authorities. |
| REP/<br>062 | Environment<br>Agency | GI1<br>GI2<br>GI3 | Green Infrastructure & Biodiversity Strategic Policy GI1: Green Infrastructure; Strategic Policy GI2: Biodiversity and Net gain; Strategic Policy GI3: Biodiversity Sites We support these policies  |
| REP/        | Environment           | SDC1              | Sustainable Design and Construction  |
| 062         | Agency                | SDC3              | Strategic Policy SDC1: Sustainable Design and Construction; Policy SDC3 Tackling Water Stress  |

| Ref.<br>No. | Respondent            | Policy/<br>Para | Comments   |
|-------------|-----------------------|-----------------|--|
|             |                       |                 | We support these policies.  There is one instance of the phrase "extreme water stress" in Paragraph 15.5. Elsewhere (and in the Sustainability Appraisal) your terminology is consistent with our own, as we pointed out in the Regulation 18 consultation. We use "serious water stress". We support the need to tackle the serious water stress in the borough, and welcome the amount of attention this is given in the Plan. In particular, we are pleased to see Strategic Policy SDC3 specifically devoted to tackling water stress. We support the requirement for domestic developments to meet the 110 litres per person per day standard. The more stringent 100 litres target is supported by the ambition of Southern Water in its Water Resources Management Plan for average consumption across all homes by 2040. The target of 80 litres proposed for significant, strategic scale developments will be challenging, but will help in reducing the overall average to nearer 100. The mention of greywater reuse and rainwater harvesting in para 15.39 is appropriate in the context of achieving 80 litres.  We welcome the requirement in both Strategic Policies SDC1 and SDC3 for new non-domestic buildings to achieve the BREEAM Excellent standard except where not technically feasible.  We note that the Water Cycle Study has yet to be updated, and the justification for these high standards rests partly on the conclusions of the previous one. We hope the new document will also support the policies presented.  In section 15.42, the requirement for non-domestic (and domestic) developments to install meters is not confined to water stressed  |
| REP/<br>062 | Environment<br>Agency | EP1             | areas. This is the norm, unless it concerns extensions, and nearly all non-domestic properties are already metered anyway.  Environment Protection Flood Risk (page 196) -Paragraphs 16.7 Development and Flooding - 16.13 The draft Local Plan recognises the need to ensure that the risk to flooding is an essential factor to take into account as part of the ongoing development of Crawley Borough, this is highlighted by sections 16.7 and 16.13. Importantly, these paragraphs state that development must be planned with flood risk in mind, both in terms of protecting Crawley residents, and ensuring that flood risk is not increased elsewhere. In addition, the Local Plan recognises that climate change should form part of the assessment process when considering development in relation to flood risk. These are essential factors in ensuring that any future development could be considered as sustainable.  The Strategic Flood Risk Assessment (SFRA) and updated flood risk modelling for the Upper Mole Catchment are referenced within the draft Local Plan, Sustainability Appraisal, and also within the draft infrastructure plan. The updated flood risk modelling is likely to, in some areas, change the extent of the areas that are considered to be at risk to fluvial flooding from main rivers. We note that comment is made by Crawley in the draft plan that the SFRA and the Upper Mole modelling are currently being updated. Once these two items have been updated, this should be reflected with the draft Local Plan and its supporting evidence base.  Strategic Policy EP1: Development and Flood Risk  We support this policy  The requirements of the NPPF and associated PPG Flood Risk and Coastal Change are interpreted within and incorporated into Strategic Policy EP1. The manner in which the draft Local Plan sets out the requirements of the NPPF and its associated Flood Risk and Coastal change PPG within EP1 appear to be reasonable. Section 16.20 sets out the definition of Flood Zone 3b, this definition has been previously agreed with the Envi |

| Ref.<br>No. | Respondent            | Policy/<br>Para | Comments   |
|-------------|-----------------------|-----------------|--|
| REP/<br>062 | Environment<br>Agency | EP2             | Non-strategic Policy EP2: Flood Risk Guidance for Householder Development and Small Non-Residential Extensions We support this policy This sets out guidance for householder development and small non-residential extensions. The inclusion of this policy is welcomed, small scale development can have a negative cumulative impact on flood risk, as well as being at risk to damage that flooding causes. The requirement to provide a Flood Risk and Resilience Statement for these types of development offers clear guidance on how to approach smaller scale development at risk to flooding, whilst ensuring the information that needs to be provide is appropriate to the nature and scale of these types of development. It is noted that EP2 contains descriptions of the types of development that fall under this Policy, which should assist in determining when a full Flood Risk Assessment is needed, and when a Flood Risk and Resilience Statement is appropriate. We welcome the reference in Policy GAT1 regarding flood risk in relation to |
|             |                       |                 | the development of Gatwick Airport with a single runway. Areas of the Airport are at risk to fluvial flooding, additional areas with impermeable surfaces could also lead to an increase in the rate and volume of surface water runoff. Future development at the Airport will need to ensure that flooding can be managed on site and not increase the risk to flooding elsewhere.   |
| REP/<br>062 | Environment<br>Agency | EP3             | Strategic Policy EP3 Land Quality We support this policy. We are pleased to note the inclusion of requirements to investigate, and if necessary, remediate potentially contaminated land, and to only permit development that has the potential to cause land or water contamination, with appropriate mitigation measures.  |
| REP/<br>062 | Environment<br>Agency | ST4             | Sustainable Transport Strategic Policy ST4 Safeguarding of a Search Corridor for a Crawley Western Link Road We do not support the inclusion of the route option for the reasons set out below. Policy ST4 has a significant potential clash with Willoughby Fields (LNR) and Local Wildlife Site.  Suggested Modifications: It is therefore recommended that this site is highlighted on the proposals map and the safeguarding/search corridor is widened so that important wildlife areas can be avoided should the decision be taken to proceed with this proposal. At this stage we cannot  |
| REP/<br>062 | Environment<br>Agency | SA/SEA          | SUSTAINABILITY APPRAISAL  Water resources and efficiency In the table below para 5.11, "Reduction of Water Consumption" is one of the key topics, but there is no relevant assessment criterion.  References on p51 & p86: Thames Water has published a "Revised draft Water Resources Management Plan 2019" and updates to it. Southern Water has published a final "Water Resources Management Plan 2020–70" South East Water has published a final "Water resources management plan 2019".  SES Water has published a "FINAL Water Resources Management Plan 2019" Page 206 - Appendix A: Sustainability Objectives – To promote sustainable use of water resources and improving the quality of water bodies should one of the key sustainability objectives. Water resources and water quality are often forgotten because these issues are excluded when listing main objectives.  |

| Ref.<br>No. | Respondent          | Policy/<br>Para                      | Comments   |
|-------------|---------------------|--------------------------------------|--|
|             |                     |                                      | Page 195 - 15.43 The EU Water Framework Directive establishes a framework for the protection of inland surface waters (rivers and lakes), transitional waters (estuaries), coastal waters and groundwater. The government has stated that the environmental protections arising from this and other EU legal instruments will remain in place after the UK leaves the European Union, and the 2018 '25 year Environment Plan' has announced the intention to improve 'at least three quarters of our waters to be close to their natural state as soon as practicable'138. The council supports this work through the proper and sensible management of water in all new development.  It is encouraging that the council supports protection of the water environment although this needs to be reflected further in the objective SD1 of the draft Local Plan.   |
|             |                     |                                      | Flood Risk  Due to the flood risk that exists within Crawley and the constraints in terms of available land for future development, ensuring that there is suitable and robust Policy to ensure that flood risk is suitably assessed and managed is essential. The inclusion of specific Policy within the draft Local Plan and the Sustainability Appraisal (SA) in relation to flood risk is noted and welcomed. The SA highlights that without specific local Policy related to flood risk management, National Policy and guidance, as well as Environment Agency advice, would be followed. However, Crawley have recognised that having local Policy would better inform future development proposals in terms of flood risk, especially in the face of climate change. This is welcomed, we are supportive of Crawley's approach in the choice of Option 2 for Policy EP1.  In terms of Policy EP2, the choice of Option 1 is also supported. This type of development can have a cumulative impact on flood risk, by providing specific guidance on smaller scale development it also offers those who wish to carry out, for example, householder extensions in flood risk areas, clear guidance on how to approach making an application.  We hope you find our comments useful. If you have any queries please do not hesitate to contact me. |
| Highv       | ways England        |                                      |  |
| REP/<br>011 | Highways<br>England | SD3<br>EC1<br>H1<br>H2<br>ST1<br>ST4 | Highways England has been appointed by the Secretary of State for Transport as strategic highway company under the provisions of the Infrastructure Act 2015 and is the highway authority, traffic authority and street authority for the strategic road network (SRN). The SRN is a critical national asset and as such Highways England works to ensure that it operates and is managed in the public interest, both in respect of current activities and needs as well as in providing effective stewardship of its long-term operation and integrity. We will therefore be concerned with proposals and policies that have the potential to impact the safe and efficient operation of the SRN. With regards to Crawley, the SRN comprises the M23 and A23, with the M25 nearby.   |
|             |                     |                                      | Crawley's Unmet Housing Need/ Developments in Vicinity of Crawley  We note that "Even with further development within the borough, Crawley will not be able to meet its housing needs in full and possibly not all of its employment needs", with a need for 11,280 dwellings (with 5,355 planned for delivery 2020-2035) and 20,541 new jobs. As a result, there is a requirement for neighbouring authorities (especially Horsham, Mid Sussex and Reigate & Banstead) to accommodate Crawley's unmet needs (5,925 dwellings).  It is Highways England's view that in order for the overall Local plan and individual developments to accord with national planning and transport policy full, timely coordination with neighbouring authorities will need to be undertaken in assessing the transport impacts upon the local and strategic road networks. This will especially be the case with regard to the significant development to be  |

| Ref.<br>No. | Respondent | Policy/<br>Para | Comments   |
|-------------|------------|-----------------|--|
| 140.        |            | T ulu           | sited in neighbouring authorities just outside Crawley's boundaries. The sites include the prospective West of Ifield development with associated Crawley Western Relief or Link Road (as outlined in policy ST4) and Horley Business Park developments. In this respect, we note that para 1.14 states "Transport Modelling is to be updated taking into account the cumulative impacts of plans, policies and proposals within adjoining authorities".  We note that in addition to development just outside the borders of Crawley, there is the prospective expansion Gatwick Airport and/or North Crawley Area Action Plan as outlined in SD3 within the borough. |
|             |            |                 | Transport Evidence Base  |
|             |            |                 | We note that the transport evidence base in support of the Local Plan has yet to be prepared, despite the Council consulting on its Reg. 19 plan.  |
|             |            |                 | We set out our position in June 2019 when consulted on the Infrastructure Plan. It is that because the Local Plan Review involves a change from the current adopted Crawley 2030 Local Plan in terms of the plan years and housing numbers, an updated, robust Transport Assessment will be required.  |
|             |            |                 | It should include evidence on the location of strategic development within the borough. Associated with this, and in their own right, the evidence base will require assessments for the M23 Junctions 9 to 11 and along the M23 Spur to Gatwick. This because the model used previously is now unlikely to be suitable for further use.   |
|             |            |                 | In this respect, we note that the need for an updated Transport Assessment is acknowledged in Chapter 17, and we have recently been liaising separately with Crawley Borough Council on our input to the transport modelling brief.  |
|             |            |                 | We therefore look forward to working with Crawley Borough Council and receiving further information on the transport modelling for review.   |
|             |            |                 | Until this Transport Assessment is undertaken and agreed, together with any mitigation required (demonstrated to be in accordance with standards, fully funded and deliverable), Highways England will have no option but to object to the development proposals outlined in the revised Crawley Local Plan 2020-2035.   |
|             |            |                 | Assessment of Individual Developments  |
|             |            |                 | It should also be noted that all significant developments (even those allocated in the Local Plan), will need to be supported by a robust Transport Assessment (as outlined in policy ST1). In accordance with NPPF and C2/13 Transport Assessment must consider the impact of the development on the Strategic Road Network for the opening year and a future year equivalent to a) 10 years after the application is submitted or b) the end of Local Plan or c) the date at which the whole development is completed, whichever is latest.  |
|             |            |                 | Therefore, as things stand at this point in time, we do not consider the Local Plan to be legally compliant, sound or compliant with the duty to co-operate.   |
|             |            |                 | However, this is not to say that it cannot be made so (for example, we are content with the Council's current transport base tender document that sets out the required work to be completed), and we look forward to working with the Council and the appointed consultants on the above and any other relevant matters.  |
|             |            |                 | Suggested Modifications:   |

| Ref.<br>No. | Respondent          | Policy/<br>Para | Comments   |
|-------------|---------------------|-----------------|--|
|             |                     |                 | It should also be noted that all significant developments (even those allocated in the Local Plan), will need to be supported by a robust Transport Assessment (as outlined in policy ST1). In accordance with NPPF and C2/13 Transport Assessment must consider the impact of the development on the Strategic Road Network for the opening year and a future year equivalent to a) 10 years after the application is submitted or b) the end of Local Plan or c) the date at which the whole development is completed, whichever is latest.  Therefore, as things stand at this point in time, we do not consider the Local Plan to be legally compliant, sound or compliant with the duty to co-operate.  However, this is not to say that it cannot be made so (for example, we are content with the Council's current transport base tender document that sets out the required work to be completed), and we look forward to working with the Council and the appointed consultants on the above and any other relevant matters.   |
| Histo       | ric England         |                 |  |
| REP/<br>061 | Historic<br>England | SD1             | Crawley Submission Local Plan Regulation 19 Consultation Thank you for your email of 20 January 2020 inviting comments on the above consultation document.  As the Government's adviser on the historic environment Historic England is keen to ensure that the protection of the historic environment is fully taken into account at all stages of the planning process. This includes formulation of local development policy and plans, supplementary planning documents, area and site proposals, and the on-going review of policies and plans.  There are many issues and matters in the consultation document that are beyond the remit and concern of Historic England and our comments are, as required, limited to matters relating to the historic environment and heritage assets. We note that as an early stage in the formulation of a local plan the current document may be subject to significant change and consequently we consider it appropriate to limit our comments to more general matters; we will comment more specifically and in detail at later stages in the plan making process as appropriate. In this respect, you should not take the comments below as the definitive view of Historic England on the matters contained in the plan; they are provided for general guidance in the iterative process of preparing appropriate policies for the historic environment.  The objective of the National Planning Policy Framework, inter alia, to set out a positive and clear strategy for the conservation, enjoyment and enhancement of the historic environment (NPPF, Paragraphs 185); and contain strategic policies to deliver the conservation and enhancement of the historic environment (NPPF, Paragraphs 20 d)). These underpin the purpose of the planning system to achieve sustainable development.  We welcome the statement within the Crawley 2035: A Vision section that 'The rich heritage which has shaped what the town is today will be respected, protected and enhanced'. We support the overarching policy in this respect, Strategic Policy SD1: Presumption in Fa |
| REP/<br>061 | Historic<br>England | SD3             | We have no objection in principle to the designation of Strategic Policy SD3: North Crawley Area Action Plan but it should be noted that there are a number of designated heritage assets (listed buildings and scheduled monuments) within the defined area that would need to be taken account of in future planning of the area. This includes, in particular, listed buildings within and adjacent to the 'Indicative Search Corridor for the Western Link Road (Policy ST4)'.   |

| Ref.<br>No. | Respondent          | Policy/<br>Para | Comments   |
|-------------|---------------------|-----------------|--|
| REP/<br>061 | Historic<br>England | CL2             | We note, and support, that Strategic Policy CL2: Making Successful Places: Principles of Good Urban Design requires good design that reflects the defining characteristics of each neighbourhood within the plan area, and that reinforces the existing character and distinctiveness of each; and, that the protection and enhancement of heritage assets is integral to this.  |
| REP/<br>061 | Historic<br>England | CL3             | We support Strategic Policy CL3: Local Character and Design of New Development; particularly in its reference to protecting, enhancing and reinforcing 'heritage assets and their settings'.  The location, design and use of future development can contribute to local identity and distinctiveness, and safeguarding heritage significance. We agree that Policies CL4-CL6 set out a series of design parameters that will help to ensure that high-quality design is achieved in new development and sustainable forms of urban planning are delivered, including the protection of heritage assets.   |
| REP/<br>061 | Historic<br>England | CL7             | We support Strategic Policy CL7: Important and Valued Views and the supporting reasoned justification that seek to protect views of heritage assets and within historic areas.   |
| REP/<br>061 | Historic<br>England | CL8             | Strategic Policy CL8: Development Outside the Built-Up Area is supported.  |
| REP/<br>061 | Historic<br>England | DD1             | In Strategic Policy DD1: Normal Requirements of All New Development we suggest inclusion of a reference to heritage in bullet b); e.g. 'Retain and reuse existing buildings occupying a site or demonstrate why this is not feasible, viable or desirable. This is particularly relevant in the case of building, structures or landscape features that are of heritage significance or contribute to local character, setting and context'.   |
| REP/<br>061 | Historic<br>England | DD7             | We support Non-Strategic Policy DD7: Advertisements in its references to considering the effects on the character of the locality, including 'scenic, historic, architectural or cultural value or features' in sub-paragraph a).  |
| REP/<br>061 | Historic<br>England | HA1             | We support the broad intention of Strategic Policy HA1: Heritage Assets  Suggested Modifications:  But suggest the following amendments to strengthen the purpose of the policy and better reflect the intentions of the NPPF: Revise the final bullet point of the first paragraph to read Other assets with non-designated archaeological interest, assets of equivalent significance to scheduled monuments. Especially within Archaeological Notification Areas in Crawley identified by West Sussex County Council to reflect NPPF paragraph 194 and footnote 63.  In paragraph 2 replace 'not lost' with conserved and enhanced to meet the test of NPPF paragraph 194.  Add into paragraph 4 – 'If, in exceptional circumstances, as defined by paragraph 194 of NPPF, And it has been demonstrated to achieve substantial public benefits that outweigh that harm or loss,' to reflect the intention of NPPF paragraph 195.  Amend paragraph 5 to: 'In exceptional cases where a heritage asset is considered to be suitable for loss or replacement, and it has been demonstrated its site is essential to the development's success by being in accordance with the above criteria, proposals will be subject to a requirement to record the asset(s) concerned. The scheme of investigation, including the Historic England Recording Level, is to be agreed with the council in advance of its implementation and will reflect the importance and nature of the asset and the impact of the proposal'. This wording would better reflect NPPF paragraphs 195 and 196.  We would like assurance that an up-to-date Evidence Base exists for the historic environment elements of the Crawley Local Plan or that such is in preparation. Paragraph 1.14 of the draft Local Plan includes reference to 'ASEQs and Locally Listed Buildings Heritage Assessment; Landscape Character Assessment; Historic Parks & Gardens Review;' which date from 2010, 2012, |

| Ref.<br>No. | Respondent                     | Policy/<br>Para | Comments   |
|-------------|--------------------------------|-----------------|--|
|             |                                |                 | and 2013 respectively. We have been unable to locate any other directly relevant more recent reports or studies. Paragraph 6.8 et al refer to the Crawley Heritage Strategy (2008), but no update to this appears to exist. The only other reference to possible evidence is given in footnote 61 on page 78.  A Heritage Topic Paper or similar assessment document prepared in advance of, or alongside (if not already undertaken), the local plan can be a useful tool to amplify and elaborate on the delivery of the positive heritage policies in the Local Plan. Some local planning authorities have chosen to support their conservation strategy within the Local Plan using a topic specific SPD.  These comments are based on the information provided by you at this time and for the avoidance of doubt does not reflect our obligation to advise you on, and potentially object to, any specific development proposal which may subsequently arise from this or later versions of the plan and which may, in our view, have adverse effects on the historic environment.  If you would like further advice on the content of this letter or to discuss how the draft Local Plan could be revised to better reflect the intention of the NPPF, please contact me.   |
| REP/<br>061 | Historic<br>England            | HA2             | We support policy Strategic Policy HA2: Conservation Areas.  |
| REP/<br>061 | Historic<br>England            | HA4             | Strategic Policy HA4: Listed Buildings and Structures is supported.  |
| REP/<br>061 | Historic<br>England            | HA7             | Strategic Policy HA7: Heritage Assets of Archaeological Interest is supported.   |
| REP/<br>061 | Historic<br>England            | ST4             | Strategic Policy ST4: Safeguarding of a Search Corridor for a Crawley Western Link Road  – see comment above. Heritage assets are likely to be impacted by a road in the area indicated in the map on page 214 and these should be factored into any assessment of the appropriate route alignment.  |
| REP/<br>061 | Historic<br>England            | SA/SEA          | Crawley Local Plan Strategic Environmental Assessment Scoping Report Thank you for your email of 20 January 2020 inviting comments on the Scoping Report for the above strategic environmental assessment. Historic England is a statutory consultation body in relation to the SEA Directive in regard to any matters affecting the historic environment. We are content that the scoping report for Crawley Local Plan adequately covers the issues that may arise in respect of the potential effects of proposed development sites on heritage assets.  Historic England has prepared generic guidance with regards to our involvement in the various stages of the local plan process which you may find helpful in preparing the Sustainability Appraisal. This is available to download here:  https://historicengland.org.uk/images-books/publications/sustainability-appraisaland-strategic-environmental-assessment-advice-note-8/.  This opinion is based on the information provided by you and for the avoidance of doubt does not affect our obligation to advise you on, and potentially object to any specific development proposal which may subsequently arise from this or later versions of the plan which is the subject to consultation, and which may, despite the SEA, have adverse effects on the historic environment. |
|             | nam District (                 |                 |  |
| REP/<br>033 | Horsham<br>District<br>Council | SD3             | Thank you for consulting us on the Draft Crawley Borough Local Plan 2020 -2035. We are grateful for the opportunity to be able to comment on your emerging plan. Horsham District Council recognises that your authority faces considerable challenges in ensuring it can meet the future needs of Crawley within what is a tightly bound administrative area. Overall we consider that the plan has   |

| Ref.<br>No. | Respondent                     | Policy/<br>Para | Comments  |
|-------------|--------------------------------|-----------------|---|
|             |                                |                 | positively sought to balance the provision of those future needs with other wider objectives in a manner that contributes to achieving sustainable development.  I would also take the opportunity to reaffirm Horsham District Council's commitment to continued close cooperation and joint working between our councils, reflecting our joint housing market area and common functional economic market area.  We do have a number of detailed comments on the draft document, which follow and build on comments made in our letter dated 16 September 2019 responding to the earlier Regulation 18 consultation on the Crawley Borough Local Plan 2020-2035. We will provide these separately using comment forms for your ease of reference and inputting, but I have nonetheless set these out together in this letter – the comments that follow are identical word-for-word to the comment forms.  We support this policy in principle, but consider its effectiveness could be improved. It is recognised the AAP will provide opportunities to increase housing and employment provision within Crawley Borough, and this should feed into an assumption that the unmet need will be reduced (see further comments on Policy HP1 in particular). |
|             |                                |                 | Suggested Modifications: Request that specific reference is made to fact that the safeguarded land extends into Horsham district, therefore close joint working will be needed to ensure a consistent approach between the AAP and Horsham LP policy on Gatwick safeguarding going forward.   |
| REP/<br>033 | Horsham<br>District<br>Council | CL4             | We support this policy in principle, but consider its effectiveness could be improved.  Suggested Modifications:  Change sought: Request clearer cross reference to Policy CL4 which specifies minimum densities.   |
| REP/<br>033 | Horsham<br>District<br>Council | CL5             | We support this policy in principle, but consider it is not justified as stands and that its effectiveness could be improved.  We welcome that the policy sets out minimum densities that are higher than previously used.  This is an important means of ensuring no stone is unturned in seeking to maximise meeting identified housing needs in Crawley. However it is not clear what the evidence is for selecting these specific density ranges. This should be made fully transparent to ensure that the policy is justified.  It is also not clear from this policy exactly where these densities would apply: although examples are given, this does not provide sufficient certainty. Therefore the policy is not fully effective.  Suggested Modifications:  Change sought: It is considered necessary to prepare a densification study to consider, amongst other things, appropriate densities. This should include a spatial analysis of what is appropriate, or transparently present the evidence already gathered to evidence this.   |
| REP/<br>033 | Horsham<br>District<br>Council | DD1             | We support this policy which is clear in its encouragement of efficient use of land as part of good design.   |
| REP/<br>033 | Horsham<br>District<br>Council | OS1             | We support this policy in principle, but consider that its effectiveness could be improved.  If an area of open space is surplus to requirements, it presents an opportunity to re-use the site for housing and could potentially include new public recreation space. This in turn helps reduce the unmet development needs.  Suggested Modifications:   |

| Ref.<br>No. | Respondent                     | Policy/<br>Para | Comments   |
|-------------|--------------------------------|-----------------|--|
|             |                                |                 | Change sought: Request that Policy OS1 is worded more positively to more explicitly acknowledge the opportunities presented by surplus open space to support meeting housing need whilst improving recreational opportunities, and to better reflect Policy H3f.   |
| REP/<br>033 | Horsham<br>District<br>Council | EC1             | We support this policy in principle, but consider that its effectiveness could be improved. We note the predicted shortfall in employment land supply and have also noted the request recently made by Crawley Borough Council as part of the Duty to Cooperate for Horsham District to assist in meeting this need.  Horsham District is seeking to significantly increase the number of high quality jobs in the District to ensure that the employment needs of significant housing growth needed in the District is met and provides choice for residents to live and work locally. There is a clear synergy between this and providing for the needs of Crawley. As you will be aware land to the West of Crawley, but is within Horsham District is being promoted for development. Whilst no decision has been made as to whether it would be appropriate to allocate this site, we would expect any strategic housing development in Horsham District to include significant levels of employment of a type that is attractive to new residents of that development, on a '1 job per household' basis, to increase the sustainability of the new community and reduce the need to travel. It is therefore important that the joint working outlined in Strategic Policy EC1 (v) leads to new employment that primarily meets the need of the new communities born of any strategic development.  Suggested Modifications:  Change sought: It is requested that Policy EC1 has text added to clarify that any employment development provided as part of strategic sites 'at' Crawley, but outside its boundaries, is planned to meet the needs of the Crawley/Gatwick FEMA first and foremost, and provide local jobs.  Paragraph 9.23 (Strategic Policy EC1: Sustainable Economic Growth) The effectiveness of Policy EC1 could be further improved by making the change set out below.  Change sought: Amend text to clarify that whilst the scope for strategic employment growth will be investigated as part of a North Crawley AAP, the priority will be to accommodate additional housing within Crawley boroug |
| REP/<br>033 | Horsham<br>District<br>Council | тсз             | We support this policy in principle, but consider it is not justified as stands and that its effectiveness could be improved. It is considered that there may be further opportunities for mixed-use proposals which enhance the town centre to include a greater element of residential development, which can contribute to reducing the unmet need. This should be reflected in the policy. This view has been formed on the premise that there has not been evidence presented alongside the draft Local Plan to quantify opportunities to provide further residential units, of a higher-density nature, to complement and support the vitality of the town centre.  Suggested Modifications:  Change sought: It is considered necessary to prepare a densification study. This should include detailed analysis of redevelopment and regeneration opportunities in the town centre area, in a way that maximises opportunities to address the unmet housing need. This may lead to an increase to the 1,500 net dwellings increase set out in Policy TC3 (iv).   |
| REP/<br>033 | Horsham<br>District<br>Council | H1              | We support aspects of this policy, in particular that all reasonable opportunities will be considered to develop on brownfield sites and surplus green space; capitalise on town centre living, and seek out further opportunities on the edge of Crawley.  However we consider that the policy is not justified as stands, its effectiveness could be improved, and needs further work to demonstrate that it is positively prepared.   |

| Ref.<br>No. | Respondent | Policy/<br>Para | Comments   |
|-------------|------------|-----------------|--|
|             | Respondent | _               | Firstly, we do not consider that the remaining unmet need figure of 5,925 dwellings total has been fully justified. Whilst acknowledging that land supply in Crawley is highly constrained, evidence has not been provided that all opportunities for providing further housing within Crawley's boundary have been exhausted. For example, Policy CL5 sets minimum densities for development, and Policy TC3 identifies a number of Key Opportunity Sites in the Town Centre. Paragraph 11.19 states that at least 1,500 dwellings are anticipated across all of these sites (consistent with Policy H1). Currently, we do not consider that there is clear evidence of how this number has been arrived at, or whether a comprehensive study of opportunity sites within the town centre, and appropriate densities within these, has been undertaken.  Secondly, it is also not clear how opportunities for estate regeneration (and associated densification) have been looked at. The draft Local Plan in paragraph 12.55 states that there are no estate regeneration projects planned in Crawley. We would welcome discussion as to why this has not been taken forward as an option for increasing housing delivery within Crawley Borough whilst also delivering significant community benefits.  Thirdly, we note that the Strategic Housing Land Availability Assessment (SHLAA) supporting the emerging Local Plan makes an assumption that the Gatwick southern runway may still come forward, and incorporates an assumption that maximum permissible noise levels may therefore be exceeded. Whilst we recognise that this situation is complex, this change appears to have had the effect of ruling out large sites of several hectares which had previously been included in the housing trajectory for the 2015 Local Plan. The SHLAA recognises that such sites may be reconsidered as part of the North Crawley Area Action Plan. It is however considered that in advance of such a review, it is not necessarily appropriate to fully rule out sites at this stage, particularly when given the increas |
|             |            |                 | has already been mentioned above, and there are further justifications given for rejecting sites that could be better evidenced, e.g. site adjacent (but not within) a flood risk area, or the higher infrastructure costs associated with redeveloping industrial sites.  To ensure that a robust unmet need figure can be agreed, and the points above are considered further, it is requested that a comprehensive densification study is undertaken, to consider these points and others as appropriate. This is essential to ensure a robust understanding of how much of the Crawley housing needs will remain unmet, and therefore form the basis of the discussions over the extent to which Horsham District Council can meet this need.  We also request an alternative trajectory and target which reflects the likely scenario of some or all of the Gatwick Expansion safeguarding being removed as a result of the forthcoming AAP.  |

| Ref.<br>No. | Respondent                     | Policy/<br>Para | Comments   |
|-------------|--------------------------------|-----------------|--|
|             |                                |                 | This will assist in Duty to Cooperate discussions, and may be critical to the unmet need housing figure should the Gatwick   |
|             |                                |                 | safeguarding policy be removed entirely in the course of the examination.  |
|             |                                |                 | Suggested Modifications:   |
|             |                                |                 | Change sought:   |
|             |                                |                 | <ul> <li>To be effective, and meet the test of positive planning, the policy should additionally refer to opportunities arising from increased densities including increasing building heights and fully exploiting surplus garden land, and estate regeneration.</li> </ul>   |
|             |                                |                 | To ensure that a robust unmet need figure can be agreed, it is requested that a comprehensive densification study is   |
|             |                                |                 | undertaken, to consider points i, ii and iii above, and others as appropriate. This is essential to ensure a robust understanding of how much of the Crawley housing need should in principle be accommodated by neighbouring authorities including Horsham district.  |
|             |                                |                 | It is requested that an alternative trajectory and target which reflects the likely scenario of some or all of the Gatwick Expansion safeguarding being removed as a result of the forthcoming AAP.  |
| REP/<br>033 | Horsham<br>District<br>Council | H2              | We support this policy in principle, but consider it is not justified as stands. As set out in our comments to earlier policies (and in particular Policy H1), there is insufficient evidence to support the overall number of dwellings suggested, given that further sites could be allocated if further investigations through a densification study were made.             |
|             |                                |                 | Suggested Modifications:   |
|             |                                |                 | Change sought: It is considered necessary to prepare a densification study. This should include analysis of whether assumptions built into policies as drafted, for example on town centre redevelopment opportunities, surplus green spaces, and estate regeneration should be different and if so, whether this could yield significant further housing capacity in Crawley. |
|             |                                |                 | It is also requested that reference is made to the alternative scenario of Langley Green and Forge Wood sites coming forward as a result of Gatwick safeguarding being removed (as stated in 12.28), with associated housing capacities and an alternative trajectory and unmet need figure.   |
| REP/        | Horsham                        | H3b             | We support this policy which is clear in its encouragement of efficient use of land in a number of ways.   |
| 033         | District<br>Council            |                 |  |
| REP/        | Horsham                        | H3c             | We support this policy. It is considered that there may be further opportunities for the town centre area and mixed use  |
| 033         | District                       |                 | developments to provide more housing to help meet the unmet need in Crawley, as set out in our comments to Policies H1 and H2.   |
|             | Council                        |                 |  |
| REP/        | Horsham                        | H3d             | We support this policy which encourages efficient use of land through building upwards.  |
| 033         | District                       |                 |  |
|             | Council                        |                 |  |
| REP/        | Horsham                        | H3f             | We support this policy which strikes an appropriate balance between protecting and enhancing valued open spaced whist taking a   |
| 033         | District                       |                 | pragmatic approach to allowing some housing development in certain circumstances.  |
|             | Council                        | ļ               |  |
| REP/        | Horsham                        | H3g             | We support this policy in principle, but consider it is not justified as stands and that its effectiveness could be improved.  |
| 033         | District                       |                 | Given the pressing need for housing in the area and unmet housing need, it is considered imperative that estate regeneration   |
|             | Council                        |                 | opportunities are explored as this is a potential source of additional housing supply that is, to a great extent, within the control of  |

| Ref.<br>No. | Respondent                        | Policy/<br>Para       | Comments   |
|-------------|-----------------------------------|-----------------------|--|
|             |                                   |                       | CBC. This could form part of a densification study, and is necessary to ensure that no stone is left unturned. Such a study may identify further broad areas for development to yield additional housing in the later years of the Plan period. We welcome paragraph 12.72 and the fact it has now been moved to before the policy (as suggested in our response to your Regulation 18 consultation).  |
|             |                                   |                       | Suggested Modifications: Change sought: It is considered necessary to prepare a densification study. This should include analysis of whether and estate regeneration could play a part in providing additional housing within Crawley's administrative boundaries.   |
| REP/<br>033 | Horsham<br>District<br>Council    | Policy H3g<br>part ix | Policy H3g part ix is not effective. Including reference to potential nomination rights for affordable housing to potentially be provided outside of Crawley borough is premature and therefore ineffective, given no such agreement in principle has been reached. This bears in mind that Horsham District itself has a high assessed need for affordable housing (503 homes per year) meaning that there may be limited opportunity to meet a significant proportion of Crawley's affordable housing need on top.   |
|             |                                   |                       | Suggested Modifications: Change sought: Request removal and similarly as a consequential change to the reasoned justification (see further comment on paragraph 12.76).  |
| REP/<br>033 | Horsham<br>District<br>Council    | Para. 12.76           | Paragraph 12.76 is not effective as drafted – it currently states: "Whilst located within Mid Sussex or Horsham Districts, any urban extension on the edge of Crawley should be meeting the unmet housing needs arising from Crawley, and should therefore meet Crawley's specific needs for affordable housing, housing mix, type, and tenure."  It is premature to make this statement ahead of any agreement being reached as part of future joint work. HDC wishes to make clear that new development in Horsham district will address the needs of Horsham district in the first instance, as required by NPPF paragraph 35(a) in respect of the minimum requirement for a local plan to pass the 'positively prepared' test.   |
|             |                                   |                       | Suggested Modifications: Change sought: Request removal of this sentence.  |
| REP/<br>033 | Horsham<br>District<br>Council    | ST4                   | We support this policy subject to the following comment:  The corridor for any future relief road will need to be agreed jointly with HDC as most of the route would be within the administrative area of Horsham. Any area of safeguarding should not prejudice this. It is noted that this is recognised in the supporting text.  I do hope these comments are helpful. I would like to emphasise that they are made in anticipation of further constructive dialogue between our authorities, and with an expectation that areas of disagreement can be readily addressed, and quite possibly eliminated.  Officers will be in touch further to arrange further discussions around this point and in respect of the Statement of Common Ground currently being worked upon. |
| Mid S       | Sussex Distric                    | t Council             |  |
| REP/<br>066 | Mid Sussex<br>District<br>Council | SD3                   | Crawley Local Plan Review 2020 – 2035 – Submission version  Mid Sussex welcomes the opportunity to comment on the submission Crawley Local Plan Review (the Plan) and our detailed comments on the Strategic Polices of the Plan build on our earlier response to the Regulation 18 draft of the Local Plan.   |

| Ref.<br>No. | Respondent                        | Policy/<br>Para | Comments   |
|-------------|-----------------------------------|-----------------|--|
|             |                                   |                 | Mid Sussex welcomes the further work undertaken by Crawley since the publication of the draft Local Plan and the identification of additional sources of housing supply, resulting in another 550 units. In particular, Mid Sussex supports the revisions to policies which will ensure that there is a more effective use of land in meeting housing and other land use needs in line with the National Planning Policy Framework (NPPF).  Mid Sussex has reviewed the Plan and accompanying evidence that has been prepared to support the Plan however it is noted that some of the evidence base, including Transport Assessment, Viability and Habitats Regulation Assessment have not yet been completed and therefore these comments are provided in this context. Mid Sussex may wish to make further comments as and when the evidence base is complete.  |
|             |                                   |                 | Strategic Policy SD3: North Crawley Area Action Plan Mid Sussex supports this policy in principle as it seeks to make more efficient use of land. However, the Council consider that the Policy could be more effective. Policy SD3 makes provision for the preparation of an Area Action Plan (AAP) for the area of land to the south of Gatwick Airport that has historically been safeguarded to accommodate the possible construction of an additional runway and associated facilities. Mid Sussex welcomes the approach to review the opportunities for development within this location, alongside the future growth needs of the airport through an AAP. The Council welcomes the clear commitment to commence work on the AAP within three months of the adoption of the Local Plan as this will provide certainty over its development. However, the Crawley Plan should recognise the significant opportunities presented by this land to take a strategic approach towards consolidating employment land in this location thereby facilitating release of underused employment land elsewhere in the |
| REP/<br>066 | Mid Sussex<br>District<br>Council | CL4             | Borough which could be used for much needed housing.  Strategic Policy CL4: Effective Use of Land: Sustainability, Movement and layout Mid Sussex supports this policy in principle however considers that it could be more effective.  The NPPF is clear that where there is a shortage of land for meeting identified housing needs policies should ensure the use of land is optimised. Whilst this policy seeks the effective use of land it needs to be clear about how this will be achieved.  Suggested Modifications: Change required: Policy needs clarity over how policy objectives will be achieved.   |
| REP/<br>066 | Mid Sussex<br>District<br>Council | CL5             | Strategic Policy CL5: Form of New Development – Layout, Scale and Appearance Mid Sussex supports this policy in principle as it seeks to make more efficient use of land. However, the Council consider that the Policy could be more effective.  The Council supports the concept of 'compact development' and the inclusion of density standards on some locations within the Town. However, the Council consider that the Policy could be more effective by being clearer.  Whilst the Policy sets out minimum density standards across the Borough it states that residential density standards will be informed by Area Character Assessment. It is unclear from the supporting evidence if these Assessments have already been undertaken, and if not who will be responsible for preparing these.  Suggested Modifications: Change required: Make the application of the policy clearer.  |

| Ref.<br>No. | Respondent                        | Policy/<br>Para           | Comments  |
|-------------|-----------------------------------|---------------------------|---|
| REP/<br>066 | Mid Sussex<br>District<br>Council | CL8                       | Strategic Policy CL8: Development Outside the Built–up Area Mid Sussex supports this policy in principle however considers that it could be more effective. Mid Sussex made comments on the previous draft in relation to policy CL8: Development Outside the Built-up Area. Whilst we welcome the changes which have been made to the policy, the objective of the policy remains the same. Therefore, we wish to reiterate that opportunities for development within these areas should be positively assessed, particularly as Crawley has an unmet housing need.  There can be opportunities for development within designated areas, including the AONB. As a rural district, the majority of Mid Sussex housing supply is within the countryside (i.e. outside built-up areas) and Mid Sussex District Council's spatial strategy allocates land for development in the AONB to meet its adopted housing requirement, which includes some of Crawley's unmet need.  Suggested Modifications: Change required: This policy needs to be amended to be a positively framed policy which promotes and supports some development outside of the Built-Up Area. |
| REP/<br>066 | Mid Sussex<br>District<br>Council | OS1                       | Mid Sussex supports this policy in principle but considers that it could be more effective.  Policy OS1 protects against development which would affect the use of open spaces, sport and recreational spaces unless it meets certain criteria. Given the limited supply of suitable housing land in Crawley, this policy should recognise the significant opportunities presented by the Gatwick Expansion Safeguarding to rationalise open space in order to release land for much needed housing.  Suggested Modifications:  Change required: The Policy needs to be amended to cross reference to Policy SD3 as the opportunities presented by the Gatwick Expansion Safeguarding land  |
| REP/<br>066 | Mid Sussex<br>District<br>Council | EC1                       | Suggested Modifications:  Mid Sussex supports this policy in principle however considers that it could be more effective in achieving the area's needs. Policy EC1 (iii) currently encourages the redevelopment and intensification of under-utilised sites in Main Employment areas. However, the opportunities presented by the Gatwick Expansion Safeguarding for rationalising Main Employment areas, have not been taken. This is missing an opportunity to release land for much needed housing.  Change required: The Policy needs to be amended to make a cross reference to Policy SD3 as the opportunities presented by the Gatwick Expansion Safeguarding land should form part of a comprehensive spatial strategy for meeting development needs.   |
| REP/<br>066 | Mid Sussex<br>District<br>Council | H3d                       | Mid Sussex <b>supports</b> this policy which supports upwards extensions in line with the NPPF and provides clear guidelines on assessment of proposals.  |
| REP/<br>066 | Mid Sussex<br>District<br>Council | H3g<br>paragraph<br>12.76 | Mid Sussex <b>objects</b> to this policy. It is neither <b>justified nor effective</b> The submission version of the Plan continues to include a policy that seeks to provide policy criteria for the assessment of Urban Extensions outside of the Crawley administrative boundary, in policy H3g: Urban Extensions. Policy H3g provides the framework by which Crawley would assess applications outside the borough boundaries but are adjacent to Crawley. Whilst some amendments have been made to the policy Mid Sussex continues to have concerns and therefore comments on this policy are set out below:   |

| Ref.<br>No. | Respondent                        | Policy/<br>Para  | Comments   |
|-------------|-----------------------------------|--|--|
|             |                                   |  | The Sustainability Appraisal of the MSDC District Plan (August 2016) sets out the conclusions of the 'Sustainability Assessment of Cross-Boundary Options', which assessed the unmet need of all neighbouring authorities. The evidence shows that there are strong migration and commuting links between the two authorities. These links are not constrained to the areas immediately adjacent to the administrative boundaries of the authorities. Broad locations for growth were assessed based on distance and linkages between areas based on historic commuting patterns. These broad locations cover most of Mid Sussex, which indicate any unmet need from Crawley could be located anywhere in this District. Locations 'At Crawley' has identified locations which may not be the most sustainable location for growth in Mid Sussex, but until work on the District Plan Review is undertaken and all broad locations and sites are assessed, this is not known.  It is unclear how this policy can be effective as it relates to land outside the Crawley boundary. An application within Mid Sussex, for example, would not be assessed against the policies within the Crawley Local Plan. As such the criteria within the policy can only be considered to inform Crawley's response during the consultation process on an application within an adjoining authority; and this should be made clear.  It is not sufficiently clear what is meant by the term 'Urban Extension', both in terms of scale and location. This is important because some criteria would not apply to all developments. For example, smaller scale sites would not support a neighbourhood centre, or require a masterplan. The preparation of a Joint Area Action Plan may not be necessary in all circumstances. This is acknowledged in the supporting text but not within the policy. Through Duty to Co-Operate discussions, Mid Sussex will continue to liaise with Crawley on any sites within Mid Sussex that would have cross-boundary impacts particularly any that are promoted to the Council as part of the District P |
| REP/<br>066 | Mid Sussex<br>District<br>Council | Habitat<br>Regulation<br>Assessment<br>Screening<br>Report | Mid Sussex is concerned about the conclusions reached in the HRA Screening Report and considers that further work is required to ensure that the Plan is <b>sound</b> .  • Paragraph 4.8-4.9 (air pollution) –New homes and employment are being planned by Crawley Borough Council. The distance of 10km from the borough's boundaries is not a relevant consideration. Mid Sussex Council have undertaken transport modelling, air quality modelling and then ecological interpretation to assess the potential air quality impacts on the Ashdown Forest SAC to support the preparation of the District Plan and Site Allocations DPD.  • The 1000 AADT is not the only factor that needs to be taken into account and in any case this needs to be an in-combination assessment (taking account of recent case law as acknowledged).  • At paragraphs 5.7 to 5.10 reference is made to the transport modelling undertaken for the Mid Sussex District Plan. This information has been superseded by the Mid Sussex Transport Model (2019) which is a new transport model that has been prepared to support the preparation of the Site Allocations DPD. This new evidence should be taken into account.  |

| Ref.<br>No. | Respondent                        | Policy/<br>Para                    | Comments   |
|-------------|-----------------------------------|------------------------------------|--|
| REP/<br>066 | Mid Sussex<br>District<br>Council | Duty to<br>Cooperate               | Suggested Modifications: Change required: In order to ensure the Plan is sound the Council should prepare the necessary evidence to conclude no adverse impact on the Ashdown Forest SAC habitat. It would be helpful to see some more recent and relevant correspondence from Natural England setting out their view on the likely significant effect on the Ashdown Forest SAC.  Conclusion Mid Sussex is committed to continuous and close co-operation and joint working and welcomes the opportunities to work on an ongoing basis to address unmet development needs and we will use the well-established joint working arrangements in place, to  |
|             |                                   |                                    | address these outstanding issues.  |
| REP/        | Valley Distri                     | Duty to                            | Thank you for your 'Duty to Cooperate' letter dated 21 January 2020 setting out Crawley Borough Council's position in relation to  |
| 065         | District<br>Council               | Cooperate:<br>Housing<br>H1<br>SD3 | meeting the borough's objectively assessed development needs.  Housing CBC calculates their local housing need to be 752 dwellings per annum using the 'Standard Method' set out in planning practice guidance. This equates to a total housing need of 11,280 dwellings over the lifetime of the 15-year plan (2020-2035). Crawley's Local Plan Review identifies the borough's housing land supply to be 5,355 dwellings over the plan period. This leaves a total unmet need figure of 5,925 net dwellings.  MVDC recognise the difficulties in delivering sustainable growth and the challenge of effectively balancing competing environmental, social and economic pressures. Nonetheless MVDC are concerned that CBC will have an unmet need of approximately 5,925 net dwellings over the plan period (2020-2035). Based on the reasoning set out below, it is considered MVDC is not in a position to be able to assist CBC in meeting the boroughs unmet housing need.  Housing Market Area CBC say there is already a long-established, effective joint working within the Northern West Sussex (NWS) Housing Market Area (HMA). The NWS HMA comprises Crawley, Horsham, Mid Sussex and a small part of Reigate & Banstead local planning authorities and does not include Mole Valley District.  Crawley's unmet housing need established from CBC's adopted Local Plan is being addressed by the combined adopted Local Plans within the NWS HMA. Currently the adopted Local Plans for Horsham and Mid Sussex are anticipated to provide an additional 3,150 dwellings above their objectively assessed housing needs, mostly to meet the unmet housing need arising from Crawley. CBC says that local plan reviews have acknowledged the 3,150 dwellings figure is likely to change in particular because the 'standard method' for calculating local housing need increases the housing needs in Horsham and Mid Sussex above those established in their respective adopted Plans.  MVDC considers that as Mole Valley does not form part of the NWS HMA, the responsibility for meeting Crawley's unmet housi |

| Ref.<br>No. | Respondent | Policy/<br>Para | Comments   |
|-------------|------------|-----------------|--|
|             |            |                 | Mole Valley is also heavily constrained. 75% of the district is also constrained by landscape and environmental designations, including the Surrey Hills Area of Outstanding Natural Beauty (AONB) and the Mole Gap to Reigate Escarpment Special Area of Conservation (SAC). As with Crawley, Mole Valley is also constrained by areas prone to flooding and aircraft noise contours associated with Gatwick. In addition, transport links and public transport connections between Mole Valley and Crawley are weak. Mole Valley has published its Draft Local Plan (Future Mole Valley) for consultation between 3 February and 23 March 2020. It is clear from this draft plan MVDC cannot meet its own housing need on brownfield land and/or within the district's existing built-up areas. At this stage, MVDC has not identified any opportunities for part of Mole Valley's housing need to be met by neighbouring local planning authorities. Therefore, having fully explored all other reasonable options for meeting the district's housing need, exceptional circumstances may exist for MVDC to consider some degree of change to Green Belt boundaries. This is one of the principles which is being considered through MVDC's current Regulation 18 consultation.  Paragraph 137c of the NPPF 2019 says that before concluding exceptional circumstances exist to just changes to Green Belt boundaries, MVDC has to demonstrate it has examined fully all other reasonable options for meeting its identified need for development. This will include whether the strategy has been informed by discussions with neighbouring authorities about whether they could accommodate some of Mole Valley's identified need for development. Therefore where neighbouring local planning authorities, particularly those in the NWS HMA as they are not constrained by Green Belt boundaries, are capable of meeting their own housing needs then further discussions may be required about whether they could accommodate some of Mole Valley's housing need, to avoid changes to Green Belt boundaries, which bot |
|             |            |                 | Suggested Modifications: As indicated in MVDC's responses to the Crawley Local Plan consultation and 'duty to cooperate' letter dated 2 March, CBC should consider bringing forward preparation of the AAP for Land North of Crawley to understand the level of development needs that can be accommodated within the AAP boundary.  MVDC would consider the Crawley submission Local Plan to be sound subject to agreeing a Statement of Common Ground that addressed the issues set out in the MVDC's responses to the Crawley submission Local Plan consultation and 'duty to cooperate' letter.  Area Action Plan for Land North of Crawley  CBC proposes removing the 'safeguarding' of some 613ha of land for a potential southern runway at Gatwick Airport and preparing an Area Action Plan (AAP) for the future development of this land. The AAP will assess needs for future growth and operational  |

<sup>&</sup>lt;sup>13</sup> As indicated in Paragraph 133 of the NPPF 2019.

| Ref.<br>No. | Respondent                         | Policy/<br>Para  | Comments   |
|-------------|------------------------------------|--|--|
|             |                                    |  | needs of airport alongside other development needs arising in Crawley including for housing, though CBC state housing development would be limited due to aircraft noise contours. CBC would commence work on the AAP after the adoption of the Submission Draft Crawley Local Plan 2035 which is expected in December 2020 <sup>14</sup> (notwithstanding the Planning Inspector's recommendations following independent examination of the Local Plan).  MVDC supports CBC in seeking to remove the current safeguarding. CBC should consider bringing forward preparation of this AAP to align with the Local Plan Review 2020-2035 in order to determine the amount of housing which can be developed on land within the AAP boundary. It appears that the AAP could potentially contribute towards Crawley's unmet housing need. Without further assessment of land availability in the AAP, it is possible the level of unmet housing need arising from Crawley maybe overstated or non-existent.  |
| REP/<br>065 | Mole Valley<br>District<br>Council | Duty to<br>Cooperate:<br>Gatwick<br>Airport<br>SD3<br>GAT1 | Gatwick Airport  MVDC notes that Policy SD3 signals intent for Crawley Borough Council to produce an Area Action Plan for the land currently safeguarded for a potential second runway at Gatwick Airport. MVDC supports this approach, and will comment on such proposals at the appropriate time. We also note that Policy SD3 safeguards land that corresponds with the Gatwick Airport Masterplan. MVDC has recently published a draft Local Plan for consultation that uses the same updated boundary to safeguard two small parcels of land that fall within Mole Valley District.  MVDC welcomes the addition to Policy GAT1 of a reference to Nationally Significant Infrastructure Projects at Gatwick Airport. We agree that point's i-iv must apply to any development proposals at the airport that fall within the scope of the Planning Act 2008.  |
| REP/<br>065 | Mole Valley<br>District<br>Council | Duty to<br>Cooperate:<br>Economic<br>Growth<br>EC1         | Economic growth  The constrained land supply position in Crawley means there is also an unmet need for employment land of a minimum of 21 hectares over the Plan period according to Crawley's Employment Land Trajectory. The unmet need for employment land has previously been significantly affected by the uncertainty of a possible additional runway at Gatwick Airport and the need to safeguard land for this reason.  However, it is now understood that CBC proposes through Policy SD3 to explore the possibility of removing the 'safeguarding' of 613 hectares of land to the north of Crawley, which has been designated for an Area Action Plan (AAP) to meet the future growth and operational needs of the airport alongside other development needs within Crawley, including housing.  Although MVDC would support CBC in utilising the land for non-airport uses, the following points should also be taken into consideration:  - The NWS EGA update 2020 concluded that NWS authorities (Crawley, Horsham and Mid Sussex) continue to operate as a broad functional economic market area (FEMA). Given that Mole Valley does not form part of the NWS FEMA, MVDC is of the view that the responsibility for meeting Crawley's unmet employment needs, in the first instance, would fall to those local authorities within the NWS FEMA and then subsequently, if necessary, those areas with which influential economic linkages exist, which doesn't include Mole Valley.  - The EGA update 2020 also stated that there is potential for a greater level of business growth based on the 'unconstrained' uncapped local housing need figure of 752 dwellings per annum. This can only be planned for if current constraints on land supply |

<sup>&</sup>lt;sup>14</sup> CBC's Local Development Scheme 2019 to 2022.

| Ref.<br>No. | Respondent                         | Policy/<br>Para | Comments   |
|-------------|------------------------------------|-----------------|--|
|             |                                    |                 | are lifted. Using this approach, the EGA identifies an 'unconstrained' employment land requirement of 113ha for Crawley. CBC consider this amount of employment land is likely to be needed should further major urban extensions to Crawley come forward.  Regarding the AAP proposed for the land north of Crawley, it is noted that work on it would commence within three months of the adoption of the Local Plan. CBC should consider bringing its preparation forward to align with the Local Plan Review 2020-2035 in order to determine the amount of housing which can be developed on land within the AAP boundary. It appears that the AAP may be able to contribute towards meeting Crawley's housing need. Therefore, without further assessment of land availability in the AAP, it is possible that the level of unmet housing need arising from Crawley maybe overstated or non-existent.  Furthermore, as has been previously stated within MVDC'S Regulation 18 consultation response, there are significant physical and policy constraints on development in the south eastern part of Mole Valley, adjacent to Crawley, which limit the potential for growth in this area. Transport links between Mole Valley and Crawley are weak, mainly comprising rural lanes with limited capacity. The only A-road connections are the A217 and A264/A24. The A217 reduces to a single carriageway north of the CBC boundary and serves only one small settlement (Hookwood) in Mole Valley before continuing north to Reigate. The A264/24 is far from a direct route; the A264 lying to the south of Crawley and connecting to the A24 some 5km south of Mole Valley. Gatwick Airport is a major constraint, both in physical terms and in terms of the consequences of air traffic on the southern part of Mole Valley. The south eastern part of Mole Valley is also significantly impacted by flooding (Flood Zones 2 and 3).  For the reasons outlined above, we consider that Mole Valley would be unable to accommodate CBC's unmet employment land needs owing to the identified physical and policy con |
| REP/<br>065 | Mole Valley<br>District<br>Council | H1              | Thank you for consulting Mole Valley District Council (MVDC) on Crawley Borough Council's (CBC) Submission draft Local Plan. The strategic issues we wish to comment on are:  • Meeting housing needs • Economic growth • Gatwick Airport  Meeting housing needs As set out in our earlier response to CBC (dated 30.08.2019) as part of the Regulation 18 consultation, MVDC does recognise the difficulties in delivering sustainable growth and the challenge of balancing competing environmental, social and economic pressures. We also recognise the physically constrained nature of Crawley. Nonetheless, MVDC are concerned that CBC will have an updated unmet need of approximately 5,925 dwellings over the Plan Period (2020-2035), which has reduced from an unmet need of approximately 6, 475 dwellings at the Regulation 18 stage.  Three quarters of Mole Valley is within the Metropolitan Green Belt and is therefore heavily constrained. That includes all of the land adjacent to Crawley. In addition, further constraints include the Area of Outstanding Natural Beauty, a Special Area of Conservation, areas prone to flooding and other environmental constraints. MVDC recently commenced a 7 week public consultation on the draft version of the Future Mole Valley Local Plan (Regulation 18) and based on current assessments it is clear that MVDC cannot meet its own housing need on brownfield land and/or within the districts existing built-up areas. At this stage, MVDC has not identified any opportunities for part of Mole Valley's housing need to be met by neighbouring local planning authorities.  |

| Ref.<br>No. | Respondent                         | Policy/<br>Para | Comments   |
|-------------|------------------------------------|-----------------|--|
|             |                                    |                 | Therefore, having fully explored all other reasonable options for meeting the district's housing need, exceptional circumstances may exist for MVDC to consider some degree of change to Green Belt boundaries. This is one of the principles which is being considered through MVDC's current Regulation 18 consultation.  On a further point, Crawley is a functional component of the Northern West Sussex Housing Market Area (NWS HMA), which includes Horsham, Mid Sussex and a small part of the Reigate and Banstead Council areas. Mole Valley does not form part of the same housing market area.  On this basis, we do not consider that MVDC should be expected to meet any of CBC's unmet housing need. A separate letter setting out MVDC's position under the Duty to Cooperate (also dated 2 March 2020) reiterates this position.   |
| REP/<br>065 | Mole Valley<br>District<br>Council | SD3<br>EC1      | Employment  Joint working across Northern West Sussex (NWS) also resulted in a joint assessment of economic growth. The NWS Economic Growth Assessment (EGA) 2020 update recommends an identified need for a total of 33ha of employment land in Crawley based on the continuation of past development trends which in turn is based on a constrained land supply. However, Crawley's Employment Land Trajectory only identifies a supply of circa 12Ha, resulting in an unmet need of at least 21ha of employment land over the plan period. Furthermore, the EGA update 2020 also said there is potential for a greater level of business growth based on the 'unconstrained' local housing need figure of 752 dwellings per annum. Using this approach, the EGA identifies an 'unconstrained' local housing need figure of 752 dwellings per annum. Using this approach, the EGA identifies an 'unconstrained' employment land requirement of 113ha for Crawley. CBC consider this amount of employment land is likely to be needed should further major urban extensions to Crawley come forward.  It is considered, for the reasons set out below, MVDC is not in a position to be able to assist CBC in meeting its unmet employment needs.  Functional Economic Market Area  The NWS EGA update 2020 concluded that NWS authorities (Crawley, Horsham and Mid Sussex) continue to operate as a broad functional economic market area (FEMA). The assessment also identifies that influential economic linkages also exist with Coastal West Sussex, Reigate & Banstead (e.g. Horley) and East Sussex. Mole Valley is not included within the NWS FEMA nor is the district identified as having influential economic influences with NWS authorities.  MVDC considers that as Mole Valley does not form part of the NWS FEMA, the responsibility for meeting Crawley's unmet employment needs, in the first instance, would fall to those local planning authorities within NWS FEMA and then subsequently, if necessary, those areas with which influential economic linkages exist, which doesn't include Mole Valley. |

| Ref.<br>No. | Respondent                         | Policy/<br>Para           | Comments  |
|-------------|------------------------------------|---------------------------|---|
|             |                                    |                           | Suggested Modifications:  Area Action Plan for Land North of Crawley As mentioned previously, CBC proposes removing the 'safeguarding' of some 613ha of land for a potential southern runway at Gatwick Airport and preparing an Area Action Plan (AAP) for the future development of this land. The AAP will assess needs for future growth and operational needs of airport alongside other development needs arising in Crawley including for economic growth. CBC would commence work on the AAP after the adoption of their new Local Plan and CBC say this work may conclude sites for Strategic Employment Locations can be identified within Crawley should some or all of the land encompassed by the AAP not be required for airport expansion. Given the AAP covers approximately 613ha and the unconstrained employment land need is 113ha, it appears that all of Crawley's employment needs can be met within the Borough with surplus land available within the AAP which can be used to meet other development needs, including housing. MVDC therefore supports CBC in seeking to remove the current safeguarding. CBC should also consider bringing forward preparation of this AAP to align with the Local Plan Review 2020-2035 in order to determine the amount of employment land that can be developed within the AAP boundary.  |
| REP/<br>065 | Mole Valley<br>District<br>Council | Duty to<br>Cooperate      | Summary In summary:  MVDC is not in a position to be able to assist CBC in meeting the boroughs unmet housing needs.  MVDC is not in a position to be able to assist CBC in meeting the boroughs unmet employment needs.  MVDC supports the removal of safeguarding land for a potential southern runway at Gatwick Airport and supports the preparation of an AAP setting out the future development of this land to meet development needs arising in Crawley.  CBC should consider bringing forward preparation of the AAP to understand the level of developments needs that can be accommodated within the AAP boundary.   |
| Natu        | ral England                        |                           |   |
| REP/<br>069 | Natural<br>England                 | GI1<br>GI2<br>GI3<br>SDC3 | Dear Sir/Madam, Planning consultation: Submission draft Crawley Local Plan (Regulation 19) Thank you for your consultation on the above dated 20 January 2020 which was received by Natural England on 20 January 2020 Natural England is a non-departmental public body. Our statutory purpose is to ensure that the natural environment is conserved, enhanced, and managed for the benefit of present and future generations, thereby contributing to sustainable development. Natural England has reviewed the Crawley Local Plan Regulation 19 and accompanying appendices together with the Habitats Regulations Assessment (HRA) and Sustainability Appraisal (SA). Please note that we have not provided comments on all policies but those that are within our remit. Natural England has no comment to make on the policies not covered in this response. We are pleased to see the inclusion of many of our previous comments included within the draft submission. In particular comments relating to Green Infrastructure, Biodiversity and Net Gain. We support the inclusion of the inclusion of a "Proposals involving the creation of dwellings will be required to at least meet the Building Regulations optional requirement for tighter water efficiency, and should, where feasible, achieve a more advanced target of 100 litres/person/day. A tighter target of 80 litres/person/day should be met for significant, strategic scale developments." within Policy SDC3 Tackling Water Stress. We agree with the findings in the Sustainability Appraisal and Habitats Regulation Assessment. |

| Ref.<br>No. | Respondent                         | Policy/<br>Para      | Comments   |
|-------------|------------------------------------|----------------------|--|
|             |                                    |                      | We have no further comments in relation to this submission.  |
| Reiga       | ite & Banstea                      | ad Borough           | Council  |
| REP/<br>058 | Reigate & Banstead Borough Council | Vision<br>para. 2.26 | Crawley 2035 – Local Plan Review – Regulation 19 Publication, draft Sustainability Appraisal/ Strategic Environmental Assessment and Habitats Regulations Assessment Screening Report Thank you for the opportunity to comment on the Regulation 19 Crawley Borough Local Plan 2020-35 (January 2020), draft Sustainability Appraisal / Strategic Environmental Assessment and Habitats Regulations Assessment Screening Report. We have the following comments.  Housing Needs As part of this Regulation 19 Publication RBBC have been asked to formally confirm whether we can meet any of CBC's unmet housing need.  Whilst we appreciate the challenges and constraints faced by CBC, we note that the scale of potential unmet housing need in the Regulation 19 Crawley Local Plan is significant. RBBC also faces considerable constraints, including significant extent of Green Belt, AGLV and flooding, which limits our own ability to accommodate growth. The constrained nature of our borough was acknowledged and accepted through Examination of our adopted Core Strategy (2014, reviewed 2019) which recognised that we were unable to fully meet our objectively assessed housing needs in a sustainable manner, giving rise to a shortfall of our own of 2,100-2,700 over our plan period. As such, whilst we are committed to maximising housing supply (as demonstrated through our recent delivery record and housing delivery test score), and to working together to understand how housing needs can be met as fully as possible, we are not in a position to accommodate any of Crawley's identified unmet housing needs.  Whilst we appreciate that our Core Strategy housing requirement of at least 460 dwellings per annum, we would reiterate that there is no specific quantified allowance for Crawley's unmet needs within our adopted housing requirement.  Suggested Modifications:  Although there is no specific quantified allowance within neoning requirement for between 90-130 dwellings to cater for net in-migration into the borough, there is an allowance within repards whi |

| Ref.<br>No. | Respondent                                  | Policy/<br>Para | Comments  |
|-------------|---|-----------------|---|
|             |   |                 | (and not our borough as a whole). Whilst we accept that there are some very localised linkages between Horley and the North West Sussex authorities, as defined in the 2008 East Surrey SHMA, RBBC forms part of an East Surrey HMA with Elmbridge, Epsom & Ewell, Tandridge and Mole Valley. As drafted, Paragraph 2.26 could be interpreted as suggesting a much greater degree of interaction between our housing market areas than the evidence supports.  Notwithstanding our position, more generally we support the strategy of neighbouring authorities accommodating Crawley's unmet need where they can deliver this near to the administrative boundary of Crawley (subject to sites being identified as suitable, sustainability appraisal etc.). We also support the strategy of affordable housing provision in these areas being delivered to meet Crawley's affordable housing needs as otherwise Crawley's unmet affordable housing need (which the SHMA identifies as a substantial 739 dwellings per annum) may remain unmet as Crawley residents may be unable to qualify for affordable housing in adjoining boroughs. |
| REP/<br>058 | Reigate &<br>Banstead<br>Borough<br>Council | SD3             | Safeguarded Land We note that the draft submission Local Plan no longer proposes safeguarding land to the north of Crawley and south and east of Gatwick Airport for a potential future second runway. We note that instead Strategic Policy SD3 "North Crawley Area Action Plan" proposes designating this area for the preparation of an Area Action Plan which will commence within three months of the adoption of the Plan. The AAP will assess the needs for future growth and operational needs of the airport alongside other development needs arising in Crawley including economic growth, housing, infrastructure, community/ recreational facilities and any other uses identified through the evidence gathering and consultation on the Area Action Plan.  Suggested Modifications:  |
|             |   |                 | Whilst we understand that this is being proposed as CBC does not consider that there is, at this time, robust evidence within the draft Aviation Strategy, Aviation 2050, to continue the safeguarding of the land and that continual safeguarding is restricting the provision of land to meet economic, housing, infrastructure, community/ recreation and other needs, we have historically tentatively supported maintaining the safeguarded land in order to provide future flexibility for airport expansion (please note however that this should not be interpreted as Council support for a new southern runway).  |
| Rep/0<br>58 | Reigate &<br>Banstead<br>Borough<br>Council | EC2             | Economic Needs  We welcome the amendment requested at Regulation 18 stage to proposed Policy EC1 "Sustainable Economic Growth" which removes the hierarchy for delivering new strategic employment land. We remain committed to joint working on strategic employment needs, but this amendment removes potential uncertainty for residents living within RBBC.  We support in broad terms of the commitment in proposed Policies EC1 "Sustainable Economic Growth" and EC2 "Economic Growth in Main Employment Areas" to make best use of and intensify existing employment areas. We note that the intention of these policies is in line with our DMP Policies EMP1 "Principal Employment Areas", EMP2 "Local Employment Areas" and EMP4 "Safeguarding Employment Land and Premises".  Thank you for the opportunity to comment earlier on a previous draft version of the Northern West Sussex Economic Growth Assessment Update as part of duty to co-operate discussions. We note that the study has identified a need for -1.1ha employment  |
|             |   |                 | needs (baseline job growth scenario), 33.0ha past development rates scenario) and 113.0ha (baseline labour supply scenario) and that Lichfields (Paragraph 8.74 North West Sussex Economic Growth Assessment Update) considers that for Crawley "the baseline job growth scenario does not appear to provide a robust scenario for positively planning for future employment space" and "that the   |

| Ref.<br>No. | Respondent                                  | Policy/<br>Para | Comments   |
|-------------|---|-----------------|--|
| NO.         |   | Tara            | Council [should] consider planning to accommodate the past take-up based requirement as a minimum, to enable historically strong levels of employment development to continue in the Borough over the new plan period".  The Regulation 19 Crawley Borough Local Plan therefore seeks as a minimum to provide employment needs in line with the past development rates scenario. When subtracting the available land supply pipeline, it is stated that this gives an outstanding business land need of 21ha. This outstanding business land need however does not take into account any employment needs that are proposed to be met on the Horley Strategic Employment Site, Policy HOR9 of RBBC's Development Management Plan. In addition to helping to meet RBBC's strategic office needs, the Horley Strategic Business Park was also allocated to help meet CBC's unmet strategic office needs. Taking into consideration the 45,513sqm of CBC's unmet strategic office needs proposed to be accommodated on the Horley Strategic Employment Site, we consider that there is no unmet need for office accommodation (surplus of 62,524sqm baseline job growth scenario; surplus of 69,884sqm past development rates scenario; and surplus of 40,279sqm labour supply scenario).  In relation to potential unmet need for industrial, manufacturing and distribution accommodation, given our policy position (i.e. an up-to-date Local Plan) we can confirm that we are not able to assist in meeting this unmet need. We note that one option proposed to meet the identified unmet manufacturing and distribution needs arising in the Crawley is to assess the future growth needs of the airport for the safeguarded land to the north of Crawley and to the south and east of Gatwick Airport, and to determine whether the future growth needs of the airport require any, or all of the land. If not, it is proposed that a sustainable site/s within the area will be designated to accommodate strategic employment needs based on Crawley's unconstrained business land requirements. Should this land be des |
| REP/<br>058 | Reigate &<br>Banstead<br>Borough<br>Council | GAT1            | be focussed to meeting Crawley's unmet strategic manufacturing, industrial and distribution uses.  GAT1 "Development of the Airport with a Single Runway"  We consider that the overarching strategy proposed in Policy GAT1 is sound. It is in line with the strategy in our Core Strategy (Policy CS9 "Gatwick Airport") which the Core Strategy Inspector considered sound.  Suggested Modifications:  We agree that, as set out in proposed Policy GAT1 and Paragraphs 10.12 and 10.13, it is important that any future growth minimises the impacts of operation of the airport on the local environment and surrounding residents and that any future growth is supported by appropriate infrastructure and maximum benefits across surrounding authorities. In line with our own Core Strategy policy, we would therefore welcome reference in Policy GAT1 to the importance of joint working with neighbouring authorities and partners across the Gatwick Diamond through existing mechanisms such as Gatwick Officers Group to ensure that these shared strategic objectives are achieved for all.   |
| REP/<br>058 | Reigate &<br>Banstead<br>Borough<br>Council | GAT2            | GAT2 "Gatwick Airport Related Parking"  We strongly support the approach set out in this policy and consider that the proposed approach is sound. The proposed policy is aligned with our adopted DMP Policy TAP2 "Airport Car Parking" which our DMP Inspector considered sound, and reflects the long-standing, cross-boundary approach to the management of parking associated with the airport.  |
| REP/<br>058 | Reigate &<br>Banstead<br>Borough<br>Council | GAT3            | GAT3 "Employment Uses at Gatwick"  We strongly support the approach outlined in proposed Policy GAT3 and welcome the recognition within this policy and the supporting text of the importance of demonstration that new non-airport related commercial floorspace within the airport boundary will only be permitted where it can be demonstrated that it will not have an unacceptable impact on the role and function of town  |

| Ref. | Respondent                     | Policy/ | Comments   |
|------|--------------------------------|---------|--|
| No.  |                                | Para    |  |
|      |                                |         | centres and employment areas beyond Crawley's boundaries. We consider that this approach is sound and in accordance with the sequential test for main town centre uses, seeking to ensure that the role of town centres and employment areas is not impacted by non-essential airport related office provision at Gatwick Airport.   |
| REP/ | Reigate &                      | TC5     | Retail and Town Centres  |
| 058  | Banstead<br>Borough<br>Council |         | We support and consider that the town centre first approach proposed in Policy TC5 "Town Centre First" is sound. We note that it is consistent with national policy and the approach set out in our DMP (Policy RET5 "Development of Town Centre Uses Outside Town and Local Centres").  We note that for retail and town centre policies to be found sound, Paragraph 85 of the revised NPPF requires planning policies to define a network and hierarchy of town centres. This is defined in Paragraph 11.28 of the Regulation 19 Crawley Borough Local Plan <sup>15</sup> . We would welcome / question whether there is a need for greater clarity with regards to the policy position of neighbourhood centres. Paragraph 11.28 appears to suggest that neighbourhood centres will be treated as out-of-centre sites, however, criterion (b) of Strategic Policy TC5 "Town Centre First" appears to suggest that neighbourhood parades will be given the same policy weight as town centres. We note that the revised NPPF excludes neighbourhood parades from the town centre definition, but question whether in a Crawley context neighbourhood centres are considered as town centres and that the use of the word reflects the historic new town designation.  If neighbourhood centres within Crawley are not given the same policy position as town centres, to be in accordance with the revised NPPF "town centre first" approach, we consider that there is a need to amend Strategic Policy TC5 to ensure that centres within other authorities in the retail catchment of proposals (for example town centres in RBBC) are given the same policy position |
|      |                                |         | as town centres in CBC.  |
|      |                                |         | Suggested Modifications: We also question whether Strategic Policy TC5 criterion (b) should be amended – in accordance with Paragraph 89 of the revised  |
|      |                                |         | NPPF – to take into consideration the impact on local consumer choice and trade as part of the impact on town centre vitality and viability. Whilst we note that Paragraph 11.35 advises that the retail impact assessment should take into consideration forecast trade draw, given the decision in <i>Cherkley Campaign Ltd</i> , <i>R</i> (on the application of) v Mole Valley District Council and Anor [2014] confirmed that the supporting text to a policy does not have the same weight as policy, we suggest that this requirement would be better included within the policy.   |
|      |                                |         | Similarly, we note that a retail impact threshold of 500sqm is proposed in Paragraph 11.34. We welcome and support the introduction of a lower retail impact threshold than the national standard to support / protect town centres and note that our adopted DMP includes a retail impact assessment threshold of 150sqm for comparison retail and 250sqm for convenience retail. Given the above appeal decision we suggest that this requirement would be better included in a policy rather than the supporting text.  |
| REP/ | Reigate &                      | H8      | Gypsies, Travellers and Travelling Showpeople  |
| 058  | Banstead                       |         | RBBC note that CBC is currently in the process of updating its 2014 Gypsy & Traveller Needs Assessment. We note that the current, 2014, Gypsy, Traveller and Travelling Showpeople Assessment identifies a potential need for up to 10 pitches and that this   |

\_

<sup>&</sup>lt;sup>15</sup> "For the purposes of policy interpretation, for retail uses Town Centre sites are defined as those locations falling within the Primary Shopping Area as identified on the Local Plan Map. Sites falling outside of the Primary Shopping Area, though within the Town Centre Boundary, are defined as edge-of-centre sites and these are the next most sequentially preferable sites. All locations beyond the Town Centre Boundary, in retail terms, represent out-of-centre locations".

| Ref.<br>No. | Respondent                                  | Policy/<br>Para       | Comments  |
|-------------|---|-----------------------|---|
|             | Borough<br>Council                          |                       | is the need that is currently being planned for in the Regulation 19 Crawley Borough Local Plan. We suggest that you may wish to consider the soundness of a proposed submission Local Plan policy "reserve" allocation, based on outdated evidence. We note that the 2014 study sought to meet the needs of the Gypsies, Travellers and Travelling Showpeople as defined in the National Planning Policy for Traveller Sites. The current National policy is from August 2015, postdating CBC's current evidence on G&T housing needs. Our DMP makes provision to meet the needs of households who meet the National Planning Policy definition of "Traveller", and also those who meet the wider equalities definition, and those for whom it was unclear. We would therefore urge CBC to also seek to meet the needs of both definitions in order to ensure that the needs of this wider group are properly planned for in accordance with the public sector equalities responsibility.  Should the updated G&T needs assessment study identify a greater need for Gypsy, Traveller and Travelling Showpeople than that currently being planned for, in order for the plan to be "justified" based on an appropriate strategy, and therefore sound, further sites may need to be identified to meet this updated need, a process which would require Main Modifications to be made to the proposed submission plan.  Whilst we note that proposed Policy H8 "Gypsy, Traveller and Travelling Showpeople Sites" allows windfall sites to come forward, subject to a criteria based approach, opportunities in the borough may be few given the land constraints and high land values.  We appreciate the land constraints within CBC, however, we would like to reiterate that whilst our DMP has sought to meet our pitch and plot needs through site-specific allocations and as part of wider housing/ employment/ community development on our Sustainable Urban Extensions, there is no surplus available to accommodate any potential unmet needs from CBC.   |
| REP/<br>058 | Reigate &<br>Banstead<br>Borough<br>Council | Housing<br>Trajectory | Housing Trajectory  We note that the Housing Trajectory includes a windfall allowance of 55 dwellings per annum for each year of the plan period. Whilst we recognise that this is the same provision as that currently included within Crawley's Local Plan (2015-2030), taking into consideration the tests of soundness, we question whether this windfall allowance is justified. Paragraph 70 of the revised NPPF states that "where an allowance is to be made for windfall sites as part of anticipated supply, there should be compelling evidence that they will provide a reliable source of supply" and that "any allowance should be realistic having regard to the strategic housing land availability assessment, historic windfall delivery rates and expected future trends". We note that no evidence has been provided as to whether the current windfall allowance continues to be an appropriate level going forward (no evidence for example has been provided on previous levels of windfall delivery).  Suggested Modifications:  In relation to windfalls we also note that the January 2020 Strategic Housing Land Availability Assessment (SHLAA) identifies three potential sites as coming forward as windfalls: 46-48 Goffs Park Road; 102-112 London Road and 2-4 Tushmore Lane; and 116-136 London Road. We consider that these sites should all be excluded from any windfall allowance: the latter two are identified as not currently available due to multiple landownership and the former is already included within the trajectory as an identified site to come forward within the plan period (we also question whether it should be included in the trajectory as it has uncertain landownership).  We also note that the Housing Trajectory includes a number of deliverable and developable "suitable SHLAA sites". We note that a number of the developable sites (such as Rear Gardens Dingle Close/ Ifield Road and Rear Gardens Snell Hatch/ Ifield Road) are included in the trajectory despite not being promoted for housing development. We question therefore, whether in |

| Ref.<br>No. | Respondent                                  | Policy/<br>Para        | Comments   |
|-------------|---|------------------------|--|
|             |   |                        | we appreciate the importance of identifying suitable sites as part of the SHLAA, we question whether they should be included in the trajectory as deliverable / developable sites and whether instead they should be treated as windfall sites.  |
| REP/<br>058 | Reigate &<br>Banstead<br>Borough<br>Council | Evidence               | Outstanding Evidence We appreciate the need for swift adoption of the Local Plan Review to ensure that Crawley Borough Council (CBC) retains an upto-date Local Plan in accordance with Paragraph 33 of the revised National Planning Policy Framework (NPPF). However, we think that it may be prudent to consider completion of further evidence before finalising and submitting the draft Local Plan for examination.  The Town and Country Planning (Local Planning) (England) Regulations 2012 ("the Regulations"), require at Regulation 19 Publication a copy of each of the "proposed submission documents" (and a statement of the representations procedure) to be made available in accordance with Regulation 35 of the Regulations.  As part of this publication, we have been invited to consider whether the Local Plan complies with legal requirements, the duty to co-operate and is sound. For reasons of legal compliance, we are concerned that there are a number of key pieces of evidence that are key to assessing needs within the borough and identifying an appropriate strategy to meet the identified needs, that we would expect to be included as "proposed submission documents" to inform the Plan review which have not been made available. These include Plan viability; transport modelling; open space, sport and recreation; heritage; Gatwick sub-region Water Cycle Study and Strategic Flood Risk Assessment; and Gypsy and Traveller Needs Assessment. Given that these studies have not been made available, we and other specific and general consultees will not have had an opportunity to consider these evidence documents (save the Gatwick Water Cycle Study which we are jointly commissioning), nor how their findings may justify the strategy in the Plan to be submitted. Part of the test of soundness (NPPF Paragraph 35) is for the Plan's strategy to be based on proportionate evidence.  |
| REP/<br>058 | Reigate &<br>Banstead<br>Borough<br>Council | Duty to Co-<br>operate | Legal Compliance and Duty to Co-Operate Section 33A of the Planning and Compulsory Purchase Act 2004 places a duty upon local authorities and other prescribed bodies to co-operate on strategic matters that cross administrative boundaries. In order to demonstrate compliance with duty to co-operate, Paragraph 27 of the revised NPPF states that "strategic policy-making authorities should prepare and maintain one or more statements of common ground, documenting the cross-boundary matters being addressed and progress in cooperating to address these". It advises that "these should be produced using the approach set out in national planning practice guidance, and be made publicly available throughout the plan-making process to provide transparency". Compliance with national policy, which includes the NPPF, is part of the test of soundness of a Local Plan.  As part of the Regulation 19 publication we note that no statements of common ground have been produced, and this Council has not been approached yet by CBC to produce one. This is contrary to Paragraph 020 Reference ID: 61-020-20190315 of the national planning practice guidance (PPG) which specifically advises that "authorities should have made a statement of common ground available on their website by the time they publish their draft plan, in order to provide communities and other stakeholders with a transparent picture of how they have collaborated". It also leads to questions regarding the soundness of the plan proposed. Paragraph 35 of the revised NPPF which outlines the tests of soundness states that for plans to be "positively prepared", plans should provide a strategy which is informed by agreements with other authorities and that in order for plans to be "effective" they should be based on effective joint working on cross-boundary strategic matters that have been dealt with rather than deferred, as evidenced by the statement of common ground. |

| Ref. Respondent No.                                     | Policy/<br>Para | Comments   |
|---|-----------------|--|
|   |                 | Without statement of common ground(s) it is difficult to understand what the strategy will be to meet unmet needs in the borough, which again raises questions of soundness.   |
| REP/ Reigate &<br>058 Banstead<br>Borough<br>Council    | Plan Period     | Strategic Policies  We note that from the table on page 10 of the Regulation 19 Crawley Borough Local Plan that adoption is anticipated for December 2020. Paragraph 22 of the revised NPPF advises that "strategic policies should look ahead over a minimum 15-year period from adoption (except in relation to town centre development), to anticipate and respond to long-term requirements and opportunities, such as those arising from major improvements in infrastructure". Should the anticipated adoption slightly slip, the strategic policies in the plan will not look ahead over the minimum 15-year period.  |
| REP/<br>058 Reigate &<br>Banstead<br>borough<br>Council | SA/SEA          | Draft Sustainability Appraisal/ Strategic Environmental Assessment  We note that given that the Regulation 19 Crawley Borough Local Plan is largely a review of the current Crawley Local Plan, CBC have sought largely to only review the previous SA / SEA conclusions, update where changes are proposed, and where new options are proposed consider these. We recognise that the only policy that identified a potential negative impact is GAT2 "Gatwick Airport Related Parking". As stated previously in this response, this policy is in line with Policy TAP2 "Airport Car Parking" in our adopted DMP and we support this approach and consider that it is sound as it reflects the historic and cross-boundary policy position to meet airport car parking needs.  More generally we have the following comments:  Measurability of criteria/ objectives: Whilst we appreciate that this is only a review of the current SA/ SEA, from reading the document there appears to be limited specificity with regards to the criteria and objectives used to assess the options.  Evidence: It is recognised that a number of evidence studies are still being finalised, the findings of these studies will need to be taken into consideration in an update to the SA/ SEA.  Paragraph 3.7: Incorrectly states that CBC has a 9.59 year land supply position, the Housing Trajectory produced to accompany the consultation identifies a land supply position of 5.80 years.  Paragraph A32: We question whether this paragraph should be amended to reflect the fact that as local authorities we work together to measure/ monitor/ mitigate air quality issues.  Paragraph C11: We note that the mix identified for affordable housing is different to that identified in Paragraph 13.14 of the Regulation 19 Crawley Borough Local Plan.  Paragraph D5: Recognises that "the allocated Horley Business Park in RBBC will help to meet some of the need for 4-bedroom properties is due to families with three children not being able to be housed in 3b5p houses.  Paragraph D5: Recognises that "the ellocated |

| Ref.<br>No. | Respondent                                  | Policy/<br>Para  | Comments   |
|-------------|---|--|--|
| NO.         |   | raia   | We note that the options include only the provision of either 30% or 40% affordable housing with/out a threshold. No rationale for these options is provided. The 40% threshold is a continuation of the current Local Plan policy. No testing of a higher percentage requirement/ rationale for not including a higher percentage threshold.  **Policy H1: Housing Provision:** It is noted that five options were tested:  **Option 1: Housing requirement of 1,848dpa based on identified affordable housing need of 739dpa (i.e. total housing required to meet need on basis of 40% affordable housing provision)  **Option 2: Housing requirement based on Government's standard method for calculating housing need, excluding the cap (752dpa)  **Option 3: Housing requirement based on Government's standard method for calculating housing need, including the cap (476dpa)  **Option 3: Housing requirement based on Government (minimum of 357dpa 2020-2035 stepped as a 500dpa requirement years 1-5; 450dpa years 6-10; and 121dpa years 11-15)  **Option 5: Supply-led locally determined housing requirement (minimum of 357dpa 2020-2035 stepped as a 500dpa requirement years 1-5; 450dpa years 6-10; and 121dpa years 11-15) with 'unmet need' expressed. and that Option 4 was identified as the "chosen option".  **Following our comments on the affordable housing appraisal, we note that no options were considered to deliver the full amount of affordable housing with a different percentage requirement.  **More generally we note that some of the commentary is quite general/ includes untested statements such as for Option 1 "housing appraisal" includes untested statements such as for Option 1 "housing appraisal" includes untested statements such as for Option 1 "housing appraisal" includes untested statements such as for Option 1 "housing appraisal" includes untested statements such as for Option 1 "housing appraisal" includes untested statements such as for Option 1 "housing appraisal" includes untested statements such as for Option 1 "housing appraisal" incl |
|             |   |  | delivery at this level would be well beyond what has been achieved in recent years, suggesting that market factors and the capacity of the construction industry are likely to prevent delivery at this level, which would involve excess provision of market housing kit is also a level unlikely to be met or sustained by the housing industry (with annual delivery levels traditionally averaging around a quarter to a third of this)".  |
| REP/<br>058 | Reigate &<br>Banstead<br>Borough<br>Council | Habitats<br>Regulations<br>Assessment<br>Screening<br>Report | Habitats Regulations Assessment Screening Report RBBC recognises that for the 2015 Local Plan, evidence was gathered to demonstrate that the possible effects of the local plan would not have a significant impact either on their own or "in-combination" with other plans on the three European Sites within 15km of CBC. We understand that due to the findings of the Lewes and South Downs Joint Core Strategy 2017 Legal Challenge in relation to how "in-combination" effects are considered that CBC will do further work to understand the possible impacts on the European sites arising from the Regulation 19 Crawley Borough Local Plan and "in-combination" with other plans. We hope that you find these comments helpful. Should you have any queries, please do not hesitate to contact us. We are very happy to discuss any of the points raised above in more detail.  |
|             |   |  | Suggested Modifications:  We suggest that when considering the findings of the 2015 Habitats Regulations Assessment Screening Report, consideration is given to the 'People over Wind' judgement <sup>16</sup> which clarified that when making screening decisions for the purposes of deciding whether an Appropriate Assessment is required, competent authorities cannot take into account any mitigation measures.  We note that Paragraph 5.6 states that "the following authorities have considered/ are considering the Habitat Regulation Assessment requirements as part of their plan-making processes in light of the legal judgement in relation to the "in-combination"  |

<sup>&</sup>lt;sup>16</sup> Case C-323/17 People Over Wind and Peter Sweetman v Coillte Teoranta ('People Over Wind')

| Ref.<br>No. | Respondent        | Policy/<br>Para                      | Comments   |
|-------------|-------------------|--------------------------------------|--|
|             |                   |                                      | effects" As part of the preparation/ examination of our DMP, we also took into consideration "in-combination" effects. We then undertook an Appropriate Assessment which included consideration of the potential changes in air quality from the "in-combination" effects on predicted traffic. It then assessed mitigation measures to protect the foraging habitat referred to as a 'functional linkage' of Bechstein's bats surrounding the Mole Gap to Reigate Escarpment SAC. The Appropriate Assessment concluded that the DMP would not result in any adverse effect on the integrity of any European designated site within 15km of the borough boundary either alone or "in-combination" with other local authorities.  |
| Sport       | England           |                                      |  |
| REP/<br>029 | Sport<br>England  | SD2                                  | Sport England supports this policy and references to Active Design and the Essex Design Guide in respect of major development being required to consider the 10 principles of Active Design.  Suggested Modifications:  Sport England suggests that the checklist contained at Appendix A of the Active Design Guidance is referred to in the text at para 3.16 as a means of applicants being able to demonstrate that they have met this requirement.  |
| REP/<br>029 | Sport<br>England  | SD3                                  | There is an Artificial Grass Pitch in the north east corner of the large car park area to the east of the runway. The retention of this and any other land or building in sport or recreation use should be assessed against para 97 of the NPPF and not 'balanced' against other uses.  Suggested Modifications:  |
| REP/<br>029 | Sport<br>England  | Planning<br>Obligations<br>Annex OS2 | The policy should say that assessment of land and buildings in sport and recreation use will be against para 97 of the NPPF.  Should be made clearer that the third paragraph (financial contributions towards enhancement of existing facilities for increased demand) is not appropriate where paragraph 2 applies in respect of playing fields as it is not in accord with para 97 of the NPPF or Sport England's playing field policy  Suggested Modifications:  Clarification of this is required. Existing playing fields and pitches unless demonstrated to be surplus to requirements through the evidence base (PPS) are to be replaced with equivalent or better provision in terms of quantity and quality and in a suitable  |
| Court       | orn Water         |                                      | location.  |
| REP/<br>037 | Southern<br>Water | SDC3                                 | As the statutory water undertaker for a large proportion of Crawley Borough, Southern Water supports the Council's higher water efficiency target of 100 litres/person/day and 80 litres/person/day for significant strategic development. Southern Water also supports the requirement for non-residential buildings to meet the minimum standards for BREEAM 'Excellent' within the Water category, since a comprehensive approach to water efficiency standards in all new development should be adopted in order to achieve meaningful savings.  Whilst knowledge and research around climate change and its predicted impacts is constantly evolving, in tandem with this is an ongoing requirement to increase water supplies to meet the needs of a growing population. Higher standards of water efficiency in new development can support greater long term sustainability – with the potential to delay or reduce the need to increase abstraction or find new sources of water supply, which in turn will help to minimise impacts on the environment. This approach is endorsed through Southern Water's Water Resource Management Plan 2020-2070. |

| Ref.<br>No. | Respondent                       | Policy/<br>Para   | Comments  |
|-------------|----------------------------------|-------------------|---|
|             |                                  |                   | Suggested Modifications: This policy is sound as it meets the requirement of the NPPF paragraph 149 for local plans to seek to mitigate and adapt to climate change and its long term implications for water supply, therefore no modifications are sought.   |
| Surre       | y County Co                      | uncil             |   |
| REP/<br>059 | Surrey<br>County<br>Council      | DD1<br>H3d<br>H3e | Draft Crawley Borough Local Plan 2020 – 2035 January 2020 Submission Publication Consultation: January – March 2020 Thank you for consulting Surrey County Council (SCC) on the Crawley Local Plan Review 2020 – 2035 Submission Consultation. We previously responded, by letter, dated 11 September, to the consultation on the Regulation 18 Local Plan Review. Our earlier comments related to highways, heritage and early years. We have no further issues to raise on these matters. Our officer response to the current consultation relates to our role as the Mineral and Waste Authority for Surrey and our comments are set out below. We consider that the Crawley Local Plan is legally compliant, sound and compliant with the duty to co-operate, but wish to emphasise the importance of maintaining the policy wording set out below.   |
|             |                                  |                   | Suggested Modifications:  As Surrey's landfill capacity is limited, we support the requirement, included within policies DD1, H3d and H3e, for waste and recycling storage to be designed into new housing development schemes. These measures will minimise waste by ensuring that it is managed at the highest practical point on the waste hierarchy. For this reason, we suggest minor modifications to policies DD1, H3d and H3e, to include a requirement for the sustainable management of construction, demolition, and excavation waste. These modifications would be in accordance with West Sussex Waste Local Plan Policy W23: 'Waste Management within New Development'.   |
| REP/<br>059 | Surrey<br>County<br>Council      | H2                | We welcome the requirement, in Policy HS2: Key Housing Sites, for development on the Tinsley Lane site to be designed to minimise potential future conflicts with the function of the adjacent Crawley Goods Yard safeguarded minerals site. The continued operation of this facility will help to ensure that Surrey is supplied with necessary construction aggregates.   |
|             |                                  |                   | Suggested Modifications: We support the requirement, in Policy HS2: Key Housing Sites, for development on the Tinsley Lane site to be designed to minimise potential future conflicts with the function of the adjacent Crawley Goods Yard safeguarded minerals site. The continued operation of this facility will help to ensure that London and the South East is supplied with necessary construction aggregates.   |
| Tand        | ridge District                   | Council           |   |
| REP/<br>052 | Tandridge<br>District<br>Council | SD3               | Thank you for giving us the opportunity to comment on your Draft Crawley Borough Local Plan 2020-2035. We have the following comments to make. It is noted that against the Standard Methodology you have a housing need of 11, 280 (752 dpa) but that the draft Local Plan is proposing provision of 5,355 dwellings, with the majority provided in the first 5 years of the Local Plan through Forge Wood and the Town Centre. However, it is noted that there remains an unmet need of 5,925 over the plan period and that Crawley will be looking to the adjoining authorities to help meet this need, albeit primarily those within the same HMA, which Tandridge does not fall within. Similar to Crawley, Tandridge is also a heavily constrained district and given those constraints it is unable to meet its identified need. Our Spatial Strategy proposes 6,056 dwellings to 2033, leaving us with an unmet need of 3, 344. Our Local Plan 2013-2033, |

| Ref.<br>No. | Respondent                              | Policy/<br>Para | Comments   |
|-------------|---|-----------------|--|
|             |   |                 | which is being assessed against the NPPF 2012, is currently going through the examination process and we are waiting on the Inspector's response following the hearings last year.  Tandridge notes that the draft Local Plan proposes a North Crawley Area Action Plan, which will assess the land between Gatwick Airport and the town to determine the most appropriate use of the land. This will include consideration of the future growth and operational needs of the airport and the development needs of Crawley, including economic and housing development needs. It is understood that this work could conclude that this land still needs to be safeguarded but also that it may conclude that some land is available to meet housing and/or employment need. However, it is understood that the first step will be to understand the expansion needs of the airport, followed by an understanding of noise contours to be applied in the future, and the need to create an access. Some of this land abuts our administrative area and as such there could be implications for our residents and our infrastructure. We already have concerns about the significant growth in the use of Gatwick Airport and its associated surface access arrangements and the consequential impact on our highway infrastructure. We also have concerns that the development of the North Crawley Area Action Plan area could have significant implications for the highway network within our district. In terms of transport modelling we would expect that regard is had to the cumulative impact of proposed development within nearby authority areas, including our proposed Garden Community at South Godstone and our proposed site allocations, particularly around Smallfield. We would also recommend that your Highway Authority works together with Surrey County Council, as our County Highway Authority, in order to ensure the impact is adequately assessed.  We therefore have concerns about the impact upon infrastructure, primarily around transport, but including such things as the treatment of wa |
| Tham        | nes Water Ut                            | ilities Limite  |  |
| REP/<br>005 | Thames<br>Water<br>Utilities<br>Limited | DD4<br>DD5      | We support the reference to taking account of existing sewerage and water infrastructure when planting trees. Thames Water recognises the environmental benefits of trees and encourages the planting of them. However, the indiscriminate planting of trees and shrubs can cause serious damage to the public sewerage system and water supply infrastructure. In order for the public sewers and water supply network to operate satisfactorily, trees, and shrubs should not be planted over the route of the sewers or water pipes.  |
| REP/<br>005 | Thames<br>Water<br>Utilities<br>Limited | IN1             | As you will be aware, Thames Water are the statutory sewerage undertaker for the Borough.  We support Policy IN1 and paragraph 8.10 in principle, but consider that there should be specific mention in the Policy to wastewater/sewerage infrastructure, similar to the separate policy IN3 on telecommunications.  Thames Water seeks to co-operate and maintain a good working relationship with local planning authorities in its area and to provide the support they need with regards to the provision of water supply and sewerage/wastewater treatment infrastructure. Water and wastewater infrastructure is essential to any development. Failure to ensure that any required upgrades to the infrastructure network are delivered alongside development could result in adverse impacts in the form of internal and external sewer flooding and pollution of land and water courses and/or low water pressure.  A key sustainability objective for the preparation of Local Plans and Neighbourhood Plans should be for new development to be coordinated with the infrastructure it demands and to take into account the capacity of existing infrastructure. Paragraph 20 of the revised National Planning Policy Framework (NPPF), February 2019, states: "Strategic policies should set out an overall strategy  |

| Ref.<br>No. | Respondent                              | Policy/<br>Para | Comments  |
|-------------|---|-----------------|---|
|             |   | Tara            | for the pattern, scale and quality of development, and make sufficient provision for infrastructure for waste management, water supply, wastewater"  Paragraph 28 relates to non-strategic policies and states: "Non-strategic policies should be used by local planning authorities and communities to set out more detailed policies for specific areas, neighbourhoods or types of development. This can include allocating sites, the provision of infrastructure"  Paragraph 26 of the revised NPPF goes on to state: "Effective and on-going joint working between strategic policy-making authorities and relevant bodies is integral to the production of a positively prepared and justified strategy. In particular, joint working should help to determine where additional infrastructure is necessary"  The web based National Planning Practice Guidance (NPPG) includes section on 'water supply, wastewater and water quality' and sets out that Local Plans should be the focus for ensuring that investment plans of water and sewerage/wastewater companies align with development needs. The introduction to this section also sets out that "Adequate water and wastewater infrastructure is needed to support sustainable development" (Paragraph: 001, Reference ID: 34-001-20140306).  Suggested Modifications:  Addition to Policy IN1: "The Local Planning Authority will seek to ensure that there is adequate water and wastewater/sewerage infrastructure to serve all new developments. Developers are encouraged to contact the water/waste water company as early as possible to discuss their development proposals and intended delivery programme to assist with identifying any potential water and wastewater network reinforcement requirements. Where there is a capacity constraint the Local Planning Authority will, where appropriate, apply phasing conditions to any approval to ensure that any necessary infrastructure upgrades are delivered ahead of the occupation of the relevant phase of development."  It would also be helpful to amend the supporting pa |
|             |   |                 | confirms if capacity exists to serve the development or if upgrades are required for potable water, waste water and surface water requirements. Details on Thames Water's free pre planning service are available at:  https://www.thameswater.co.uk/preplanning  |
| REP/<br>005 | Thames<br>Water<br>Utilities<br>Limited | IN2             | Local Plans should consider the requirements of the water companies for land to enable them to meet the demands that will be placed upon them as recognised in paragraph 8.10 This is necessary because it will not be possible to identify all the water and wastewater/sewerage infrastructure required over the plan period due to the way water companies are regulated and plan in 5 year periods (AMPs). Thames Water are currently in the AMP6 period which runs from 1st April 2015 to 31st March 2020 and does not therefore cover the whole Local Plan period. AMP7 will cover the period from 1st April 2020 to 31st March 2025.   |
|             |   |                 | Suggested Modifications:  Addition to Policy IN2: "The development or expansion of waste water facilities will normally be permitted, either where needed to serve existing or proposed development in accordance with the provisions of the Development Plan, or in the interests of long term waste water management, provided that the need for such facilities outweighs any adverse land use or environmental impact that any such adverse impact is minimised."   |
| REP/<br>005 | Thames<br>Water<br>Utilities<br>Limited | GAT1            | We support the deletion the Gatwick Airport Safeguarded Land policy. The previous safeguarded area includes Thames Water's Crawley Sewage Works and therefore provided uncertainty in relation to future upgrades at the sewage works. There are currently no approved plans for an additional runway at Gatwick Airport and this does not form part of the Government's Aviation Strategy and therefore we agree the safeguarding should be removed.   |

| Ref.<br>No. | Respondent                              | Policy/<br>Para | Comments   |
|-------------|---|-----------------|--|
|             |   | T did           | Where any proposed development is within 800m of Crawley Sewage Works, the developer or local authority should liaise with Thames Water to consider whether an odour impact assessment is required as part of the promotion of the site and potential planning application submission. The odour impact assessment would determine whether the proposed development would result in adverse amenity impact for new occupiers, as those new occupiers would be located in closer proximity to a sewage treatment works.  Paragraph 170 of the NPPF, February 2019, sets out that: "Planning policies and decisions should contribute to and enhance the natural and local environment by:e) preventing new and existing development from contributing to, being put at unacceptable risk from, or being adversely affected by, unacceptable levels of soil, air, water or noise pollution or land instability. Development should, wherever possible, help to improve local environmental conditions such as air and water quality, taking into account relevant information such as river basin management plans"  Paragraph 180 goes on to state: "Planning policies and decisions should also ensure that new development is appropriate for its location taking into account the likely effects (including cumulative effects) of pollution on health, living conditions and the natural environment, as well as the potential sensitivity of the site or the wider area to impacts that could arise from the development"  The odour impact study would establish whether new resident's amenity will be adversely affected by the sewage works and it would set the evidence to establish an appropriate amenity buffer. On this basis, text similar to the following should be incorporated into the Neighbourhood Plan: "When considering sensitive development, such as residential uses, close to the Sewage Treatment Works, a technical assessment should be undertaken by the developer or by the Council. The technical assessment should be undertaken in consultation with Thames Water. The techni |
|             |   |                 | Suggested Modifications:  Need to take account of potential odour from Crawley Sewage Works in relation to any odour sensitive development proposals within 800m.  |
| REP/<br>005 | Thames<br>Water<br>Utilities<br>Limited | H2              | The information contained within the new Local Plan will be of significant value to Thames Water as we prepare for the provision of future infrastructure.  The attached table provides Thames Water's site specific comments from desktop assessments on sewerage/waste water network and waste water treatment infrastructure in relation to the proposed sites. We are also engaged in the Gatwick water cycle study. More detailed comments will follow / supersede these in the Gatwick water cycle study.  Early engagement between the developers and Thames Water would be beneficial to understand:  *What drainage requirements are required on and off site  *Clarity on what loading/flow from the development is anticipated As recognised at Paragraph 8.10 of the draft Local Plan, it should be noted that in the event of an upgrade to our sewerage network assets being required, up to three years lead in time is usual to enable for the planning and delivery of the upgrade. As a developer has the automatic right to connect to our sewer network under the Water Industry Act we may also request a drainage planning condition if a network upgrade is required to ensure the infrastructure is in place ahead of occupation of the development. This will avoid adverse environmental impacts such as sewer flooding and / or water pollution. Waste-water/Sewage Treatment Works   |

| Ref.<br>No. | Respondent      | Policy/<br>Para | Comments  |
|-------------|-----------------|-----------------|---|
|             |                 |                 | upgrades take longer to design and build. Implementing new technologies and the construction of a major treatment works   |
|             |                 |                 | extension or new treatment works could take up to ten years to plan, design, obtain approvals and build.  |
|             |                 |                 | (See attached excel spreadsheet).   |
|             |                 |                 | Suggested Modifications:  |
| DED/        | Thomas          | ED4             | Need to make reference to any site specific sewerage/wastewater infrastructure concerns.  |
| REP/<br>005 | Thames<br>Water | EP1             | We support Policy EP1 part iv) in particular as this is in line with our previous representations.  With regard to surface water drainage it is the responsibility of the developer to make proper provision for drainage to ground,                                |
| 005         | Utilities       |                 | watercourses or surface water sewer. It is important to reduce the quantity of surface water entering the sewerage system in order  |
|             | Limited         |                 | to maximise the capacity for foul sewage to reduce the risk of sewer flooding.  |
|             | Limited         |                 | Limiting the opportunity for surface water entering the foul and combined sewer networks is of critical importance to Thames Water.   |
|             |                 |                 | Thames Water have advocated an approach to SuDS that limits as far as possible the volume of and rate at which surface water  |
|             |                 |                 | enters the public sewer system. By doing this, SuDS have the potential to play an important role in helping to ensure the sewerage  |
|             |                 |                 | network has the capacity to cater for population growth and the effects of climate change. SuDS not only help to mitigate flooding,   |
|             |                 |                 | they can also help to: improve water quality; provide opportunities for water efficiency; provide enhanced landscape and visual   |
|             |                 |                 | features; support wildlife; and provide amenity and recreational benefits. We therefore also support Policy EP1 part iii) in particular.  |
|             |                 |                 | In relation to flood risk, the National Planning Practice Guidance (NPPG) states that a sequential approach should be used by local   |
|             |                 |                 | planning authorities in areas known to be at risk from forms of flooding other than from river and sea, which includes "Flooding from   |
|             |                 |                 | Sewers".  |
|             |                 |                 | When reviewing development and flood risk it is important to recognise that water and/or sewerage infrastructure may be required to be developed in flood risk areas. By their very nature water and sewage treatment works are located close or adjacent to rivers |
|             |                 |                 | (to abstract water for treatment and supply or to discharge treated effluent). It is likely that these existing works will need to be   |
|             |                 |                 | upgraded or extended to provide the increase in treatment capacity required to service new development. Flood risk sustainability   |
|             |                 |                 | objectives should therefore accept that water and sewerage infrastructure development may be necessary in flood risk areas.   |
|             |                 |                 | Flood risk policies should also make reference to 'sewer flooding' and an acceptance that flooding can occur away from the flood  |
|             |                 |                 | plain as a result of development where off site sewerage infrastructure and capacity is not in place ahead of development.  |
| Wave        | rley Borough    | n Council       |   |
| REP/        | Waverley        | H1              | Waverley acknowledges the draft Crawley plan seeks to deliver 5,355 homes from 2020 to 2035. This is 5,925 homes short of the   |
| 038         | Borough         |                 | housing need assessed under the government's standard method. Waverley recognises the inclusion in Policy H1 states that this   |
|             | Council         |                 | shortfall will be met by working closely with its neighbouring authorities, particularly those in the Northern West Sussex Housing  |
|             |                 |                 | Market Area, primarily Horsham, Mid Sussex and Reigate & Banstead.  |
|             |                 |                 | Waverley welcomes the policy making an explicit reference to meeting their housing shortfall within the Housing Market Area that it   |
|             |                 |                 | lies within. Waverley is unlikely to be able to take any further housing to meet unmet need when we review our Local Plan. Our  |
|             |                 |                 | adopted Local Plan housing requirement already includes unmet need from Woking. Therefore, Waverley considers that Crawley's  |
|             |                 |                 | unmet need must be met within the Housing Market Area that Crawley lies within.  This is an officer response prepared in liaison with the Council's Head of Planning Policy and Services.   |
|             |                 |                 |   |
|             |                 |                 | Suggested Modifications:  |

| Ref.<br>No. | Respondent                       | Policy/<br>Para | Comments  |
|-------------|----------------------------------|-----------------|---|
|             |                                  |                 | None  |
| West        | Sussex Cour                      | ity Council     |   |
| REP/<br>032 | West Sussex<br>County<br>Council | SD2             | West Sussex County Council have worked with Crawley Council to develop their "Enabling Healthy Lifestyles and Wellbeing" Policy SD2. WSCC's Public Health Team formally support Policy SD2 and any other policies supporting and looking to increase health and wellbeing in the area.  In addition, we formally support the requirement from developers to complete Health Impact Assessments (HIA) as a 'must' have requirement to mitigate negative impacts and unintended consequences as a result of development that may have an impact on increasing health inequalities especially in regards to our most vulnerable population groups. This offer of support is in line with the West Sussex County Council's Public Health's position which is to:  • Recommend that a health impact assessment (HIA) is undertaken for all major plans, policies and development proposals across West Sussex. |
| REP/<br>032 | West Sussex<br>County<br>Council | IN2             | Policy IN2 The Location and Provision of New Infrastructure: It should be noted, demand for education provision in Crawley has increased in recent years. A free school (under Wave12) for secondary education has been authorised. Sites are being investigated, however, there is difficulty in finding a site. The new school is necessary to fulfil current demand and it is expected to provide further capacity in the area.  Suggested Modifications:  If, for whatever reason, the Free School is not delivered, there will be an impact on education provision to serve any additional housing development within the Borough within the plan period and an alternative secondary school site(s) will need to be found to serve both current and future secondary demand.  |
| REP/<br>032 | West Sussex<br>County<br>Council | IN3             | West Sussex County Council have worked with Crawley Borough Council to develop their Policy INF3. WSCC encourage Crawley Borough Council's ambition ensure coverage of gigabit-capable full fibre infrastructure, which is in line with the government's target for all premises to be able to access gigabit speeds by 2025.  WSCC strongly supports that planning authorities hold policies that prioritise how, in making planning deliberations, they ensure developers make provision for gigabit-capable full fibre network and welcomes Policy IN3 in ensuring all development - residential, employment and commercial - is future ready.  We appreciate that reference is particularly made to 'gigabit-capable full fibre infrastructure' in order to provide future-proofed broadband services and to support the delivery of future technologies.   |
| REP/<br>032 | West Sussex<br>County<br>Council | ST1             | This note sets out officer comments upon the proposed submission documents, highlighting key issues and suggesting changes which the County Council is requesting be made to the Local Plan prior to adoption by Crawley Borough Council.  Transport objection to the Submission Draft Local Plan on the grounds that is has not been 'Positively Prepared' and 'Consistent with national policy'. WSCC would wish to participate in the examination hearings.  In the County Council's response to the consultation on the draft Crawley Local Plan Review (Reg. 18) the Borough Council was advised to develop a transport evidence base to assess the impacts of development on the transport network and identify mitigation measures.  Significant new development is planned through the employment and housing policies:  • EC1: Sustainable Economic Growth;                                      |

| Ref.<br>No. | Respondent | Policy/<br>Para | Comments  |
|-------------|------------|-----------------|---|
| NO.         |            | Faia            | EC3: Office Provision;  |
|             |            |                 | H1 Housing Provision; and   |
|             |            |                 | H2: Key Housing Sites   |
|             |            |                 | At present, there is no transport evidence base to support these proposals. Transport study work is about to be commissioned  |
|             |            |                 | (February 2020) with technical support from the County Council. This work is required to demonstrate the impact of the proposed development on the transport network and the transport measures required to demonstrate compliance with paragraphs 102 to 111 of the National Planning Policy Framework, with particular reference to paragraphs 108 and 109 shown below:   |
|             |            |                 | "Considering development proposals  |
|             |            |                 | 108. In assessing sites that may be allocated for development in plans, or specific applications for development, it should be ensured that:  |
|             |            |                 | a) appropriate opportunities to promote sustainable transport modes can be – or have been – taken up, given the type of development and its location;   |
|             |            |                 | b) safe and suitable access to the site can be achieved for all users; and  |
|             |            |                 | c) any significant impacts from the development on the transport network (in terms of capacity and congestion), or on highway safety, can be cost effectively mitigated to an acceptable degree.  |
|             |            |                 | 109. Development should only be prevented or refused on highways grounds if there would be an unacceptable impact on highway safety, or the residual cumulative impacts on the road network would be severe."   |
|             |            |                 | As such the completion of the transport study work and agreement of a viable and deliverable strategy for mitigation is fundamental to successfully demonstrating the soundness of the Plan.  |
|             |            |                 | As this piece of work has not yet started it is not yet known what the total trip generation of the proposed site allocation will be, or how the resulting travel demand will be distributed across the highway and public transport networks. It is common practice for this evidence to have been completed prior to the Regulation 19 Consultation. As it has not been completed it is important to stress that it is crucial that the study is completed prior to Plan Submission, as the County Council cannot consider the plan to be sound until:  • the impact of the housing and employment allocations is identified in scale and location; and |
|             |            |                 | <ul> <li>a transport strategy for sustainable transport (led) and highway solutions to mitigate impacts to capacity, safety and<br/>environment has been designed and is demonstrated to be:</li> </ul>   |
|             |            |                 | <ul> <li>effective;</li> <li>fully and reliably costed;</li> </ul>  |
|             |            |                 | o affordable; and   |
|             |            |                 | Without barriers to delivery which may not be overcome.   |
|             |            |                 | The brief for the Transport Study, which has been agreed between the Borough Council, County Council and Highways England is  |
|             |            |                 | considered to be a sound basis to allow the study to achieve this position. The County Council will continue to provide technical   |
|             |            |                 | advice to support this work and offer assistance as necessary to address the soundness of the Plan. However, given that this work   |
|             |            |                 | is expected to take several months during which outcomes will remain uncertain, the County Council objects to the housing and   |
|             |            |                 | employment allocations in the Plan until such time as the transport evidence base and resulting transport strategy is completed and   |
|             |            |                 | agreed to the Council's satisfaction.   |
|             |            |                 | These comments relate to the Infrastructure Plan – for information  |

| Ref. | Respondent  | Policy/        | Comments   |
|------|-------------|----------------|--|
| No.  |             | Para           |  |
| REP/ | West Sussex | Infrastructure | Page 14 'Current Findings' seventh bullet: should be amended to reflect the expansion of Ifield Community by 1FE from 2020 and |
| 032  | County      | Plan           | so lowering the overall demand   |
|      | Council     |                | A site for a 8-10 6-8 FE secondary is therefore required going forward. Due to the lack of an identified site in Crawley       |
|      |             |                | Transport - Road (page 32) Evidence base: reference to the signalisation of Bewbush Manor Roundabout is not mentioned in       |
|      |             |                | this section   |

## iii. Additional Publication Consultation (20 January – 2 March 2020)

| Ref.        | Respondent             | Policy      | Comments  |
|-------------|------------------------|-------------|---|
| No.         |                        | 1           |   |
|             |                        | Para        |   |
| Highv       | vays England           |             |   |
| REP/<br>011 | Highways<br>England    | ST1         | Thank you for your consultation on the Draft Crawley Local Plan Regulation 19 Consultation seeking Highways England's comments by 30th June.  Highways England has been appointed by the Secretary of State for Transport as strategic highway company under the provisions of the Infrastructure Act 2015 and is the highway authority, traffic authority and street authority for the strategic road network (SRN). The SRN is a critical national asset and as such Highways England works to ensure that it operates and is managed in the public interest, both in respect of current activities and needs as well as in providing effective stewardship of its long-term operation and integrity. Highways England will be concerned with plans and/or proposals that have the potential to impact on the safe and efficient operation of the SRN. In the case of the Crawley Local Plan our focus will be on any potential impact to the M23 and A23 Trunk Roads.  Highways England is continuing to work with officers from Crawley Borough Council, their consultants Stantec and West Sussex County Council to agree the Transport Study supporting the Local Plan. Whilst good progress has been made there is still further work to be undertake before Highways England can agree that the plan is sound in relation to its potential impacts on the safe and efficient operation of the M23 and A23 Trunk Roads. This was set out in our attached email of 17th June 2021.  We will also continue to work with Crawley Borough Council to develop a Statement of Common Ground on highways matters between ourselves, the council and West Sussex County Council prior to submission of the Local Plan Examination. The Statement can be amended as more matters are agreed between us.  I trust that the above comments are of assistance. |
|             | y Town Counc           |             |   |
| Rep/<br>101 | Horley Town<br>Council | EC4<br>4.58 | Horley Town Council response to the changes which have been made to the Crawley Borough Council Local Plan  Thank you for giving us the opportunity to comment on the changes which have been made to the Crawley Borough Council Local Plan. Horley Town Council notes that in order to meet Crawley's employment land needs for the Plan period, the Local Plan proposes that land in the north east of Crawley, at Gatwick Green, will be allocated for delivery of a strategic employment location that will provide as a minimum 24.1 hectares of new industrial land, predominantly for B8 storage and distribution uses.   |

| Ref.<br>No. | Respondent                     | Policy<br>/<br>Para | Comments  |
|-------------|--------------------------------|---------------------|---|
|             |                                |                     | At the meeting of the Town Council's Planning & Development Committee meeting held on Tuesday 16th February, Members discussed this proposal.  It was noted that this area will be directly opposite the proposed Horley Business Park and separated by the Gatwick M23 spur road.  Where the Horley Park is planned to have direct access to the M23 spur it is understood that the transport access for Crawley's Gatwick Green proposal would be via the Balcombe Road. We further understand that the site will comprise mainly warehousing which tends to produce more vehicle movements than offices or industrial use for example.  It is for these reasons that Horley Town Council wishes to put on record its very real concerns on the potential impacts to the road network in Horley.  Traffic from Gatwick Green could use the Balcombe Road which joins the A23 at the Chequers roundabout before heading north towards Redhill. This section of the A23 is already under great pressure with the increase in traffic from two major residential developments and the new North Gatwick Gateway warehouse site. In addition, there is the possibility that some site traffic will be allowed access to/from the Horley Business Park via the Balcombe Road.  Of equal concern is the route that vehicles travelling to/from Gatwick Green will use to access the motorway network.  One option could be via Horley Town Centre, the A23 and M23 at Gatwick or the reverse. We do not welcome the thought of a stream of commercial vehicles using Gatwick Green mixing with the regular town centre traffic of cars, buses, and delivery vehicles where queuing at peak times has been a feature for some while on current levels of traffic.  We trust our concerns will be taken into consideration. |
|             |                                |                     | Suggested Modifications: N/A  |
| Horsh       | nam District Co                | ouncil              |   |
| REP/<br>033 | Horsham<br>District<br>Council | CL5                 | Re: Draft Crawley Borough Local Plan 2021-2037 (January 2021) – Submission Publication Consultation Thank you for consulting Horsham District Council on the Draft Crawley Borough Local Plan 2021-2037. We are grateful for the opportunity to be able to further comment on your emerging plan, having made a number of comments at the previous Regulation 19 stage in early 2020. Overall, we consider that the plan has positively sought to balance the provision of those future needs with other wider objectives in a manner that contributes to achieving sustainable development. I would also take the opportunity to reaffirm Horsham District Council's commitment to continued close co-operation and joint working between our councils, reflecting our joint housing market area and common functional economic market area.  We have a number of further comments on the draft Crawley Borough Local Plan, which follow and build on comments made in our letter dated 02 March 2020 responding to the earlier Regulation 19 consultation.  |

| Ref.<br>No. | Respondent                     | Policy<br>/ | Comments  |
|-------------|--------------------------------|-------------|---|
|             |                                | Para        | Strategic Policy CL5: Form of New Development – Layout, Scale and Appearance  We support this policy in principle, but consider it is not justified as stands.  We welcome that the policy sets out minimum densities that are higher than previously used. This is an important means of ensuring no stone is unturned in seeking to maximise meeting identified housing needs in Crawley. We note that a Densification Study is being prepared, to explain why particular densities will be appropriate and where, albeit the work is incomplete. The availability of a complete Densification Study is likely to be critical in addressing the concerns of HDC as set out in our further responses below.  Suggested Modifications:  Change sought: It is considered necessary to complete the Densification Study to justify the policy. This should includes spatial illustrations analysis of what is appropriate for, or transparently present the evidence already gathered to evidence |
| REP/<br>033 | Horsham<br>District<br>Council | DD1         | this.  We support this policy which is clear in its encouragement of efficient use of land as part of good design.  Suggested Modifications:  |
| REP/<br>033 | Horsham<br>District<br>Council | EC1         | We support this policy and note that the focus of new land allocations is to provide industrial units at Gatwick Green, whereas mixed business growth will be supported at Manor Royal and at existing employment sites. This is likely to complement Horsham's employment strategy which supports smaller business spaces and start-ups. We envisage that the two authorities will continue to work closely to ensure appropriate economic growth strategies in our respective areas.  Suggested Modifications:  |
| REP/<br>033 | Horsham<br>District<br>council | TC3         | We support this policy in principle, but consider it is not justified as stands and that its effectiveness could be improved. It is considered that there may be further opportunities for mixed-use proposals which enhance the town centre to include a greater element of residential development, which can contribute to reducing the unmet need. This should be reflected in the policy.  This view has been formed on the premise that there has not been evidence presented alongside the draft Local Plan to quantify opportunities to provide further residential units, of a higher-density nature, to complement and support the vitality of the town centre.   |
|             |                                |             | Suggested Modifications: Change sought: It is considered necessary to complete the Densification Study to justify the policy. This should include detailed analysis of redevelopment and regeneration opportunities in the town centre area, in a way that maximises  |

| Ref.<br>No. | Respondent                     | Policy<br>/<br>Para | Comments   |
|-------------|--------------------------------|---------------------|--|
|             |                                |                     | opportunities to address the unmet housing need, and make a clear link between the evidence set out in the study and the assessed site capacities. This may lead to an increase to the 1,500 net dwellings increase set out in Policy TC3(iv).   |
| REP/<br>033 | Horsham<br>District<br>Council | 12.17               | Urban Extensions: 'At Crawley' Paragraphs 12.17 to 12.23 set out a very detailed narrative on landscape character within the setting of Crawley, and a 'shadow' policy framework for development, for areas outside its administrative area. This would seem to replace former Policy H3g that was included in the previous Regulation 19 Plan (and is now deleted). We consider that this whole suite of paragraphs is not effective.  The new paragraphs go a great deal further than text and policy wording included in the previous version of the Plan. Whilst we appreciate the intention is to set a framework for shaping any 'At Crawley' developments and deliver on the aspirations of CBC, we consider it is inappropriate for inclusion in the Crawley Local Plan. This is because it seeks heavily to shape development outside Crawley's administrative area, and is therefore ineffective. It is for other Local Plans that have legal remit as the adopted development plan to set these parameters in the areas concerned. Otherwise, there may be conflicting policy statements in respective local plans, causing confusion.  HDC notes the strong history of successful joint working arrangements between CBC and HDC on cross-boundary matters. Most recently HDC and CBC have been in regular discussions on our respective plans to help ensure that the needs arising from Horsham and Crawley District can be met. CBC has also been part of ongoing discussions as part of the Planning Performance Agreement with Homes England in relation to the proposals for development to the West of lifeld, which is primarily located in Horsham District's administrative area. The authorities are in the process of agreeing a Statement of Common Ground that it is envisaged will address the potential for allocations that will extend the built form of Crawley but are located in Horsham District. We consider a continuation of this collaborative approach is the most effective place-shaping mechanism.  We have a particular concern regarding reference in paragraph 12.20 which assert |
| REP/<br>033 | Horsham<br>District<br>Council | H1                  | We support aspects of this policy, in particular that all reasonable opportunities will be considered to develop on brownfield sites and surplus green space; capitalise on town centre living, and seek out further opportunities on the edge of Crawley.   |

| Ref.<br>No. | Respondent | Policy<br>/<br>Para | Comments   |
|-------------|------------|---------------------|--|
|             |            |                     | However, we consider that the policy is not completely justified as stands.  We acknowledge that land supply in Crawley is highly constrained, and accept that Crawley Borough Council will be unable to meet their full housing requirement within its administrative boundary during the plan period. It is however considered that clearer evidence is required to fully determine the precise level of unmet need, which will assist Horsham District in considering the extent to which any need could be met as part of the review of the Horsham District Local Plan. For example, Policy CL5 sets minimum densities for development, and Policy Toi dientifies a number of Key Opportunity Sites in the Town Centre. Paragraph 11.22 states that at least 1,500 dwellings are anticipated across all of these sites (consistent with Policy H1). Whilst this is welcome it is considered that the clearer evidence is required to fully demonstrate how this number has been arrived at, including a comprehensive study of opportunity sites within the town centre, and appropriate densities within these.  Secondly, it is also not clear how opportunities for estate regeneration (and associated densification) have been looked at. The draft Local Plan in paragraph 12.68 states that there are no estate regeneration projects planned in Crawley. We would welcome discussion as to why this has not been taken forward as an option for increasing housing delivery within Crawley Borough whilst also delivering significant community benefits  We do however welcome that the windfall assumption has been increased significantly from 55 dpa to 90 dpa which we agree is a more realistic figure. We note that Topic Paper 4: Housing Supply helpfully sets out the reasons for this increase (including permitted development rights allowing conversion of offices in recent years), and detailed analysis included in the Windfall Statement 2021.  To ensure that a robust unmet need figure can be agreed, it is requested that the Densification Study is completed, including to consider fur |

| Ref.<br>No. | Respondent                     | Policy<br>/<br>Para | Comments   |
|-------------|--------------------------------|---------------------|--|
| REP/<br>033 | Horsham<br>District<br>Council | H2                  | We support this policy in principle, <b>but consider it is not completely justified as stands</b> . As set out in our comments to earlier policies (and in particular Policy H1), further evidence is required to support the overall number of dwellings suggested, given that there may be some further capacity identified through a completed Densification Study. <b>Suggested Modifications: Change sought:</b> The Densification Study should be completed and any necessary changes to housing site capacities and allocations made accordingly  |
| REP/<br>033 | Horsham<br>District<br>Council | НЗа                 | We support this policy in principle, but <b>consider it is not justified as stands</b> and that <b>its effectiveness could be improved.</b> Given the pressing need for housing in the area and unmet housing need, it is considered imperative that estate regeneration opportunities are explored as this is a potential source of additional housing supply that is, to a great extent, within the control of CBC. This could form part of the Densification Study.  Suggested Modifications:  Change sought: It is considered necessary to complete the Densification Study. This should include analysis of whether estate regeneration could play a part in providing additional housing within Crawley's administrative boundaries. |
| REP/<br>033 | Horsham<br>District<br>Council | H3b                 | We support this policy which is clear in its encouragement of efficient use of land in a number of ways.  Suggested Modifications:   |
| REP/<br>033 | Horsham<br>District<br>Council | H3c                 | We <b>support</b> this policy. It is considered that there may be further opportunities for the town centre area and mixed use developments to provide more housing to help meet the unmet need in Crawley, as set out in our comments to Policies H1 and H2.  |
| REP/<br>033 | Horsham<br>District<br>Council | H3d                 | Suggested Modifications:  We support this policy which encourages efficient use of land through building upwards.  Suggested Modifications:  |
| REP/<br>033 | Horsham District Council       | H3f                 | We support this policy which strikes an appropriate balance between protecting and enhancing valued open spaced whist taking a pragmatic approach to allowing some housing development in certain circumstances.  Suggested Modifications:   |
| REP/<br>033 | Horsham<br>District<br>Council | ST4                 | We support this policy subject to the following comment:  Suggested Modifications:  The corridor for any future relief road will need to be agreed jointly with HDC as most of the route would be within the administrative area of Horsham. Any area of safeguarding should not prejudice this. It is noted that this is recognised in the supporting text. We are also pleased to be given opportunity to work collaboratively with CBC on further consultancy-led work to better understand options for a safeguarded corridor in light of constraints and potential impacts.   |

| Ref.<br>No. | Respondent                        | Policy<br>/<br>Para                 | Comments  |
|-------------|-----------------------------------|-------------------------------------|---|
|             |                                   |                                     | I do hope these comments are helpful. I would like to emphasise that they are made in anticipation of further constructive dialogue between our authorities, and with an expectation that areas of disagreement can be readily addressed, and quite possibly eliminated.  |
| Mid S       | ussex District                    | Council                             |   |
| REP<br>066  | Mid Sussex<br>District<br>Council | SD3<br>[no<br>longer<br>in<br>plan] | Strategic Policy SD3: North Crawley Area Action Plan (now deleted)  Mid Sussex notes that this policy has been deleted from the Plan and acknowledges the reasons given behind this change. However, it is disappointing that an opportunity to review the future growth and operational needs of the airport alongside other development needs of Crawley, including economic growth and housing, to enable efficient use of land within Crawley is no longer included.  Suggested Modifications:  |
| REP/<br>066 | Mid Sussex<br>District<br>Council | CL3                                 | This policy was part of CL4 in the 2020 version, previous comments are still relevant.  Suggested Modifications:  |
| REP/<br>066 | Mid Sussex<br>District<br>Council | CL4                                 | This policy was part of CL5 in the 2020 version and further comments are provided to reflect changes made to the original policy.  Mid Sussex supports this policy in principle as it seeks to make more efficient use of land. However, the Council consider that the policy could be more effective.  Mid Sussex welcomes the changes made to the policy and it is noted that density will no longer be informed by Area Character Assessments. The requirement of a least 45 dwellings per hectare for all residential developments is supported. However, the policy should be strengthened to ensure that development below 45 dph would only be supported in exceptional circumstances, where justified by appropriate evidence.  Suggested Modifications:  Changes required: Additional wording to the policy to make it explicit that residential development below 45 dph will only be permitted in exceptional circumstances and where justified by appropriate evidence. |
| REP/<br>066 | Mid Sussex<br>District<br>Council | CL8                                 | Response from January 2020 continues to apply.  Suggested Modifications:  |
| REP/<br>066 | Mid Sussex<br>District<br>Council | EC4                                 | Mid Sussex <b>supports this policy in principle</b> as it seeks to allocate additional land for employment uses for which there is an unmet need in the Local Plan area. However, the Council consider that the Policy requires <b>further justification</b> and could be <b>more effective</b> .   |

| Ref.<br>No. | Respondent | Policy / | Comments  |
|-------------|------------|----------|---|
|             |            | Para     | Mid Sussex notes the allocation of an additional site identified for employment uses (Gatwick Green). In the 2020 version of the Plan the site formed part of the larger North Crawley Area Action Plan Area (now removed policy EC1).  The Gatwick Airport Masterplan (published by Gatwick Airport Limited in 2019) shows the site as being with the safeguarded land area, for use as surface car parking. Mid Sussex supports the view that there are other opportunities to provide on-airport car parking in a more efficient manner than currently proposed and that the allocation of this site will contribute to meeting the employment land requirements of the Borough.  However, as noted in the supporting text of the Plan (paragraph 9.59) there is no immediate access to the strategic road network from this site and that the development will impact on the existing highways network. More specifically there is no direct access to the M23, with the nearest junction being Junction 10 (Crawley) or Junction 9 (Gatwick). It is clear that one of the most direct routes from the site to the M23 will be via the local road network in Mid Sussex District via Balcombe Road B2036/Antlands Road/ Shipley Bridge Lane/ Copthorne Bank, or via Antlands Lane (B0237) and B2038 to join onto the A264 and M23 at Junction 10.  The Transport Study paragraph 7.7.1 states "It is assumed that a proportion of employees working at the site would use the sustainable mitigation measure", however this isn't quantified or explained further in the report. The Transport Study goes on to state at paragraph 7.7.1 that "a significant proportion of trips will be freight/ HGV traffic and therefore cannot be shifted to active modes or public transport".  Whilst at paragraph 7.7.2 there is mention of impact on the B2036 Balcombe Road and on the road network in Surrey there is no mention of impacts on the West Sussex/ Mid Sussex road network. The Transport Study looks at the number of trips north and south of the Balcombe Road, there is no information on potential rout |

| Ref.<br>No. | Respondent                        | Policy<br>/     | Comments   |
|-------------|-----------------------------------|-----------------|--|
|             |                                   | Para            | properly mitigated. The policy should be more explicit in relation to the need to work with adjacent local authorities to ensure the impacts of the development are fully understood and mitigated.  |
|             |                                   |                 | As Mid Sussex is therefore concerned about the traffic impact that this site may have on the strategic and local road network in Mid Sussex, we would welcome further discussions with Crawley Borough Council and West Sussex County Council as the highway authority to better understand the implications of this proposed allocation on Mid Sussex.  |
|             |                                   |                 | Suggested Modifications: Changes required: Further evidence is required to demonstrate that the policy is justified by highways evidence. The Council is not satisfied that the cross-boundary impacts of the policy within Mid Sussex have been fully justified by the transport evidence. Following an assessment of the impact of this proposed allocation the policy may need to be amended to make explicit any mitigation measures required to alleviate highways impacts in Mid Sussex District.  |
| REP/<br>066 | Mid Sussex<br>District<br>Council | 2.17 -<br>12.22 | Mid Sussex <b>objects</b> to this section of the Plan. It is neither <b>justified nor effective</b> .  Mid Sussex notes the removal of Strategic Policy H3g from the January 2021 Submission version. The context of the policy can now be found at paragraphs 12.17 to 12.22, along with 'At Crawley' Urban Extensions Key Considerations at paragraph 12.23, which will be used to inform discussions with neighbouring local authorities.  However, the concerns set out in the response of January 2020 are still applicable to this supporting text.  |
|             |                                   |                 | Suggested Modifications: Change required: This section of the Plan needs significantly redrafting to address Mid Sussex District Council's concerns set out in our previous response.  |
| REP/<br>066 | Mid Sussex<br>District<br>Council | H3d             | Response from January 2020 continues to apply.  Suggested Modifications:   |
| REP/<br>066 | Mid Sussex<br>District<br>Council | HRA             | In response to the 2020 Plan the Council advised that for the Plan to be found sound, Crawley Borough Council should prepare the necessary evidence to conclude there are no adverse impacts on the Ashdown Forest SAC Habitat. We also indicated that it would be helpful to see more recent and relevant correspondence from Natural England setting out their view on the likely significant effect on the Ashdown Forest SAC.  Mid Sussex District Council remains concerned about the HRA work undertaken to support the Crawley Local Plan as it appears that no detailed transport modelling, air quality modelling and ecological interpretation to assess any impact on the Ashdown Forest SAC has been undertaken. This additional work is referenced in the HRA (January 2021) in Chapter 7 and Chapter 9. Mid Sussex District Council considers that this modelling work and the next version of the HRA will need to be undertaken prior to submission of the Local Plan for examination.  Conclusion |

| No.                      |      | Comments   |
|--------------------------|------|--|
|                          | Para |  |
|                          |      | Mid Sussex is committed to continuous close co-operation and joint working with Crawley Borough Council. As part of the well-established join working arrangements, it is anticipated that there will be ongoing dialogue between the Councils, to address the outstanding issues identified in this letter, ahead of the submission of the Plan.  |
|                          |      | Suggested Modification: Change required: Completion of the additional work referenced in the HRA (January 2021) and the opportunity for interested parties to respond. Without the completion of this evidence it is not possible to conclude the Plan is justified or effective.  |
| Natural England          |      |  |
| REP/ Natural 113 England | SD1  | Natural England is a non-departmental public body. Our statutory purpose is to ensure that the natural environment is conserved, enhanced, and managed for the benefit of present and future generations, thereby contributing to sustainable development.  Draft Crawley Borough Local Plan 2021 – 2037 January 2021 - For Submission Publication Consultation: January – February 2021  We welcome the further opportunity for involvement in your Local Plan process and our comments are given below.  Overarching comments  Plan- Making for Biodiversity in the Climate Emergency  Given the severity of the decline in biodiversity and the Climate Change emergency, Local Plans have a key role to play in planning for resilience, forecasting, and making space for nature to adapt to a changing climate. Plans should seize the opportunity to help to reverse this decline through ambitious and integrated Plan-making which demonstrably avoids and minimises impacts and seeks all opportunities to help reverse the biodiversity decline. Plans must adopt a strategic approach through multifunctional Green Infrastructure provision and Nature Recovery Networks.  Opportunities for securing strategic resilient and multi-functional solutions to climate change must be secured through the Local Plan. We therefore advise that this section should reflect these requirements which will be essential for resilient Plan making. In this regard, we welcome the aims of your environmental objective, as set out in 3.1 of the above submission draft Local Plan document. However, this objective detail is not fully represented in the strategic objectives set out in the related Strategic Policy SD1: Presumption in Favour of Sustainable Development. Although SD1 objectives 1 and 4 address the aims of carbon neutrality, climate change adaption and green infrastructure (GI) protection, enhancement and expansion; other elements of your sustainable development objective are missing. We therefore recommend that Strategic Policy SD1 be strengthened, so as to comply with the N |

| Ref.<br>No. | Respondent         | Policy<br>/<br>Para | Comments  |
|-------------|--------------------|---------------------|---|
|             |                    |                     | (Our suggested modifications are incorporated in the above advice).   |
| REP/<br>113 | Natural<br>England | CL9                 | Natural England is a non-departmental public body. Our statutory purpose is to ensure that the natural environment is conserved, enhanced, and managed for the benefit of present and future generations, thereby contributing to sustainable development.  Draft Crawley Borough Local Plan 2021 – 2037 January 2021 - For Submission Publication Consultation: January  |
|             |                    |                     | - February 2021   |
|             |                    |                     | We welcome the further opportunity for involvement in your Local Plan process and our comments are given below.  Policy CL9: High Weald Area of Outstanding Natural Beauty (AONB)   |
|             |                    |                     | We welcome the inclusion of this policy but again, are disappointed that this constraint has not been recognised as such in relation to some to the site allocations (see specific site comments below). In addition, we advise that in order to fully comply with the provisions of the NPPF (para 172) and to demonstrably protect the statutory purpose of the AONB, your Local Plan Landscape Policy needs to be strengthened. A robust policy needs to not only protect and enhance the AONB and its setting but also its statutory purpose and Special Qualities.  We further note that your policy refers to potential development within the AONB. To be robust, the policy should include a requirement for alternative options for development to be included before proposing development which deleteriously affects nationally significant landscapes, for example by providing higher densities and/or different locations within your plan area. |
|             |                    |                     | Suggested Modifications:  |
|             |                    |                     | (Our suggested modifications are incorporated in the above advice).   |
| REP/        | Natural            | DD1                 | We welcome the inclusion of this policy and note that our previous comments have been addressed.  |
| 113         | England            |                     | Suggested Modifications:  (Our suggested modifications are incorporated in the above advice).   |
| REP/<br>113 | Natural<br>England | OS3                 | Natural England is a non-departmental public body. Our statutory purpose is to ensure that the natural environment is conserved, enhanced, and managed for the benefit of present and future generations, thereby contributing to sustainable development.  |
|             |                    |                     | Draft Crawley Borough Local Plan 2021 – 2037 January 2021 - For Submission Publication Consultation: January – February 2021  |
|             |                    |                     | We welcome the further opportunity for involvement in your Local Plan process and our comments are given below.   |
|             |                    |                     | Please note that we have only provided comments on policies that are within our remit. However, please don't hesitate to contact us again, if you would like our comments on matters not covered in this response.  Policy OS3: Rights of Way and Access to the Countryside   |

| Ref.<br>No. | Respondent         | Policy<br>/<br>Para | Comments   |
|-------------|--------------------|---------------------|--|
|             |                    |                     | We welcome the inclusion of this policy but are disappointed that this constraint has not been recognised as such in relation to some to the site allocations (see specific site comments below).  |
| REP/<br>113 | Natural<br>England | GAT1                | Suggested Modifications:  GAT1: ii. We advise strengthening this environmental impact section, to include avoidance of impacts. We suggest wording along the lines of; 'climate change, are avoided where possible, minimised'. Without such amendment, for example, the areas of priority habitat (deciduous woodland, some of which is ancient woodland) which are located within the Airport site (as shown on the Crawley Local Plan Map), would not be sufficiently protected, as required by the NPPF (para 174).  Suggested Modifications:  |
|             |                    |                     | (Our suggested modifications are incorporated in the above advice).  |
| REP/<br>113 | Natural<br>England | H2                  | Development Sites  We note that an updated SHELAA will be published as part of the Local Plan submission and will be happy to comment regarding environmental constraints in relation to new allocations within it.  The following comments relate to the areas identified as development sites (identified as deliverable and without existing planning permission) on the 'Crawley Local Plan Map' and within 'Policy H2: Key Housing Sites', where relevant environmental constraints have not been addressed within the constraints outlined in the current SHELAA.  Forge Wood – Proposed Housing  It is noted that the majority of the overall neighbourhood of Forge Wood site is already subject to outline planning permission. Constraints in relation to this area as shown on the above map, include a number of public rights of way and areas of deciduous woodland priority habitat, some of which is also ancient woodland.  Heathy Farm – from the map shown in the latest available SHELAA document, this entire site consists of deciduous woodland priority habitat, about which the National Planning Policy Framework states:  "Habitats and biodiversity" |
|             |                    |                     | 174. To protect and enhance biodiversity and geodiversity, plans should: b) promote the conservation, restoration and enhancement of priority habitats, ecological networks and the protection and recovery of priority species; and identify and pursue opportunities for securing measurable net gains for biodiversity." Priority habitat, is that identified on a list, (required by section 41 of the Natural Environment and Rural Communities Act 2006) of habitat type (and living organisms) that are in the Secretary of State's opinion, of principal importance for the purpose of conserving biodiversity. In addition, these habitat types are identified as being the most threatened and requiring conservation action under the UK Biodiversity Action Plan. We are, therefore, disappointed to see this site being allocated for development.  Town Centre Housing Sites   |

| Ref.<br>No. | Respondent         | Policy | Comments  |
|-------------|--------------------|--------|---|
| NO.         |                    | Para   |   |
|             |                    |        | Crawley Station and Car Parks (deliverable) – Public right of way through site. Cross Keys (developable) – Public right of way along southern boundary.  Housing and Open Space Sites Henty Close, Bewbush 24 dwellings – This site lies outside of the existing built up area and is in close proximity to the High Weald Area of Outstanding Natural Beauty (AONB). The proposed use of the site for the development of 24 dwellings would need to address any potential impact on the nearby AONB and would need to be in accordance with the requirements of the High Weald AONB's Management Plan. In addition, there is a public right of way along the site's western boundary.  Housing, Biodiversity and Heritage Site Land east of Balcombe Road/Street Hill, Pound Hill (deliverable) 15 dwellings - This site also lies outside of the existing built up area and is in close proximity to the High Weald Area of Outstanding Natural Beauty (AONB). The proposed use of the site for the development of 15 dwellings would need to address any potential impact on the nearby AONB and would need to be in accordance with the requirements of the High Weald AONB's Management Plan. The site also contains several areas of deciduous woodland priority habitat, for which as outlined above, the NPPF requires that plans provide their conservation, restoration and enhancement. The constraints section in the SHELAA refers to the site also forming part of a Site of Nature Conservation Importance (SNCI). Although Natural England does not hold records of such sites, we advise that the NPPA requires that such sites should be safeguarded:  "171. Plans should: allocate land with the least environmental or amenity value," and "174. To protect and enhance biodiversity and geodiversity, plans should: a) Identify, map and safeguard components of local wildlife-rich habitats and wider ecological networks, including the hierarchy of international, national and locally designated sites of importance for biodiversity"  Suggested Modifications: |
| REP/<br>113 | Natural<br>England | GI1    | (Our suggested modifications are incorporated in the above advice).  We welcome the inclusion of this policy.  Suggested Modifications:  N/A  |
| REP/<br>113 | Natural<br>England | GI2    | We welcome the inclusion of this policy. However, although it is acknowledged that the plan area does not include any internationally designated sites, there are some in its vicinity. Therefore, potential detrimental impact on these sites needs to be considered in relation to potential development and should, therefore, be referred to in this policy, to comply with the NPPF:  "174. To protect and enhance biodiversity and geodiversity, plans should:  |

| Ref.<br>No. | Respondent         | Policy<br>/<br>Para | Comments  |
|-------------|--------------------|---------------------|---|
|             |                    |                     | a)safeguard components of local wildlife-rich habitats and wider ecological networks, including the hierarchy of international, national and locally designated sites of importance for biodiversity:"  This is of particular relevance as the Plan will need to demonstrate that impacts to Arun Valley Special Protection Area (SPA) Special Area of Conservation (SAC) and Ramsar Site will be avoided/mitigated as explained below.  *See representations on Habitat Regulations Assessment*  Suggested Modifications:  (Our suggested modifications are incorporated in the above advice).   |
| REP/<br>113 | Natural<br>England | GI3                 | We welcome the inclusion of this policy and in particular, the requirement for development proposals to demonstrate the securing of a net gain in biodiversity. However, we recommend the addition of 'measurable' to this wording to strengthen the policy; as per the NPPF:  "174plans shouldb) identify and pursue opportunities for securing measurable net gains for biodiversity."  We advise that the following should be included in the policy:  • We advise that this policy should include reference to the production of an SPD to provide details of how net gain will be effectively delivered and measured in practice with links to GI and Nature Recovery Strategies.  • We advise that Net gain should be incentivised for on-site delivery first demonstrating that the design and location of development has followed the mitigation hierarchy (as referred to in GI3:i) & ii)) but also demonstrating the securing of management for net gain in perpetuity for the lifetime of the development. Any residual impacts should be locally offsite, in line with Local Plan priorities/ Nature Recovery Strategy GI strategy. Funding for offsite delivery must demonstrating net gain with and be secured for at least 30 years via condition/agreement.  Strategic delivery of Net Gain Key opportunities exit where net gain cannot be delivered on site to contribute towards strategic networks. This should be identified and cemented in Local Plans through GI Strategies. We advise partnership working for example with neighbouring LPA, wildlife trusts and Local Nature Partnerships will be key to establish strategic schemes.  Nature Recovery Networks We note and welcome, the recognition of the value of green infrastructure as part of a Nature Recovery Network (section 14.9). Biodiversity net gain can also be a key contributor to Nature Recovery Networks. Nature Recovery Networks (nature alming for a natural environment where the biodiversity, functioning and resilience of ecosystems are re-established in an expanding network of both urban and rural spac |

| Ref.<br>No. | Respondent         | Policy<br>/<br>Para | Comments   |
|-------------|--------------------|---------------------|--|
|             |                    |                     | to contribute to NRN through partnership working. Local Plans provide the tools and framework to establish strategic, landscape scale networks.  |
|             |                    |                     | Suggested Modifications:  (Our suggested modifications are incorporated in the above advice).  |
| REP/<br>113 | Natural<br>England | SDC3                | We note that we have previously provided your authority with advice regarding this policy and subsequently, as part of advice in relation to the Habitats Regulations Assessment (HRA) in relation to your Local Plan, including detailed hydrological impacts advice. We are disappointed to see that your previous policy has been weakened by the removal of the following wording: " A tighter target of 80 litres/person/day should be met for significant, strategic scale developments."  Development Sites  We note that an updated SHELAA will be published as part of the Local Plan submission and will be happy to comment regarding environmental constraints in relation to new allocations within it.  The following comments relate to the areas identified as development sites (identified as deliverable and without existing planning permission) on the 'Crawley Local Plan Map' and within 'Policy H2: Key Housing Sites', where relevant environmental constraints have not been addressed within the constraints outlined in the current SHELAA.  Forge Wood – Proposed Housing  It is noted that the majority of the overall neighbourhood of Forge Wood site is already subject to outline planning permission. Constraints in relation to this area as shown on the above map, include a number of public rights of way and areas of deciduous woodland priority habitat, some of which is also ancient woodland.  Heathy Farm – from the map shown in the latest available SHELAA document, this entire site consists of deciduous woodland priority habitat, about which the National Planning Policy Framework states:  "Habitats and biodiversity  174. To protect and enhance biodiversity and geodiversity, plans should:  b) promote the conservation, restoration and enhancement of priority habitats, ecological networks and the protection and recovery of priority species; and identify and pursue opportunities for securing measurable net gains for biodiversity."  Priority habitat, is that identified on a list, (required by section 41 of the Natural Environment and R |

| Ref.        | Respondent         | Policy      | Comments  |
|-------------|--------------------|-------------|---|
| No.         |                    | /<br>  Para |   |
|             |                    | Para        | Crawley Station and Car Parks (deliverable) – Public right of way through site. Cross Keys (developable) – Public right of way along southern boundary.  Housing and Open Space Sites Henty Close, Bewbush 24 dwellings – This site lies outside of the existing built up area and is in close proximity to the High Weald Area of Outstanding Natural Beauty (AONB). The proposed use of the site for the development of 24 dwellings would need to address any potential impact on the nearby AONB and would need to be in accordance with the requirements of the High Weald AONB's Management Plan. In addition, there is a public right of way along the site's western boundary.  Housing, Biodiversity and Heritage Site Land east of Balcombe Road/Street Hill, Pound Hill (deliverable) 15 dwellings - This site also lies outside of the existing built up area and is in close proximity to the High Weald Area of Outstanding Natural Beauty (AONB). The proposed use of the site for the development of 15 dwellings would need to address any potential impact on the nearby AONB and would need to be in accordance with the requirements of the High Weald AONB's Management Plan. The site also contains several areas of deciduous woodland priority habitat, for which as outlined above, the NPPF requires that plans provide their conservation, restoration and enhancement. The constraints section in the SHELAA refers to the site also forming part of a Site of Nature Conservation Importance (SNCI). Although Natural England does not hold records of such sites, we advise that the NPPA requires that such sites should be safeguarded: |
|             |                    |             | "171. Plans should: allocate land with the least environmental or amenity value," and "174. To protect and enhance biodiversity and geodiversity, plans should: a) Identify, map and safeguard components of local wildlife-rich habitats and wider ecological networks, including the hierarchy of international, national and locally designated sites of importance for biodiversity;"  Suggested Modifications: (Our suggested modifications are incorporated in the above advice).   |
| REP/<br>113 | Natural<br>England | HRA         | Water Resources-Arun Valley SPA, Ramsar Site and SAC.  As stated above, we have previously provided advice regarding hydrological impacts, in relation to your 'Report to Inform the HRA'. We also have the following related advice to offer, in relation to this current Local Plan consultation:  We welcome the ongoing engagement with your Authority regarding the requirement for all development served by Southern Water's Sussex North Water Supply Area to demonstrate water neutrality.  As you are aware Natural England has reviewed data regarding the abstraction license at Hardham with the EA and the Water Company. Our role is to provide advice on potential impacts of abstraction operations on statutory wildlife sites.  In December 2019 Natural England wrote to Southern Water services to state that based on a recent evidence review of the Hardham groundwater abstraction, an adverse effect on the integrity of the Arun Valley SAC, SPA and Ramsar  |

| Ref.<br>No. | Respondent                         | Policy<br>/<br>Para | Comments   |
|-------------|------------------------------------|---------------------|--|
|             |                                    |                     | features could not be excluded with certainty. This abstraction is a significant contributor during certain supply conditions to Southern Water's Sussex North supply area. This area supplies Crawley and has clear implications for Plans and Projects in this area. Furthermore, the Gatwick Sub-Regional Water Cycle Study has concluded that water use within the district will need to demonstrate neutrality for enough water to be available to the district.  The Environment Agency and Natural England are working with Southern Water to try to identify a long term more sustainable water supply. In the meantime, whilst the adverse effect remains or is uncertain, development in Crawley must be certain not to add to this adverse effect.  This will need to be tested through Crawley Local Plan's HRA, and again we welcome ongoing involvement in this process and the work that Crawley has undertaken thus far to assess this impact through the HRA. Once this has been completed it will support the test of soundness for the Local Plan. Therefore, in the absence of the completed HRA we cannot comment on soundness for this aspect of the Plan. As afore mentioned, we welcome the work you have commissioned thus far regarding water resources and look forward to continuing to work with you on this matter. We advise that this requirement should be an essential target in the Sustainability Appraisal. With clear links to the quantum of housing numbers coming forward.  Suggested Modification:   |
| Reiga       | te and Banste                      | ad Coun             |  |
| REP/<br>058 | Reigate and<br>Banstead<br>Council | Policy<br>EC4       | Thank you for the opportunity to comment on the Regulation 19 Crawley Borough Local Plan 2021- 2037 (January 2021), draft Sustainability Appraisal (January 2021), Local Plan Map (May 2021), Viability Study (March 2021), Transport Study (December 2020), and draft Habit Regulation Assessment (January 2021). We previously submitted our response to the Regulation 19 Crawley Borough Local Plan 2020-2035 (January 2020) and associated key documents on the 2nd March 2020. We will therefore focus this response on the new changes since then, on the understanding that our response to the previous Regulation 19 consultation will be submitted in full, to the Secretary of State for the Local Plan's examination, along with responses received in this consultation.  Reigate and Banstead Borough Council ("RBBC") note that the new Strategic Employment Location known as 'Gatwick Green' (Policy EC4) is proposed for the first time in this Publication Local Plan and was not included in the 2020 publication plan. It is included to aim to address Crawley's identified need for industrial business floorspace as the land is no longer proposed to be safeguarded to Gatwick airport expansion. We would like to share some of the following comments/concerns.  Under the proposed allocation Policy EC4, no detail of vehicle access is provided. Rather we have been recommended by Crawley Borough Council ("CBC") to view the 1st Regulation 19 comments made by Savills obo the site promoter, Wilky Group (with site layout drawings by Lyons + Sleeman and Hoare Architect). The "preliminary" site layout plan |

| Ref.        | Respondent                                    | Policy            | Comments  |
|-------------|---|-------------------|---|
| No.         |   | /<br>Para         |   |
|             |   | raia              | 11/091/SK-62 shows two points of "Primary Site Access", both off Balcombe Road (B2036), with secondary site access from Peeks Brook Lane.  The drawing also shows existing public rights of way improvements in the site to be investigated. We object to the inclusion of the word "minimum" in front of the site area 24.1ha that is allocated for B8 (with some B2 if needed). This word allows for too much uncertainty within the site allocation, and should be removed, and potentially replace by "up to". The Transport Study (May 2021) produced by Stantec highlights that the Gatwick Green employment site will be 70% B8 and 30% B2, and would predominantly generate freight/HGV traffic, "with the greatest impacts on Balcombe Road". The impact of the proposed site allocation on the road networks is modelled in Scenario 2. The Study notes (para 7.7.2) that cross-boundary impacts into Surrey have been reviewed. We therefore strongly support the proposed ban for HGV's left turn in and right turn out at the access/egress junctions on Balcombe Road to mitigate the adverse impacts on Balcombe Road in Surrey County. For reasons of soundness, we recommend that the suggested requirement from the Transport Study: "left turn in and right turn out bans for HGV's at Gatwick Green's access/egress junctions" are reflected strongly as a policy requirement in Policy EC4. We note that the Transport Study has also tested the Gatwick Green site (zones 320 and 321) for suburban offices, C1 use and hotel uses.  Whilst we appreciate that CBC have considered the transport impact on RBBC's site allocation at Horley Strategic Business Park (HOR9), we would recommend that the views of Surrey Countyl Council, the Highway Authority, for the northern part of Balcombe Road are sought.  We welcome the amendment to the proposed submission plan that It is also important now makes it clear that there is a distinction between the site allocation area and site uses that have been put forward for allocation at Gatwick Green by the site promoter, and the council's |
| REP/<br>058 | Reigate and<br>Banstead                       |                   | Statement of Common Ground In our last response to the Regulation 19 Local Plan Review (2020) we noted our concern that we had not been approached to produce a Statement of Common Ground ("SoCG") as advised by the National Planning Practice Guidance ("PPG"). However, both CBC and RBBC have since agreed to a SoCG, which was signed by both parties in February 2021. We fully appreciate CBC's initiative in preparing a SoCG with us.  Suggested Modifications:   |
| REP/<br>058 | Reigate and<br>Banstead<br>Borough<br>Council | SA/<br>SEA<br>p29 | The SA/SEA (page 29) the assessment of the sustainably of the proposed allocation site of Gatwick Green is less than neutral, with only one SA objectives being positive "green". Whilst we accept the Council's statement that this is the only "reasonable option" to accommodate the identified B8 logistics floorspace need identified, as all other sites promoted as currently in the airport safeguarding land for a second (southern) runway and A23 re-alignment (whereas this site is also  |

| Ref.<br>No. | Respondent                         | Policy<br>/<br>Para | Comments   |
|-------------|------------------------------------|---------------------|--|
|             |                                    |                     | safeguarded land for the airport's expansion, but for surface car parking), we do not see that the Council has assessed the sustainability of the option of not allocating a land to meet this identified B8 need. This is considered a failure of the SA/SEA to consider all reasonable options. This is an issue of legal compliance with regards to this proposed site allocation.  Conclusion  We hope that you find these comments helpful. Should you have any queries, please do not hesitate to contact us. We note that there are still outstanding results from some of the assessments in the HRA, so we wish to be notified when such results are published. We will be happy to discuss this, and any other comments made in the representation above in more detail.  Suggested Modifications:   |
| REP/<br>058 | Reigate and<br>Banstead<br>Council | HRA                 | We note that the draft Habitat Regulation Assessment ("HRA") has been prepared. We appreciate that the HRA takes into account our previous representation made in March 2020 to the Regulation 19 Local Plan and we look forward to seeing the results of the "in-combination" air quality effects assessment. The results of which will have an effect on the Mole Gap to Reigate Escarpment Special Area of Conservation ("SAC"). As the Plan area is at least 9.6km from the SAC, the draft HRA considers that the Bechstein's bat habitat will not be affected by the Local Plan and habitat loss and fragmentation will not be considered further in the HRA process. The Bat Conservation Trust ("BCT") guidance on thresholds for Core Sustenance Zones ("CSZ") is in line with the HRA findings and RBBC therefore do not dispute the decision.  We note that the draft HRA states that the site will not be considered further in the HRA process in terms of public access and disturbance. Again, RBBC do not dispute this decision in light of the draft HRA's findings but would recommend that strong consideration is taken for any large development sites.  RBBC would also like to stress the importance of the HRA's commitment to assessing the SAC site in further details in relation to air quality impacts (particularly NOx) and hydrological impacts. The findings of such impacts will be of great interest to us.  Draft HRA Table 6.1: presents a summary of "screened in" policies shows that Policy EC4 Strategic Employment Provision Screening category I and L was "screened in". In Appendix E, the conclusion for the site is RED, i.e. Screened in. The recommendation is for "further work" – "Detailed air quality modelling is currently underway to further define impacts associated with increased traffic movements. This will inform the HRA and Local Plan."  The draft HRA advises that "modal shift and behavioural changes could be encouraged – with consideration given to car free options, 20-minute neighbourhoods and developing strong links with LTP3. It is noted th |

| Ref.<br>No. | Respondent                  | Policy<br>/<br>Para | Comments  |
|-------------|-----------------------------|---------------------|---|
|             |                             |                     | This raises significant concern for us with regards to potential impacts from site development as it does not include freight traffic to / from the planned logistics site, which will be a much more significant part of the site traffic than employees' cars. This is planned to access the site from the local road network with all the implications for air quality adjacent to an AQMA close by to the north of the site on the opposite side of the M23.  |
|             |                             |                     | Suggested Modification:   |
| Ruspe       | er Parish Cour              | ncil                |   |
| REP/<br>134 | Rusper<br>Parish<br>Council | 2.17 -<br>12.22     | Rusper Parish Council would like to comment on your Local Plan Review.  Councillors and many Rusper residents are concerned about the Land West of Ifield development site that has been proposed under a duty to cooperate with Horsham District Council. They feel this would impact negatively on the proposed Crawley Local Plan as follows:-  The need for open space and access to local facilities which support healthy lifestyles would be reduced.  Landmarks, views, vistas and woodland would be destroyed.  The proposal does not take into account the existing character of the area.  Individual specimens or groups of trees that make a positive contribution to visual and biodiversity amenity wouldn't be retained.  There is a need to retain an area of special local character (Ifield golf club) which has social and communal value. It also has heritage significance and is a local landmark.  The loss of farmland would adversely affect the rural economy; the NPPF supports rural businesses.  Valued landscapes and biodiversity would be destroyed.  There would be light pollution on intrinsically dark landscapes and nature conservation.  Ifield Brook Meadows is included as an area of enjoyment, visual amenity, tranquillity and wild life. The western link road would have an adverse effect on this as the proposals seem to have cycle ways through parts of this conservation area.  Flash flooding would increase.  The site would suffer from noise from Gatwick Airport. |
| REP/        | Rusper                      | GI4                 | Rusper Parish Council would like to comment on your Local Plan Review.  |
| 134         | Parish<br>Council           |                     | Councillors and many Rusper residents are concerned about the Land West of Ifield development site that has been proposed under a duty to cooperate with Horsham District Council. They feel this would impact negatively on the proposed Crawley Local Plan as follows:-   |
|             |                             |                     | The need for open space and access to local facilities which support healthy lifestyles would be reduced.   |

| Ref.<br>No. | Respondent                  | Policy<br>/<br>Para | Comments  |  |
|-------------|-----------------------------|---------------------|---|--|
|             |                             |                     | <ul> <li>Landmarks, views, vistas and woodland would be destroyed.</li> <li>The proposal does not take into account the existing character of the area.</li> <li>Individual specimens or groups of trees that make a positive contribution to visual and biodiversity amenity wouldn't be retained.</li> <li>There is a need to retain an area of special local character (Ifield golf club) which has social and communal value. It also has heritage significance and is a local landmark.</li> <li>The loss of farmland would adversely affect the rural economy; the NPPF supports rural businesses.</li> <li>Valued landscapes and biodiversity would be destroyed.</li> <li>There would be light pollution on intrinsically dark landscapes and nature conservation.</li> <li>Ifield Brook Meadows is included as an area of enjoyment, visual amenity, tranquillity and wild life. The western link road would have an adverse effect on this as the proposals seem to have cycle ways through parts of this conservation area.</li> <li>Flash flooding would increase.</li> <li>The site would suffer from noise from Gatwick Airport.</li> </ul>                       |  |
| REP/<br>134 | Rusper<br>Parish<br>Council | ST4                 | Rusper Parish Council would like to comment on your Local Plan Review.  Councillors and many Rusper residents are concerned about the Land West of Ifield development site that has been proposed under a duty to cooperate with Horsham District Council. They feel this would impact negatively on the proposed Crawley Local Plan as follows:-  The need for open space and access to local facilities which support healthy lifestyles would be reduced.  Landmarks, views, vistas and woodland would be destroyed.  The proposal does not take into account the existing character of the area.  Individual specimens or groups of trees that make a positive contribution to visual and biodiversity amenity wouldn't be retained.  There is a need to retain an area of special local character (Ifield golf club) which has social and communal value. It also has heritage significance and is a local landmark.  The loss of farmland would adversely affect the rural economy; the NPPF supports rural businesses.  Valued landscapes and biodiversity would be destroyed.  There would be light pollution on intrinsically dark landscapes and nature conservation. |  |

| Ref.<br>No. | Respondent                       | Policy<br>/<br>Para | Comments   |
|-------------|----------------------------------|---------------------|--|
|             |                                  |                     | <ul> <li>Ifield Brook Meadows is included as an area of enjoyment, visual amenity, tranquillity and wild life. The western link road would have an adverse effect on this as the proposals seem to have cycle ways through parts of this conservation area.</li> <li>Flash flooding would increase.</li> <li>The site would suffer from noise from Gatwick Airport.</li> <li>Suggested Modifications:</li> </ul>   |
| Wave        | rley Borough                     | Council             |  |
| REP/<br>121 | Waverley<br>Borough<br>Council   | H1                  | Waverley acknowledges that Strategic Policy H1 of the draft Crawley plan seeks to deliver 5,320 homes from 2021 to 2037. This is 6,680 homes short of the housing need assessed under the government's standard method. Waverley recognises that Policy H1 states that this shortfall will be met by working closely with its neighbouring authorities, particularly those which form the Northern West Sussex Housing Market Area and will include continued assessment of potential urban extensions to Crawley.  Waverley Borough Council welcomes the policy making an explicit reference that Crawley Borough Council will continue to work closely with its neighbours in the Northern West Sussex Housing Market Area to explore opportunities to meet this unmet need which will include the assessment of potential urban extension to Crawley. It also welcomes paragraph 12.39 that states that this will primarily involve working with Horsham and Mid Sussex along with a small part of Reigate and Banstead, particularly an overlap with Horley. This is because Waverley considers that Crawley's unmet need must be met within the Housing Market Area that Crawley lies within. Waverley is unlikely to be able to take any further housing to meet unmet need from other local planning authorities when we review our Local Plan. Our adopted Local Plan already includes unmet need from Woking which is very challenging to meet given the significant planning constraints that cover our Borough. These constraints include the Green Belt, an AONB and the proximity of European sites in the form of Special Protection Areas.  This is an officer response agreed with the Council's Portfolio Holder for Planning Policy and Services.  Suggested Modification: |
|             | Sussex Count                     | y Counc             |  |
| REP/<br>032 | West Sussex<br>County<br>Council |                     | The current transport evidence base analysis has progressed considerably but is not yet fully complete. The County Council will continue to work with the Borough Council on further development of the evidence base towards resolution of the outstanding issues but considers that the Plan cannot yet be considered sound until this is achieved. The published report does not yet include costings for the highway mitigation on the County Council's highway network, although the County Council is aware of ongoing work to develop this. In addition, safety audit is still required for this highway mitigation to confirm that the design presented can be delivered.  |

| Ref.<br>No. | Respondent                       | Policy<br>/<br>Para | Comments   |
|-------------|----------------------------------|---------------------|--|
| Rep/<br>032 | West Sussex<br>County<br>Council | OS3                 | Further, several potential public transport schemes were presented as options in the transport study, but further evidence is required on costing, option selection for prioritisation, deliverability of prioritised schemes and delivery mechanisms to demonstrate that sufficient sustainable transport measures can be delivered during the Plan period to achieve the forecasted reductions in private car trips. This evidence is required to ensure compliance with paragraph 108 of the national Planning Policy Framework (NPPF). This certainty on the sustainable transport-based car trip reductions is needed to ensure that additional highway mitigation measures would not be required to prevent severe residual impacts on the highways network in compliance with paragraph 109 of NPPF. At present the extent of highway mitigation for the Strategic Road Network (SRN) has not yet been agreed with Highways England. The County Council will require assurance that the SRN mitigation package does not have any adverse effects with its interface with the local highway network but complements the rest of the mitigation package. The County Council will continue to work with the Borough Council and Highways England towards achieving this aim. We note that it is possible that the mitigation for the SRN may require some land adjacent to the SRN in third party ownership.  **Suggested Modifications:**  As outlined above, the Plan cannot be considered sound until the Transport evidence has been completed. We will continue to provide technical advice to support this work and offer assistance as necessary to address the soundness of the Plan.  We are pleased to see the importance of Public Rights of Way recognised in the Crawley Local Plan and the contribution they make, as part of the Borough's Green Infrastructure network, towards promoting active travel, reducing car journeys, improving residents' mental and physical wellbeing, providing safe, alternative routes for non-motorised users, achieving carbon-neutral status, improving air quality and |

| Ref.<br>No.  | Respondent                       | Policy<br>/<br>Para  | Comments  |
|--|----------------------------------|--|---|
| that the provision of additional facilities and services to support new development is a key objective system and it is important to retain, and where possible enhance, opportunities in the Borough for in as an alternative to the car.  Sustainable development approved through these policies provides Crawley Borough Council with the existing and surrounding PRoW networks through surface improvements (to mitigate against the effect usage), upgrading footpaths to bridleways and creating new paths, improving links and connectivity and across its borders. Policy OS3 is negatively worded however to assume development will alway network and only then should mitigation measures be sought. We would like to see more emphasis of against that can be achieved.  Suggested Modifications:  It is suggested that the first sentence of Policy OS3 be amended to include the words 'and enhanced to be consistent with para. 98 of NPPF with more emphasis on opportunities to provide better facilities. Rights of Way. |                                  | Sustainable development approved through these policies provides Crawley Borough Council with the chance to enhance existing and surrounding PRoW networks through surface improvements (to mitigate against the effects of increased usage), upgrading footpaths to bridleways and creating new paths, improving links and connectivity within the Borough and across its borders. Policy OS3 is negatively worded however to assume development will always adversely affect the network and only then should mitigation measures be sought. We would like to see more emphasis on the positive net gains that can be achieved.  Suggested Modifications: It is suggested that the first sentence of Policy OS3 be amended to include the words 'and enhanced' (as set out below) to be consistent with para. 98 of NPPF with more emphasis on opportunities to provide better facilities for users of Public Rights of Way.  "Public Rights of Way will be protected and enhanced by ensuring that development does not result in the loss of, or |   |
| REP/<br>032  | West Sussex<br>County<br>Council | IN1  | adversely affect, a Right of Way or other recreational route, unless a new route is provided of equal or better value".  West Sussex County Council are supportive of Policy IN1 (Infrastructure Provision) as it is worded flexibly to secure CIL contributions or S106 for the funding of education infrastructure.  The methodology used in the 'Whole Plan Policies and Community Infrastructure Levy Viability Assessment' (March 2021) excludes education contributions on the basis that it is assumed they would be sought through CIL (page 50). This does not reflect the approach taken in Policy IN1 which is worded flexibly to seek both in accordance with CIL regulations for a site as it comes forward. Therefore, the viability of the plan policies seeking education contributions through s106 has not been tested through the evidence. However, it is noted that housing delivery in Crawley Borough is more likely to cumulatively generate the need for school places rather than seeking site specific contributions and this should be explained in the evidence base as suggested below.  Suggested Modifications:  It is therefore recommended that further text is added to the viability assessment to explain the specific circumstances in Crawley Borough, why education has been excluded in the evidence preparation and that Policy IN1 allows for s106 contributions if an unallocated site came forward, subject to a separate site specific viability assessment.  Further to this, West Sussex County Council would support the preparation of a Statement of Common Ground setting out the joint working that is ongoing between Crawley Borough Council, Horsham Borough Council and West Sussex County Council towards meeting the education requirements arising from new housing development in Crawley Borough. |

| Ref.<br>No. | Respondent                       | Policy<br>/<br>Para | Comments   |
|-------------|----------------------------------|---------------------|--|
| REP/<br>032 | West Sussex<br>County<br>Council | IN3                 | The gigabit ambitions have moved on and we should capture that correctly in the Local Plan. I've tried to make small amendments to keep the original spirit of our thinking, and to reflect that more broadly it is now more about gigabit-capable technologies and attracting inward investment rather than solely about connectivity for individual premises.  Suggested Modifications:  Please consider a new paragraph 8.23: West Sussex Councils have invested in new duct and dark fibre infrastructure linking key urban centres from Crawley in the north of the county to Brighton on the South Coast which is available to the market to lease. The network has the potential to unlock further fibre deployments to premises but could also be a significant enabler for regional connectivity as the demand for scalable, cost-effective bandwidth with low latency increases. The network links economic hubs and sites of strategic development and will enable businesses to access internet services and also form private networks that support innovation and collaboration.  Please consider amending the following two paragraphs as below:  8.23 As the demand for digital services increases from consumers alongside business demand for gigabit-capable infrastructure in order to innovate, differentiate and add value, it will be important to provide full fibre deployment to every premise. Consumers will demand more choice of suppliers. Increased speeds and data transmission and the demands of future technologies such as 5G will rely on accessible high quality fibre infrastructure.  8.24 West Sussex Councils share an exciting ambition to increase coverage of digital infrastructure providing gigabit-capable broadband speeds and connectivity. Working together the councils recognise that high quality digital infrastructure is a significant factor in attracting inward investment and enabling economic growth. |
| REP/<br>032 | West Sussex<br>County<br>Council | EC3/<br>9.46        | Suggested modification to Para. 9.46 and Appendix B – reference to the 'West Sussex Joint Minerals Local Plan (2018)' should now read 'West Sussex Joint Minerals Local Plan July 2018 (Partial Review March 2021)'.  Suggested Modifications:  Suggested modification to Para. 9.46 and Appendix B – reference to the 'West Sussex Joint Minerals Local Plan (2018)' should now read 'West Sussex Joint Minerals Local Plan July 2018 (Partial Review March 2021)'.   |
| REP/<br>032 | West Sussex<br>County<br>Council | GAT2                | Policy GAT2: Safeguarded Land for the potential future additional wide spaced runway as per the Gatwick Airport Master Plan is in conflict with Policy ST4: Safeguarding of a Search Corridor for a Crawley Western Link Road as substantial sections of the ST4 area lies within the GAT2 safeguarded area. Failing to address this issue may compromise the ability for Gatwick Airport to expand in the future and/or delivery of a western link road to support future growth. The Draft Local Plan therefore does not fully comply with the following sections of The National Planning Policy Framework due to the conflict:   |

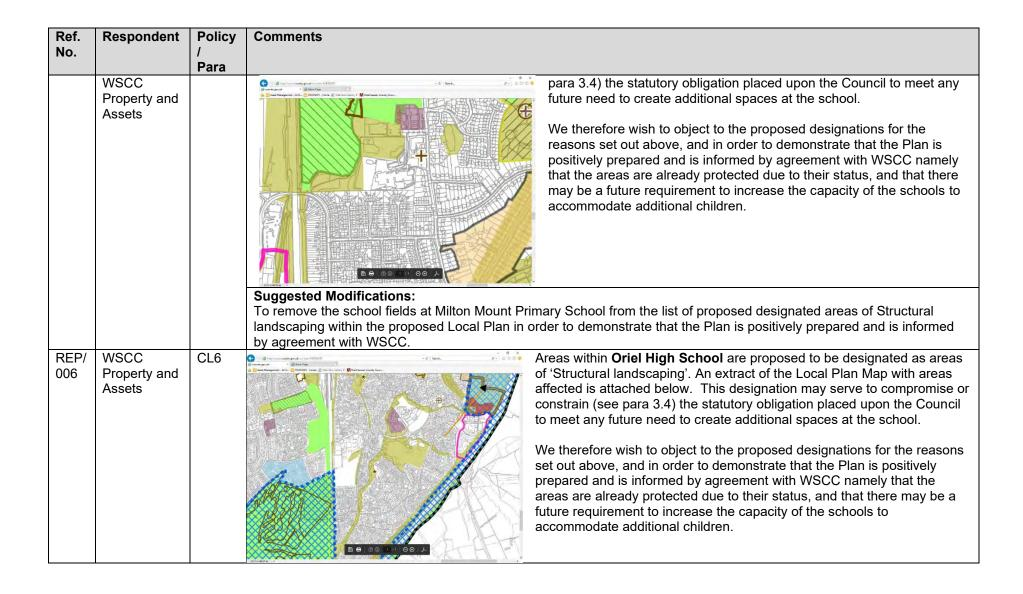
| Ref.<br>No. | Respondent                       | Policy<br>/<br>Para | Comments   |  |
|-------------|----------------------------------|---------------------|--|--|
|             |                                  |                     | <ul> <li>104 (c) – identify and protect, where there is robust evidence, sites and routes which could be critical in developing infrastructure to widen transport choice and realise opportunities for large scale development;</li> <li>104 (f) – recognise the importance of maintaining a national network of general aviation airfields, and their need to adapt and change over time – taking into account their economic value in serving business, leisure, training and emergency • 104 (f) – recognise the importance of maintaining a national network of general aviation airfields, and their need to adapt and change over time – taking into account their economic value in serving business, leisure, training and emergency service needs, and the Government's General Aviation Strategy.</li> <li>West Sussex County Council is aware that further technical analysis is currently underway to resolve the conflict. The objective of the analysis is to refine the alignment of the Link Road so that it does not conflict with the GAT2 boundary, or to come to an agreeable solution with all parties with regards to amended boundaries.</li> <li>Justification 17.25 – It should be noted that developments could be refused on highway grounds based on the potential severe cumulative impacts on the transport network, if the scheme is not implemented.</li> <li>Policy ST4 &amp; Justification 17.28 - As indicated in paragraph 17.28, there is potential that land may need to be compulsorily purchased in order to deliver the Western Relief Road.</li> <li>However, Policy ST4 does not include reference to the potential need for land to be compulsorily purchased in order to deliver the Standard commercial properties. This is not sound because the scheme is likely to be dependent upon a successful future application for a Compulsory Purchase Order which may need to be considered at a Public Inquiry. Therefore, Policy ST4 should be amended to specifically state that there is a potential need for land to be compulsorily purchased in order to deliver the scheme. Fail</li></ul> |  |
| REP/<br>032 | West Sussex<br>County<br>Council | ST4                 | Policy GAT2: Safeguarded Land for the potential future additional wide spaced runway as per the Gatwick Airport Master Plan is in conflict with Policy ST4: Safeguarding of a Search Corridor for a Crawley Western Link Road as substantial sections of the ST4 area lies within the GAT2 safeguarded area. Failing to address this issue may compromise the ability for Gatwick Airport to expand in the future and/or delivery of a western link road to support future growth.  The Draft Local Plan therefore does not fully comply with the following sections of The National Planning Policy Framework due to the conflict:  104 (c) – identify and protect, where there is robust evidence, sites and routes which could be critical in developing infrastructure to widen transport choice and realise opportunities for large scale development;  |  |

| Ref.<br>No. | Respondent                       | Policy<br>/<br>Para         | Comments   |
|-------------|----------------------------------|-----------------------------|--|
|             |                                  |                             | <ul> <li>104 (f) – recognise the importance of maintaining a national network of general aviation airfields, and their need to adapt and change over time – taking into account their economic value in serving business, leisure, training and emergency</li> <li>104 (f) – recognise the importance of maintaining a national network of general aviation airfields, and their need to adapt and change over time – taking into account their economic value in serving business, leisure, training and emergency service needs, and the Government's General Aviation Strategy.</li> <li>West Sussex County Council is aware that further technical analysis is currently underway to resolve the conflict. The objective of the analysis is to refine the alignment of the Link Road so that it does not conflict with the GAT2 boundary, or to come to an agreeable solution with all parties with regards to amended boundaries.</li> <li>Justification 17.25 – It should be noted that developments could be refused on highway grounds based on the potential severe cumulative impacts on the transport network, if the scheme is not implemented.</li> <li>Policy ST4 &amp; Justification 17.28 - As indicated in paragraph 17.28, there is potential that land may need to be compulsorily purchased in order to deliver the Western Relief Road.</li> <li>However, Policy ST4 does not include reference to the potential need for land to be compulsorily purchased in its reference to its impact on residential and commercial properties. This is not sound because the scheme is likely to be dependent upon a successful future application for a Compulsory Purchase Order which may need to be considered at a Public Inquiry. Therefore, Policy ST4 should be amended to specifically state that there is a potential need for land to be compulsorily purchased in order to deliver the scheme. Failing to amend Policy ST4 to reflect the potential need for land to be compulsorily purchased may compromise the future delivery of this section of the Western Relief Road or mea</li></ul> |
|             |                                  |                             | Suggested Modifications:  Refinement of the alignment of the Link Road so it does not conflict with the GAT2 boundary or to come to an agreeable solution with all parties with regards to the amended boundaries.   |
| REP/<br>032 | West Sussex<br>County<br>Council | The<br>Local<br>Plan<br>Map | The Local Plan Map does not currently show the Minerals Safeguarding Area which is required by para. 005 of the Planning Practice Guidance. It is requested that this is included as a modification to the Plan.  Suggested Modifications:  The Local Plan Map does not currently show the Minerals Safeguarding Area which is required by para. 005 of the Planning Practice Guidance. It is requested that this is included as a modification to the Plan.   |
| WSC         | C Property and                   | Assets                      |  |
| REP/<br>006 |                                  | CL6                         | The land at Cheals Roundabout is held for strategic infrastructure purposes, and to ensure that the road remains safe and can be well maintained. This representation was raised in our earlier response of 22 August 2019 in response to the  |

| Ref.<br>No. | Respondent                     | Policy<br>/<br>Para | Comments   |  |
|-------------|--------------------------------|---------------------|--|--|
|             | WSCC<br>Property and<br>Assets |                     | Local Plan Review, and we would request reassurance that our objection latest version in order to demonstrate that the plan is Positively Prepared A copy of the Local Plan Map with areas affected is attached below. |  |
|             |                                |                     | Suggested Modifications: In order to demonstrate that the Plan is positively prepared and is inform Removal of the designations of 'Structural landscaping' to the areas to the green.                                 |  |

| Ref.<br>No. | Respondent                     | Policy<br>/<br>Para | Comments  |
|-------------|--------------------------------|---------------------|---|
| REP/<br>006 | WSCC<br>Property and<br>Assets | CL6                 | The Oaks Primary School is proposed to be designated as a 'Biodiversity Opportunity Area' (bright green) and an area of 'Structural landscaping' (olive green). An extract of the Local Plan Map with areas affected is attached below. These designations may serve to compromise or constrain (see para 3.4) the statutory obligation placed upon the Council to meet any future need to create additional spaces at the school, particularly in view of the proposed new housing allocations in Tilgate.  We therefore wish to object to the proposed designations for the reasons set out above and in order to demonstrate that the Plan is positively prepared and is informed by agreement with WSCC, namely that the areas are already protected due to their status, and that there may be a future requirement to increase the capacity of the schools to accommodate additional children.  Suggested Modifications:  To remove the school fields and buildings at The Oaks Primary School from the list of proposed designated areas of 'Biodiversity Opportunity Area' (bright green) and an area of 'Structural landscaping' (olive green) within the proposed Local Plan in order to demonstrate that the Plan is positively prepared and is informed by agreement with WSCC. |

| Ref.<br>No. | Respondent                     | Policy<br>/<br>Para | Comments   |  |
|-------------|--------------------------------|---------------------|--|--|
| REP/<br>006 | WSCC<br>Property and<br>Assets | CL6                 | Our Lady Queen of Heaven School is proposed to be designated as an area of 'Structural landscaping'. An extract of the Local Plan Map with areas affected is attached below. This designation may serve to compromise or constrain (see para 3.4) the statutory obligation placed upon the Council to meet any future need to create additional spaces at the school.  We therefore wish to object to the proposed designations for the reasons set out above, and in order to demonstrate that the Plan is positively prepared and is informed by agreement with WSCC namely that the areas are already protected due to their status, and that there may be a future requirement to increase the capacity of the schools to accommodate additional children. |  |
|             |                                |                     | Suggested Modifications:  To remove the school fields at Our Lady Queen of Heaven School from the list of proposed designated areas of Structural landscaping within the proposed Local Plan in order to demonstrate that the Plan is positively prepared and is informed by agreement with WSCC.  |  |
| REP/<br>006 |                                | CL6                 | Areas in <b>Milton Mount Primary School</b> are proposed to be designated as areas of 'Structural landscaping'. An extract of the Local Plan Map with areas affected is attached below. This designation may serve to compromise or constrain (see   |  |



| REP/ WSCC Property and Asset Management  REP/ WSCC Property and Assets Management  REP/ WSCC Will actively support future proposals to put this land forward for residential development.  Suggested Modifications: None  The land at Cheals Roundabout is held for strategic infrastructure purposes, and to ensure that the road remains safe and can be well maintained. This representation was raised in our earlier response of 22 August 2019 in response to the Local Plan Review, and we would request reassurance that our objection has been considered and is reflected in this latest version in order to demonstrate that the plan is Positively Prepared.  A copy of the Local Plan Map with areas affected is attached below.  As a consequence we would request:  • Removal of the designations of 'Structural landscaping' to the areas to the north and east of the roundabout shaded olive green, and also  Removal of the designation as 'Biodiversity Opportunity Areas' of the area to the south of the roundabout shaded bright green.   | Ref.<br>No. | Respondent             | Policy<br>/<br>Para | Comments  |
|--|-------------|------------------------|---------------------|---|
| Property and Asset Management  REP/ 006 |             |                        |                     | To remove the school fields at Oriel High School from the list of proposed designated areas of Structural landscaping within the proposed Local Plan in order to demonstrate that the Plan is positively prepared and is informed by agreement  |
| Property and Assets Management  Assets Management  Acopy of the Local Plan Map with areas affected is attached below.  As a consequence we would request:  As a consequence we would request:  Removal of the designations of 'Structural landscaping' to the areas to the north and east of the roundabout shaded olive green, and also Removal of the designation as 'Biodiversity Opportunity Areas' of the area to the south of the roundabout shaded bright   |             | Property and<br>Asset  | H2                  | WSCC will actively support future proposals to put this land forward for residential development.  Suggested Modifications:   |
| Suggested Modifications:   |             | Property and<br>Assets | GI3                 | and can be well maintained. This representation was raised in our earlier response of 22 August 2019 in response to the Local Plan Review, and we would request reassurance that our objection has been considered and is reflected in this latest version in order to demonstrate that the plan is Positively Prepared.  A copy of the Local Plan Map with areas affected is attached below.  A copy of the Local Plan Map with areas affected is attached below.  As a consequence we would request:  • Removal of the designations of 'Structural landscaping' to the areas to the north and east of the roundabout shaded olive green, and also  Removal of the designation as 'Biodiversity Opportunity Areas' of the area to the south of the roundabout shaded bright green. |

| Ref.<br>No. | Respondent                     | Policy<br>/<br>Para | Comments   |  |
|-------------|--------------------------------|---------------------|--|--|
|             |                                |                     | In order to demonstrate that the Plan is positively prepared and is informed by agreement with WSCC we would request:  Removal of the designations of 'Structural landscaping' to the areas to the north and east of the roundabout shaded olive green, and also  Removal of the designation as 'Biodiversity Opportunity Areas' of the area to the south of the roundabout shaded bright green.   |  |
| REP/<br>006 | WSCC<br>Property and<br>Assets | GI3                 | The Oaks Primary School is proposed to be designated as a 'Biodiversity Opportunity Area' (bright green) and an area of 'Structural landscaping' (olive green). An extract of the Local Plan Map with areas affected is attached below. These designations may serve to compromise or constrain (see para 3.4) the statutory obligation placed upon the Council to meet any future need to create additional spaces at the school, particularly in view of the proposed new housing allocations in Tilgate.  We therefore wish to object to the proposed designations for the reasons set out above and in order to demonstrate that the Plan is positively prepared and is informed by agreement with WSCC, namely that the areas are already protected due to their status, and that there may be a future requirement to increase the capacity of the schools to accommodate additional children  Suggested Modifications:  To remove the school fields and buildings at The Oaks Primary School from the list of proposed designated areas of 'Biodiversity Opportunity Area' (bright green) and an area of 'Structural landscaping' (olive green) within the proposed Local Plan in order to demonstrate that the Plan is positively prepared and is informed by agreement with WSCC. |  |

| Ref.<br>No. | Respondent                     | Policy<br>/<br>Para | Comments   |
|-------------|--------------------------------|---------------------|--|
| REP/<br>006 | WSCC<br>Property and<br>Assets | GI3                 | Holy Trinity CE School is proposed to be designated as a 'Biodiversity Opportunity Area' (bright green). An extract of the Local Plan Map with areas affected is attached below. This designation may serve to compromise or constrain (see para 3.4) the statutory obligation placed upon the Council to meet any future need to create additional spaces at the school.  We therefore wish to object to the proposed designations for the reasons set out above, and in order to demonstrate that the Plan is positively prepared and is informed by agreement with WSCC namely that the areas are already protected due to their status, and that there may be a future requirement to increase the capacity of the schools to accommodate additional children. |
|             |                                |                     | Suggested Modifications: To remove the school fields at Holy Trinity CE School from the list of proposed designated areas of Biodiversity Opportunity Areas within the proposed Local Plan in order to demonstrate that the Plan is positively prepared and is informed by agreement with WSCC.  |

## iv. Further Publication Consultation (9 May – 20 June 2023)

| Ref. No. | Respondent                        | Policy/<br>Para | Comments   |  |  |  |
|----------|-----------------------------------|-----------------|--|--|--|--|
| Chiches  | Chichester District Council       |                 |  |  |  |  |
| REP/160  | Chichester<br>District<br>Council | CL4             | supports the introduction of high-density targets for the Town Centre and accessible locations (Policy CL4) and the housing typology policies (Policy H3, H3a – H3f) which will help to maximise capacity and positively influence development opportunities.  Suggested Modifications:  |  |  |  |
| REP/160  | Chichester<br>District<br>Council | H1              | Crawley Local Plan Review - Regulation 19 and response to Duty to Cooperate request Thank you for consulting Chichester District Council (CDC) on the Regulation 19 Crawley Borough Submission draft Local Plan 2024 - 2040, published 9 May 2023. This letter sets out our formal response to the consultation, and our formal response to your request (14 April 2023) that CDC consider assisting Crawley Borough Council (CBC) in addressing unmet development needs under the Duty to Cooperate provisions of 7,050 dwellings and particular housing types needed to meet the needs of specific communities. In our 7 March 2021 response to the January 2021 Regulation 19 consultation, we:  • welcomed the continued recognition given to the ongoing work of the West Sussex and Greater Brighton Strategic Planning Board in addressing cross-boundary and sub-regional matters to ensure that the strategic development and infrastructure needs of the overall area are met as far as possible within the context of the provision of the National Planning Policy Framework (NPPF) (as set out in Topic Paper 1: Unmet needs and Duty to Cooperate).  • noted the position of Crawley Borough Council (CBC) as being unable to meet its OAHN and that CBC needs to look to other authorities in the wider area.  • recognised that there was a significant shortfall over the plan period of 6,680 dwellings, as a result of 5,320 dwellings being the maximum which could sustainably be delivered at that time.  • set out that we would encourage CBC to further investigate all potential opportunities to increase housing provision within its plan area to ensure that no stone is left unturned by the Council in maximising the potential of the existing urban areas to regenerate and be intensified, where appropriate to do so.  • committed to continuing to engage constructively, actively and on an ongoing basis with other local authorities and organisations to address sub-regional issues, including through the West Sussex and Greater Brighton Strategic Planning Board.  In response t |  |  |  |

|  | _    | Comments   |
|--|------|--|
|  | Para |  |
|  |      | <ul> <li>supports the recognition in Policy H1 and paragraph 12.38 that the supply figure is a minimum.</li> <li>supports paragraph 1.31 which recognises the ongoing role of the West Sussex and Greater Brighton Strategic Planning Board in discussing strategic issues (including the preparation of the Local Strategic Statement) and the partnership working to resolve the water supply constraint to development within the Sussex North Water Resource Zone.</li> <li>supports the approach to housing provision set out in Policy H1 and the commitment to continue to work closely with neighbouring authorities, particularly those which form the Northern West Sussex Housing Market Area to explore opportunities for meeting unmet need. CDC agree that the Northern West Sussex Housing Market Area authorities are best placed to fulfil this role.</li> <li>supports the acknowledgement in paragraphs 12.17 – 12.23 of the draft Local Plan that, in the longer term, well planned urban extensions could form an important way to meet Crawley's unmet housing needs, through informing discussions with neighbouring authorities within the Northern West Sussex Housing Market Area.</li> <li>In response to your Duty to Cooperate request dated 14 April 2023:</li> <li>CDC recently published our Proposed Submission Local Plan 2021 – 2039 for Regulation 19 consultation. The position set out in the Plan is that following the completion of evidence work, we will be providing a supply of 575dpa; a total of 10,350 dwellings over the plan period. This is below our objectively assessed need figure of 638dpa due to the significant constraint of A27 junction capacity. Therefore, CDC are also generating an unmet housing need which we have been engaging with neighbouring authorities on under the Duty to Cooperate. This also means that we are unable to assist the South Downs National Park Authority with their unmet needs (arising from the part of the SDNP within Chichester District) as was previously proposed in the Preferred Approach draft of the Local Plan (20</li></ul> |
|  |      | ouggested modifications.   |

| Ref. No. | Respondent                        | Policy/<br>Para       | Comments  |
|----------|-----------------------------------|-----------------------|---|
| REP/160  | Chichester<br>District<br>Council | H3<br>H3a-H3f         | supports the introduction of high-density targets for the Town Centre and accessible locations (Policy CL4) and the housing typology policies (Policy H3, H3a – H3f) which will help to maximise capacity and positively influence development opportunities.   |
|          |                                   |                       | Suggested Modifications:  |
| REP/160  | Chichester<br>District<br>Council | SDC4                  | supports the approach taken to water neutrality and Policy SDC4 Water Neutrality. This has resulted from joint working by Chichester District Council, Horsham District Council and Crawley Borough Council to produce technical evidence to support the approach. We will welcome continued joint working with CBC on the delivery of the implementation scheme to ensure proposed new development demonstrates water neutrality and meets the requirements of the Habitats Regulations.  Suggested Modifications:   |
| Environi | ment Agency                       | /                     |   |
| REP/062  | Environment<br>Agency             |                       | Thank you for your consultation which we received on 10 May 2023. Having reviewed The Regulation 19 consultation, we find it "SOUND" subject to some minor changes for clarification purposes  Suggested Modifications:   |
|          |                                   |                       |   |
| REP/062  | Environment<br>Agency             | Water Quality<br>1.31 | Water Quality The plan covers most aspects of surface water quality to some extent but could be improved. Climate change impacts have been included in the Local Plan, but the impacts of climate change on surface water quality were not adequately addressed. The local plan should give more detail on measures to protect and enhance the status water bodies under the Water Environment (Water Framework Directive) (England and Wales) Regulations. This should be done in relation to the various elements making up the overall water body status.  Specific comments   |
|          |                                   |                       | Page 14, 1.31, on "Partnership working to resolve the water supply constraint to development affecting the local authority areas within the Sussex North Water Resource Zone. Joint commissioning of technical evidence to secure water neutrality and ensure new development does not add to the impacts of water abstraction on internationally protected habitats." Comment: It is good to see the plan is setting partnerships to resolve water supply and water neutrality. However, water quality is essential in water supply towards current and future water needs. How will partnership working be used to address water quality impacts. |
|          |                                   |                       | Suggested Modifications:  |
| REP/062  | Environment<br>Agency             | IN1 8.11              | Page 100, 8.11, on "The Water Cycle Study Crawley Addendum Report (January 2021) identifies that the flow permit for Crawley Wastewater Treatment Works is likely to be exceeded towards the end of the 2025-2030 period (near the end of the AMP8 period). Thames Water has confirmed that the works is close to its treatment capacity and will exceed its permit during the Local Plan period. A new permit from the Environment Agency is likely to require a tighter Ammonia, Biochemical Oxygen Demand (BOD) and suspended solids consent, likely requiring an upgrade to achieve. It should be noted that in the event of                    |

| Ref. No. | Respondent            | Policy/<br>Para        | Comments  |
|----------|-----------------------|------------------------|---|
|          |                       |                        | an upgrade to sewerage network assets being required, up to three years lead in time is usual to enable for the planning and delivery of the upgrade."  Comment: The local plan correctly states that there may be a long lead time for wastewater treatment upgrades. It is therefore imperative that Crawley Borough Council is proactive and initiates discussion with the water company, helping the company by providing relevant data and information they require.  Page 100, 8.11, on "Wastewater/Sewage Treatment Works upgrades take longer to design and build. Implementing new technologies and the construction of a major treatment works extension or new treatment works could take up to ten years to plan, design, obtain approvals and build. In case of major development, it is strongly recommended that developers engage with Thames Water, as the wastewater infrastructure provider, at the earliest opportunity to establish: • the development's demand for wastewater/sewage treatment and network infrastructure, both on and off site, and whether it can be met; and; • what loading/flow from the development is anticipated."  Comment: The Crawley Borough Council should be proactive by encouraging developers to engage with the water company early in the planning process.  Suggested Modifications:  |
| REP/062  | Environment<br>Agency | Infrastructure<br>Plan | Infrastructure Delivery Plan (IDP) We have reviewed the Flood Defence section of this Plan, and we are pleased to note the content has been updated in line with comments we made at a previous review.  Suggested Modifications:   |
| REP/062  | Environment<br>Agency | SHLAA<br>H2            | Strategic Housing Assessment Land Availability Assessment Currently two sites identified for housing in Local Plan Policy H2 are partially at risk to flooding though it appears feasible that both these sites, Land Adjacent to Desmond Anderson and Land West of Balcombe Road/Street Hill, can be designed/developed in a sequential way to avoid built development in those areas at risk to flooding.  Previous discussions have taken place on the flood risk at these sites.  There are a few Larger Housing Sites with Planning Permission of September 2022, located in flood risk area. However, these sites have been reviewed and commented on at the planning stages by us, and we expect to see site specific Flood Risk Assessments from the site developer when these proposals moved ahead.  Two sites with flood risk as a constraint, Furnace Green Community Centre (Site Reference 86) and Henty Close (Site Reference 14) are currently classified as Site that are suitable but currently undeliverable/undevelopable. It is commented that these be considered as windfall sites, though we would ask to be consulted on any development proposals should these sites come forward.  Several sites, including Site References 65, 72, 73, 75, 76, 77, 78, 79 and 80 all have significant constraints on development posed by flooding. We welcome that all these sites are currently classified as being unsuitable for residential development and consider this an appropriate conclusion. Site References 94, 95 and 96 are partially constrained by flooding, and again welcome that these are not currently considered to be suitable for residential development. Should the stance on any of these sites change, we would wish to be consulted. |

| Ref. No. | Respondent            | Policy/<br>Para                      | Comments   |
|----------|-----------------------|--------------------------------------|--|
|          |                       |                                      | Suggested Modifications:   |
| REP/062  | Environment<br>Agency | SDC3<br>15.34                        | Page 219, 15.34, on "As well as applying to the demand for public water supplies, it is also an environmental issue that can cause deterioration of the water environment in both the quality and quantity of water, and consequently restricts the ability of a waterbody to achieve 'good' status under the Water Framework Directive."  Comment: More information needs to be provided on the direct and indirect relationship between ensuring water supply and impacts on water quality. The Local Plan should provide more information on how 'good status' will be ensured under the Water Environment (Water Framework Directive) (England and Wales) Regulations.  Suggested Modifications:   |
| REP/062  | Environment<br>Agency | EP1<br>EP2                           | Flood Risk The two Policies, EP1 and EP2, set out the Policy approach to managing flood risk in development planning for Crawley Borough. These Policies are essential, as flood risk is a key issue for Crawley, with parts of the Borough being at significant risk to fluvial flooding from the River Mole catchment, as well as other areas being at risk from surface water flooding. The content and reasoned justification of Policy EP1, Development and Flood Risk, appears sound. As commented above, the SFRA is an important document in setting out the flood risk in the Borough and in outlining recommendations that should be considered in the identification of site allocations and the determining of planning applications. The current SFRA is considered to be fit for purpose, though consideration should be given to updating the SFRA when new or revised information become available. The content of Policy EP1 does reflect the update to the Planning Policy Guidance from August 2022 related to the definition of the functional floodplain, or Flood Zone 3b. The content and reasoned justification for Policy EP2, Flood Risk Guidance for Householder Development and Small Non-Residential Extensions, appear sound. This type of development can have a cumulative impact on flood risk, though in these instances, should be considered through an appropriate assessment. The content of this Policy would allow for this proportionate assessment of flood risk for these types of development, the nature of which is clearly set out within Policy EP2.  Suggested Modifications: |
| REP/062  | Environment<br>Agency | Sustainability<br>Appraisal /<br>SEA | Draft Sustainability Appraisal/SEA The SA/SEA recognises that flood risk is one of the Sustainability issues facing Crawley. Section A11 highlights the nature of the flood risk within the Crawley Borough, and the importance of this constraints being recognised in the Local Plan is welcomed, as it the importance of flood risk continuing to remain so in planning for Crawley's future.  Section A13 refers to the Strategic Flood Risk Assessment (SFRA). The SFRA is an important document in setting out the flood risk in the Borough and in outlining recommendations that should be considered in the identification of site allocations and the determining of planning applications. The current SFRA considers to be fit for purpose, though by its very nature does represent a point in time. You should consider updating the SFRA when new information is available.  Policies EP1, Development and Flood Risk, and EP2, Flood Risk Guidance for Householder Development and Minor Non-residential development, are related to how the flood risk in the Borough will be managed in terms of development planning.   |

| Ref. No.          | Respondent             | Policy/<br>Para             | Comments   |
|-------------------|------------------------|-----------------------------|--|
|                   |                        |                             | <ul> <li>For Policy EP1, the choice of including a locally specific flood risk policy appears sound, as it better enables flood risk to be dealt with in a locally specific manner whilst strengthening the National Policy on development and flood risk.</li> <li>For Policy EP2, the choice of including a specific policy detailing bespoke requirements for householder applications appears sound, as these types of application can result in a cumulative impact on flood risk though the nature and scale of supporting information should be proportionate to the development type.</li> <li>Suggested Modifications:</li> </ul>   |
| Historic          | England                |                             |  |
| REP/061<br>(2023) | Historic<br>England    | Local Plan Heritage Chapter | As the Government's adviser on the historic environment Historic England is keen to ensure that the protection of the historic environment is fully taken into account at all stages of the planning process. This includes formulation of local development policy and plans, supplementary planning documents, area and site proposals, and the on-going review of policies and plans. Historic England commented on matters relating to the historic environment and heritage assets within the draft Local Plan in our letter of 27 February 2020, and we are content that the objective of the National Planning Policy Framework to set out a positive and clear strategy for the conservation, enjoyment and enhancement of the historic environment (NPPF, Paragraphs 185) has been achieved. We are also pleased to restate our view that, with the revisions included since our last letter, the draft Plan contains strategic policies to deliver the conservation and enhancement of the historic environment in accordance with NPPF Paragraph 20d. these points were confirmed in our letter of 29 April 2021 in relation to the Regulation 19 consultation at the time.  We previously requested assurance that an up-to-date evidence base existed for the historic environment elements of the Crawley Local Plan has been prepared. In this respect, we note the publication of the Crawley Heritage Assets Review Overarching Document (January 2021) which updates a number of earlier documents.  These comments are based on the information provided by you at this time and for the avoidance of doubt does not reflect our obligation to advise you on, and potentially object to, any specific development proposal which may subsequently arise from this or later versions of the plan and which may, in our view, have adverse effects on the historic environment.  Suggested Modifications: |
| REP/061<br>(2023) | Historic<br>England    | SA                          | We commented separately on the scope of the Sustainability Appraisal by letter dated 27 February 2020 and reiterated our views in our letter 29 April 2021; we are content that the SA report for the Crawley Local Plan adequately covers the issues that may arise in respect of the potential effects of proposed development sites on heritage assets.  Suggested Modifications:   |
| Horley 7          | own Council            |                             |  |
| REP/101<br>(2023) | Horley Town<br>Council | EC4                         | Horley Town Council response to Regulation 19 Consultation of the Crawley Borough Council Local Plan Horley Town Council (HTC) welcomes the opportunity to comment on the Draft Local Plan and has considered the proposed plan at their planning meetings.  |

| Ref. No. Respondent | Policy/ | Comments   |
|---------------------|---------|--|
|                     | Para    |  |
| Ref. No. Respondent | _       | Our response focuses on Strategic Policy EC4: Strategic Employment Location which proposes land in the north east of Crawley, at Gatwick Green, to be allocated for delivery of a minimum of 13.73ha of new industrial land, predominantly for B8 storage and distribution uses. It is noted that this area is located right on the Crawley Borough Boundary, directly opposite the proposed Horley Business Park (within Reigate and Banstead Borough Council), separated by the Gatwick M23 spur road. As advised previously, the Horley Business Park is planned to have direct access to the M23 spur, however, we note that the Gatwick Green proposals (despite sitting adjacent to the spur road) would be accessed directly off of the Balcombe Road. As the site allocation is to comprise mainly warehousing it can be expected that the vehicle movements in and out of the site will be substantial.  Horley Town Council wishes to continue to put on record its very real concerns on the potential impacts to the road network in Horley.  HTC notes that the draft Policy EC4 (C) requires a Transport Assessment to demonstrate appropriate access of both employee and operational vehicular movements such that the proposals will not create a "severe" residual impact on the local and strategic road network. HTC queries the low benchmark Crawley Borough Council is setting for a development to not have "severe" residual impacts given that even a "moderate" residual impact on the local road network would result in an unacceptable increase in traffic within Horley and the local environs. HTC consider that a stricter benchmark should be applied not only to alleviate the potential for increased traffic on an already overstretched road network but also to encourage more sustainable modes of transport to be used.  As you may be aware the A23 is already under great pressure with increases in traffic from two major residential developments in Horley and operational vehicle movements associated with the North Gatwick Gateway warehouse site, as well as the consented |
|                     |         | Roundabout in 2022. The results from the survey work undertaken indicate that the A23 as it meets Horley has traffic flows that once they have built in the morning peak, remain busy throughout the day until they drop in volumes in the evening after the evening peak period. This is in contrast to many roads in Surrey which experience distinct peaks in the morning and   |

| Ref. No.          | Respondent                     | Policy/ | Comments   |
|-------------------|--------------------------------|---------|--|
|                   |                                | Para    |  |
|                   |                                |         | Furthermore, the policy only seeks to cover HGV movements and not employee or smaller servicing/ operational vehicles accessing the site. HTC request that, in the least, the policy is amended to restrict all vehicles (with the exception of emergency vehicles) from accessing or egressing the site to or from Horley along the Balcombe Road. It is disappointing given the sites proximity to the adjacent M23 Spur road that further investigations to provide a direct access cannot be assessed and incorporated in to the policy requirements within the Local Plan. HTC would question the current demand for warehouse and distribution units given the number of empty distribution units within the Horley area at the Gatwick Gateway site and the yet to be delivered consented proposals at the former Titan Travel site, both of which offer new commercial floorspace to the market. Albeit we do acknowledge that the intention is that Gatwick Green site will meet economic need towards the end of the plan period.  As an aside, HTC also note that the draft Policy EC4 requires an Agricultural Land Classification Statement to be provided. However, we would question why a site is being allocated for Strategic Employment use if the Council haven't considered the agricultural land quality of the site. The NPPF requires at paragraph 174 that "Planning Policies and decisions should contribute to and enhance the natural and local environment by:(b) recognising the intrinsic character and beauty of the countryside, and the wider benefits from natural capital and ecosystem services – including the economic and other benefits of the best and most versatile agricultural land, and of trees and woodland". Given the Government's Food Security strategy HTC would expect that the quality of agricultural land be considered before it is allocated for alternative uses. To conclude, HTC strongly supports the draft policy requirement for an outline planning masterplan approach to the site which includes both phasing and the programming of infrastructure |
|                   |                                |         | Suggested Modifications:   |
| Horshan           | n District Co                  | uncil   | ·  |
| REP/033<br>(2023) | Horsham<br>District<br>Council | CL4     | Strategic Policy CL4: Compact Development – Layout, Scale and Appearance We support this policy in principle, but consider it is not justified as stands. We welcome that the policy sets out minimum densities that are higher than previously used. This is an important step in ensuring no stone is unturned in seeking to maximise meeting identified housing needs in Crawley. We note that Reasoned Justification paragraph 4.43 states: "Policy CL4 establishes a minimum density expectation for the borough of at least 45 dwellings per hectare. This has been reached through an assessment of the town's existing density levels, considering good practice within the borough and through seeking to achieve a challenging but generally appropriate minimum level in order to maximise effective use of land without creating significant harm to amenity and character."  In our comments submitted to the previous Regulation 19 Plan (Jun 2021), we noted that the forthcoming Densification Study would be likely critical in addressing our concerns with regards making optimal use of development land in Crawley and provide justification for the density ranges in Policy CL4. We are pleased to see that such a study has been completed and consider that the Compact Residential Development Study (May 2023) presents a very comprehensive theoretical analysis of good practice in higher density design, with particular focus on high accessibility corridors.   |

| Ref. No.          | Respondent                     | Policy/<br>Para | Comments  |
|-------------------|--------------------------------|-----------------|---|
|                   |                                |                 | However, we have struggled to find explanation within the study for the density ranges in the policy (i.e. minimum 200dpa for high density, 60-200dpa for moderate density, and 45dpa elsewhere). We have also been unable to identify any methodology for determining appropriate density ranges for specific character areas (for example differentiating between town centre predominance of apartment blocks, Victorian terrace neighbourhoods, post-war municipal housing, etc). Such analysis should have provided benchmarks against which to assess individual sites (without a live planning permission) to feed into the SHLAA (which should seek the highest workable number of homes for the site), and in turn the calculation of overall urban capacity. In other words, the assessment of the town's existing density levels should be transparently presented and related to the density thresholds in Policy CL4.  |
|                   |                                |                 | Suggested Modifications:  Change sought: Further update to the evidence base document is sought to provide a spatial analysis of what density ranges are appropriate in given contexts. This should transparently present the assessment of the town's existing density levels and demonstrate the density ranges / minima to be sufficiently challenging by way of maximising use of development land.   |
| REP/033<br>(2023) | Horsham<br>District<br>Council | DD1             | Strategic Policy DD1: Normal Requirements of All New Development We support this policy which is clear in its encouragement of efficient use of land as part of good design.  Suggested Modifications:  |
|                   | Council                        |                 | Suggested Modifications.  |
| REP/033<br>(2023) | Horsham<br>District<br>Council | EC1             | Strategic Policy EC1: Sustainable Economic Growth We support this policy in principle but believe that its effectiveness could be improved We note that the focus of new land allocations is to provide industrial units at Gatwick Green, whereas mixed business growth will be supported at Manor Royal and at existing employment sites. This is likely to complement Horsham's employment strategy which supports smaller business spaces and start-ups. We envisage that the two authorities will continue to work closely to ensure appropriate economic growth strategies in our respective areas as HDC may have the ability to meet some of Crawley's unmet needs as we have a surplus of economic land supply.  Notwithstanding the above, we do have concerns with the final sentence of paragraph 9.22 that suggests that the development West of Ifield development will provide two hectares of employment land. As we express in response to other sections of the plan, no decision has been made to allocate this site in the Horsham District Local Plan. Therefore at this stage it is not possible for the Crawley Local Plan to set out how much employment land may be included within any potential allocation. We therefore request that in order for the plan to be effective, the following change is made:  Suggested Modifications:  Changes sought: We seek the removal of wording that can be interpreted as suggesting that the West of Ifield site would be allocated and that the amount of employment land has been determined. |
| REP/033<br>(2023) | Horsham<br>District<br>Council | GAT1            | Policy GAT1: Development of the Airport with a Single Runway We support this policy in principle but believe that its effectiveness could be improved. Development at Gatwick Airport important will clearly have major impacts in Crawley but also across a wider region that includes Horsham District. As such we have been working alongside CBC and other authorities, as part of the DCO process, to ensure that the impacts of airport growth are properly understood and assessed.  |

| Ref. No.          | Respondent                     | Policy/<br>Para | Comments   |
|-------------------|--------------------------------|-----------------|--|
|                   |                                |                 | We recognise and welcome wording in paragraphs 10.13 and 10.14 relating to considering the cumulative impact of numerous small developments and working with neighbouring authorities, but note that such references are not included within the policy wording. Accordingly, such wording carries less weight and therefore we suggest that similar wording be inserted in the wording of the policy itself.  Further, there are references in paragraph 10.12 to passenger numbers, including that 53 million passengers are expected to use the airport in 2023. However, the most recent updated throughput provided to by Gatwick Airport themselves suggest that 32.8 million passengers were using the airport. It may therefore be appropriate to reflect updated information in the introductory paragraph.   |
|                   |                                |                 | Suggested Modifications:  Changes sought: We seek the inclusion of references to cumulative impacts of development and to working with other authorities within the policy wording. We also advise that it may be useful to supporting text to reflect updated information on passenger numbers.   |
| REP/033<br>(2023) | Horsham<br>District<br>Council | GAT2            | Policy GAT 2: Safeguarded Land We support this policy, which sets out a clear basis for determining applications within this area. This is consistent with the approach taken by HDC.  Suggested Modifications:  |
| REP/033<br>(2023) | Horsham<br>District<br>Council | GAT3            | Policy GAT3: Gatwick Airport Related Parking We support this policy, which seeks to limit new or replacement airport parking to within the airport boundary. This is consistent with the approach taken jointly thus far by Horsham District and Crawley Borough Councils.  Suggested Modifications:   |
| REP/033<br>(2023) | Horsham<br>District<br>Council | TC3             | Strategic Policy TC3: Development Sites within the Town Centre Boundary We support this policy in principle, and particularly welcome the increase in the target for residential net completions from 499 to 1,500 on the Town Centre Opportunity Sites. However, we consider it is not justified as stands.  Our reading of the SHLAA proformas suggests that assessments of net site capacities have in many cases been based on history of planning applications, pre-applications or masterplans. This is not unreasonable, particularly taking account of the need for a proportionate evidence base. However, given the context where the Local Plan is proposing to provide well below assessed housing needs, it is not clear from the assessments whether there are other opportunities to maximise site capacities and if so how they have been explored. This may be picked up in other evidence base documents –for example this may have been considered as part of the viability assessment work or as part of the assessment of alternatives as part of the SA/SEA process.  We also note that the reasoned justification (paragraph 11.24) advises that the retail capacity figures are considered to provide a sufficiently precautionary forecast of retail capacity for the Local Plan period to 2040. This might suggest that a greater proportion of residential units is achievable in the town centre, albeit balanced with the need to keep the town centre 'alive'.  Suggested Modifications: |

| Ref. No.          | Respondent                     | Policy/<br>Para                           | Comments  |
|-------------------|--------------------------------|---|---|
|                   |                                |   | Change sought: The SHLAA assessment documentation should provide further explanation regarding any assumptions or other evidence base documents used to ensure that the assessments are clear as to why the residential capacities are considered optimal and cannot be pushed up further, together with clarification on how alternative mixes of use and/or densities have been considered. It is considered this additional information would help ensure that the overall number of dwellings proposed is clearly justified and demonstrate there is a maximum contribution that has been made in reducing unmet housing need within the wider HMA.   |
| REP/033<br>(2023) | Horsham<br>District<br>Council | Urban Extensions "At Crawley" 12.20-12.23 | Urban Extensions: 'At Crawley' Whilst HDC is considering development to the west of Ifield through its Local Plan review, we wish to make clear that at this stage no formal decision has been made on the proposed allocation of the land in its Local Plan. Following the recent elections, HDC will be reviewing all development proposals which have been submitted to ensure that the local plan reflects the aspirations of the new administration.  We recognise that CBC will take a strong interest in potential development on or near its boundary as development in such areas may have cross-boundary impacts. Because of this, and building upon our strong history of successful joint working, we have been in constant discussions on a range of matters to understand Crawley's needs and viewpoints when considering these proposals to date, and very much welcome and support this process. This will be set out in updated statements of common ground which are in the process of being finalised. Further, CBC has also been part of ongoing discussions as part of the Planning Performance Agreement with Homes England in relation to development proposals to the west of Ifield that are being considered as part of the Horsham District Local Plan Review.  We have commented on previous versions of this section of the plan and our position remains the same. Paragraphs 12.17 to 12.23 collectively set out a very detailed narrative on landscape character within the setting of Crawley. This section replaces draft Policy H3g that was included in a previous Regulation 19 version of the Plan and includes a 'shadow' policy framework that seeks to influence land use on areas outside CBC's administrative area. Given such land lies outside of the administrative area of CBC, the paragraphs and 'shadow' policy are ineffective. It is for the Horsham District Local Plan to set the policy parameters in such areas. We continue to consider that this whole suite of paragraphs is not effective and we firmly request that our previously made comments are fully taken |

| Ref. No.          | Respondent                     | Policy/<br>Para | Comments   |
|-------------------|--------------------------------|-----------------|--|
|                   |                                |                 | Further to the above, the paragraphs do not reflect the current context for plan-making within Horsham in light of the impact on future housing delivery of water neutrality. Though the housing requirement in the existing Horsham District Planning Framework (adopted 2015) was increased by 150 homes per year to help address unmet need in Crawley, CBC has been made aware that HDC is highly unlikely to be in a position to meet its own housing needs going forward, let alone meet the needs of other authorities. This is mainly due to issues relating to the ongoing need to ensure water neutrality in new development. Reference should be made in this respect to our recent letter to you dated 19 April 2023. Given this, CBC should not expect that HDC will be able to contribute to meeting unmet needs in the short to medium term.  Suggested Modifications:  |
| REP/033<br>(2023) | Horsham<br>District<br>Council | H1              | Strategic Policy H1: Housing Provision We support aspects of this policy, in particular references that all reasonable opportunities will be considered to develop on brownfield sites and surplus green space and to capitalise on town centre living. However, we consider that the policy is not completely justified as it stands. As we have expressed previously, we recognise that Crawley Borough is highly constrained for the reasons set out in the Local Plan, and accordingly that the Council will be unable to fully address housing needs within its administrative area. It was the expectation that density work was being undertaken with the view to optimising the amount of housing that could be delivered on proposed housing sites, potentially increasing the amount of housing that the Local Plan would identify as coming forward within the borough and thereby reducing the identified level of unmet needs. Whilst there have been some increases in homes proposed on some allocated sites, it is not clear how these increases directly relate to the Compact Residential Development Study. We have further identified issues with the effectiveness of this work in response to policies CL4 and H2. Similarly, as we also express in response to policy H3a, we are not clear as to why there appears to have been no work undertaken to examine the potential that estate regeneration projects could make to assist in meeting unmet needs within Crawley Borough.  We are supportive of the further increase of the windfall allowance to 100 dwellings per annum, as expressed in paragraphs 12.15 and 12.16 and agree that your evidence base shows that this is a realistic figure to include within your Local Plan. As we have set out in our comments above in relation to paragraph 12.17 to 12.23, HDC is unlikely to be able to assist in addressing Crawley's unmet housing needs. In this context, we do not think the final paragraph of the policy wording is, in its current form, justified nor do we think that paragraph 12.39 recognises the position that HDC finds |

| Ref. No.          | Respondent                     | Policy/<br>Para | Comments   |  |  |
|-------------------|--------------------------------|-----------------|--|--|--|
|                   |                                |                 | Whilst we are pleased that recognition of the assistance provided to CBC in the existing Local Plan (Horsham District Planning Framework) is included within paragraph 12.39, we think the final sentence should be clear that it is unlikely that HDC will be able to assist in addressing unmet needs in this Local Plan cycle.  |  |  |
| REP/033<br>(2023) | Horsham<br>District<br>Council | H2              | Strategic Policy H2: Key Housing Sites We support this policy in principle, but consider it is not completely justified as stands. As set out in our comments to earlier policies (and in particular Policy H1), further evidence is required to transparently demonstrate that site capacities have been optimised, thereby justifying the overall number of dwellings proposed. The following paragraphs elaborate on why this view has been reached.  It is unclear as stands as to why the Compact Residential Development Study (CRDS) only provides more detailed analysis of one sample site (site 16) by way of supporting the SHLAA assessments (the table following paragraph 6.12).  Moreover, the method of analysis does clearly relate to the assessed 'net dwellings total' (or net site capacity) presented in the SHLAA. Our reading of the SHLAA proformas instead suggests that assessments of net site capacities have in many cases been based on history of planning applications, pre-applications or masterplans. This is not unreasonable, but in a context where the Local Plan is proposing to provide well below assessed need, it is not clear from the assessments whether there are other opportunities to maximise site capacities and if so how they have been explored. This is necessary to be clear why the assessed capacities are considered optimal and cannot be pushed up further.  We acknowledge and support that some proposed allocations have been reassessed as having a higher site capacity than before and this is welcomed. Totals have generally been revised arithmetically to meet the bottom of the density range in Policy CL4. However, we would question why the bottom of the range appears to have been assumed, rather than the CRDS recommendation triggering a re-evaluation of opportunities to increase the number of homes above the Policy CL4 minimum requirement. |  |  |
|                   |                                |                 | Suggested Modifications:  Change sought: Where net site capacities have been changed to meet the bottom end of the relevant density range, the SHLAA assessment proformas should explain how the site evaluation has arrived at the capacity estimate. This should consider whether a greater number than the minimum within the relevant density range may be achievable, and if not, explain why a higher number is not feasible. Such further work may increase some housing site capacities which may in turn reduce unmet housing need within the wider HMA.  |  |  |
| REP/033<br>(2023) | Horsham<br>District<br>Council | НЗа             | Strategic Policy H3a: Estate Regeneration We support this policy in principle, but consider it is not justified as it stands and that its effectiveness could be improved. Given the pressing need for housing in the area and unmet housing need, it is considered imperative that estate regeneration opportunities are explored as this is a potential source of additional housing supply that is, to a great extent, within the control of CBC. We had previously commented on the policy in both 2020 and 2021 and suggested that this could be done as part of the density work that was being undertaken (and is now published). However, it does not appear that estate regeneration opportunities formed part of this work nor, given the wording of paragraph 12.67, that any such exploration has taken place or is currently planned.   |  |  |
|                   |                                |                 | Suggested Modifications:   |  |  |

| Ref. No.          | Respondent                     | Policy/<br>Para | Comments   |  |
|-------------------|--------------------------------|-----------------|--|--|
|                   |                                |                 | Change sought: We request that paragraph 12.67 is more positive in its wording and sets out a commitment for CBC to explore estate regeneration opportunities. Given the high level of unmet needs identified we feel that 'no stone should be left unturned' in exploring what can be done to reduce this disparity, as such we would suggest that this work is undertaken as soon as is possible.  |  |
| REP/033<br>(2023) | Horsham<br>District<br>Council | H3b             | Strategic Policy H3b: Densification, Infill Opportunities and Small Sites We support this policy which is clear in its encouragement of efficient use of land in a number of ways.  Suggested Modifications:   |  |
| REP/033<br>(2023) | Horsham<br>District<br>Council | Н3с             | Strategic Policy H3c: Town Centre Sites We support this policy. It is considered that there may be further opportunities for the town centre area and mixed-use developments to provide more housing to help meet the unmet need in Crawley, as set out in our comments to other policies within the plan.  Suggested Modifications:   |  |
| REP/033<br>(2023) | Horsham<br>District<br>Council | H3d             | Strategic Policy H3d: Upward Extensions We support this policy which encourages efficient use of land through building upwards.  Suggested Modifications:  |  |
| REP/033<br>(2023) | Horsham<br>District<br>Council | H3f             | Strategic Policy H3f: Open Spaces We support this policy which strikes an appropriate balance between protecting and enhancing valued open spaces whilst taking a pragmatic approach to allowing some housing development in certain circumstances.  Suggested Modifications:  |  |
| REP/033<br>(2023) | Horsham<br>District<br>Council | H8              | Policy H8: Gypsy, Traveller and Travelling Showpeople Sites We support this policy in principle but consider that its effectiveness could be improved to reflect that need may arise across the housing market area, rather than just within Crawley Borough, which would justify the release of the site. Though the Horsham Local Plan is still emerging and an updated assessment of the need for pitches and plots is yet to be finalised, our emerging evidence suggests that it is unlikely that HDC will be in a position where we can identify how all of our needs for gypsy and traveller provision could be met. If such a circumstance were to arise, we would seek assistance from yourselves as we share a common housing market area, to meet any unmet needs. We will endeavour to provide clarity on this point as soon as we are in a position to do so.  Suggested Modifications:  Change sought: It is considered that the words 'in Crawley' should be removed from the policy to reflect that need may arise elsewhere. Consequential changes to the reasoned justification should also be made for the same reason. |  |
| REP/033           |                                | SDC4            | Policy SDC4: Water Neutrality We strongly support this policy.   |  |

| Ref. No.          | Respondent                     | Policy/<br>Para | Comments  |
|-------------------|--------------------------------|-----------------|---|
|                   | Horsham<br>District<br>Council |                 | The policy recognises the importance of water neutrality across the Sussex North Water Resource Zone (WRZ) and sets out a policy framework to ensure that new development will comply with water neutrality requirements. The policy is based on joint evidence base prepared with HDC, Chichester District Council and other partners. It has been endorsed by Natural England and refers to a joint local authority-led offsetting scheme which is being proactively progressed. It is intended that the same policy wording will be included in the HDC Local Plan and already features in the Chichester District Regulation 19 version of their Local Plan. It is considered imperative that a consistent policy approach across the WRZ be applied as it is the most effective way to deal with water neutrality in a way which can maximise growth and investment within the respective LPA's and takes forward the recommendations of the joint evidence base.  We do not seek wording changes to the policy but wish to be advised of any proposed changes to the policy wording that may emerge through the examination process to ensure that a consistent approach is maintained.  Suggested Modifications: |
| REP/033<br>(2023) | Horsham<br>District<br>Council | ST4             | Strategic Policy ST4: Safeguarding of a Search Corridor for a Crawley Western Multi-Modal Transport Link We support this policy subject to the following comment:  The corridor for new multi-modal corridor will need to be agreed jointly with HDC as most of any route would be within the administrative area of Horsham. Any area of safeguarding should not prejudice this potential. It is noted that this is recognised in the supporting text. We are also pleased to have been given opportunity to work collaboratively with CBC on consultancy-led work to better understand options for a safeguarded corridor in light of constraints and potential impacts. We confirm this work will inform our own consideration of safeguarding a corridor.  Suggested Modifications:   |
| NAL COM           | District C                     | S 11            |   |
| REP/066<br>(2023) | Mid Sussex District Council    | SD3             | Crawley Local Plan 2024 – 2040 – Submission version (June 2023)  Mid Sussex welcomes the opportunity to comment on the submission Crawley Local Plan (the Plan) and our detailed comments build on our earlier response to the Regulation 18 draft of the Local Plan and those made in March 2020 in relation to the first regulation 19 consultation and the second in June 2021. It is noted that comments made to previous consultations do not need to be repeated and all Regulation 19 representations will be submitted in full to the Secretary of State for the Examination. For ease, a copy of our responses made in March 2020 and June 2021 is attached.  In a letter dated 14 April 2023 to Mid Sussex DC, Crawley BC also sought confirmation of the role Mid Sussex can make in assisting Crawley to address unmet housing needs and specific communities housing needs. Mid Sussex District Council's response to this request is also set out in this letter.  Local Plan Comments  Mid Sussex has reviewed Crawley's Plan and accompanying evidence that has been prepared to support the Plan.  Strategic Policy SD3: North Crawley Area Action Plan (now deleted)                                  |

| Ref. No.          | Respondent                        | Policy/<br>Para | Comments   |
|-------------------|-----------------------------------|-----------------|--|
|                   |                                   |                 | Mid Sussex is disappointed that this policy has been deleted and therefore that an opportunity to review the future growth and operational needs of the airport alongside other development needs of Crawley, including economic growth and housing, to enable efficient use of land within Crawley is no longer included.  Our previous comments made in March 2020 and June 2021 remain relevant.  Suggested Modifications:  |
| REP/066<br>(2023) | Mid Sussex<br>District<br>Council | CL3             | Policy CL3 – Movement Patterns, Layout and Sustainable Urban Design This policy was part of CL4 in the 2020 version, previous comments made in March 2020 and June 2021 remain relevant.  Suggested Modifications:   |
| REP/066<br>(2023) | Mid Sussex<br>District<br>Council | CL4             | Policy CL4 – Compact Development – Layout, Scale and Appearance This policy was part of CL5 in the 2020 version, previous comments made in March 2020 and June 2021 remain relevant. Mid Sussex supports this policy in principle as it seeks to make more efficient use of land. The Council notes that the policy has been amended to support the requirement for higher density outside locations identified in (i) and (ii), but considers that the Policy would be more effective if the 'appropriate levels of accessibility to enhance public transport services' are defined.  Suggested Modifications: Changes required: An explanation of how 'appropriate levels of accessibility to enhance public transport services' will be defined is also required.   |
| REP/066<br>(2023) | Mid Sussex<br>District<br>Council | CL8             | Policy CL8: Development Outside the Built–up Area Response from January 2020 continues to apply.  Suggested Modifications:   |
| REP/066<br>(2023) | Mid Sussex<br>District<br>Council | EC4             | Policy EC4: Strategic Employment Location In previous consultation responses, Mid Sussex raised concerns about the impact of this proposed allocation on the highway network. In June 2021, it was suggested that engagement with Mid Sussex would be helpful to enable a better understanding of the potential impacts however this has not been forthcoming. It is noted that there has been an amendment to the policy, with the addition of Criterion (d) which seeks to restrict movement of HGV from the north, which means that access will be from the south with the potential to further exacerbate issues on the local road network in Mid Sussex as set out above.  Therefore, the Council considers that the Policy requires further justification.  Suggested Modifications:  Changes required: Further evidence is required to demonstrate that the policy is justified by highways evidence. The Council is not satisfied that the cross-boundary impacts of the policy in Mid Sussex are fully supported by the transport evidence.  Following an assessment of the impact of this proposed allocation the policy should be amended to make explicit any mitigation measures required to alleviate highways impacts in Mid Sussex District. |

| Ref. No. | Respondent          | Policy/<br>Para          | Comments  |  |
|----------|---------------------|--------------------------|---|--|
| REP/066  | Mid Sussex          | Urban                    | Urban Extensions: 'At Crawley' (Paragraph 12.17 – 12.23)  |  |
| (2023)   | District            | Extensions:              | Response from June 2021 continues to apply.   |  |
| , ,      | Council             | "At Crawley)             | Suggested Modifications:  |  |
|          |                     | Para 12.17 –             |   |  |
|          |                     | 12.23                    |   |  |
| REP/066  | Mid Sussex          | Housing                  | Housing Supply and Unmet Need   |  |
| (2023)   | District<br>Council | Supply and<br>Unmet need | There has been a long-standing and ongoing engagement between the Northern West Sussex Housing Market Area (NWS HMA) authorities (Crawley, Horsham and Mid Sussex), and therefore the position in relation to Crawley's housing need and supply is understood.  |  |
|          |                     |                          | The three authorities have agreed that housing supply is a strategic cross-boundary issue and consequently have worked effectively to understand and assess options for maximising housing supply to meet local needs within the HMA. This approach is set out in the Housing Statement of Common Ground which is being finalised by the three authorities and which will capture the agreements between the NWS HMA authorities on principles such as the HMA boundary, housing need, site selection processes and considerations for housing supply.  |  |
|          |                     |                          | Mid Sussex District Council notes that the Crawley Submission Local Plan updates the unmet need position, such that the current calculation shows an unmet need of 7,050 dwellings over the plan period 2024 - 2040, and that Crawley Borough Council has formally requested assistance to meeting the unmet need.  |  |
|          |                     |                          | The adopted Mid Sussex District Plan (policy DP5: Planning to Meet Future Housing Need) demonstrates that MSDC is committed to working with neighbouring Councils on an ongoing basis to address housing needs across the HMA based on the evidence. The adopted District Plan includes a contribution of 1,500 dwellings to meet the unmet need arising in the HMA which, alongside the contribution made by Horsham District Council, ensured that the HMA housing need could be met in full. The Council remains committed to working jointly and proactively on this matter and the forthcoming Housing Statement of Common Ground will demonstrate this commitment across the HMA.  As you are aware, Mid Sussex District Council published a draft District Plan (Regulation 18) for consultation in November 2022. |  |
|          |                     |                          | In respect to the ongoing engagement with Councils in the NWSHMA ahead of publishing its Regulation 18 draft, Mid Sussex District Council:  • shared the draft Site Selection Methodology and invited comments before publication;  |  |
|          |                     |                          | held briefings for NWSHMA Councils to share the initial outcomes of the Site Selection process, which included:     o examples of sites that performed well against the Site Selection criteria and would therefore have potential allocation, and those that have been rejected due to constraints and deliverability issues     o outcomes from the evidence base, particularly Transport and Air Quality modelling   |  |
|          |                     |                          | • commissioned an Urban Capacity Study, by external consultants, with an objective to maximise brownfield development in urban areas to seek to increase supply from this source.   |  |
|          |                     |                          | The Regulation 18 draft District Plan established a housing need of 20,142 for Mid Sussex. As a result of the evidenced outcomes from the Site Selection process and findings from the evidence base, the draft District Plan proposed a total supply of 20,444. Therefore, the draft District Plan demonstrated an over-supply of 302 dwellings.   |  |

| Ref. No.          | Respondent                        | Policy/<br>Para                      | Comments   |  |  |
|-------------------|-----------------------------------|--------------------------------------|--|--|--|
|                   |                                   |                                      | The Council is reviewing the responses from all parties during Regulation 18 consultation. This includes assessment of comments received from those promoting sites omitted from the Regulation 18 plan, and new sites submitted during the consultation. This work is ongoing and the potential housing supply in the Regulation 19 Plan will be subject to completion of this work and detailed testing through the evidence base. As such, the Council is currently not in a position to confirm the total deliverable housing in the District and therefore the amount of housing it may be able to provide to meet unmet need. This Council will continue to positively engage with Crawley Borough Council as the review of the District Plan progresses, in line with the agreed principles and mechanisms outlined in the NWS Statement of Common Ground, forthcoming Housing Statement of Common Ground and other relevant cross-authority groupings.  Suggested Modifications:   |  |  |
| REP/066<br>(2023) | Mid Sussex<br>District<br>Council | H3d                                  | Policy H3d: Upward Extensions Response from January 2020 continues to apply.  Suggested Modifications:   |  |  |
| REP/066<br>(2023) | Mid Sussex<br>District<br>Council | Habitats<br>Regulation<br>Assessment | Habitat Regulation Assessment: It is noted that a Habitat Regulation Assessment has now been prepared to support the Regulation 19 Plan which addresses this Council's concerns raised in June 2021. Mid Sussex has no further comments on the HRA.  Suggested Modifications:  |  |  |
| Nationa           | l Highways                        |                                      |  |  |  |
| REP/011<br>(2023) | National<br>Highways              | Soundness                            | Thank you for your formal notification email of 10 May 2023 inviting National Highways (NH) to comment on the Crawley Borough Local Plan 2024-2040: Regulation 19 Consultation, as part of the consultation process, seeking a response no later than 17.00 on 20th June 2023.  We have read the Local Plan Representation Guidance. We understand that we do not need to repeat comments made on a previous Regulation 19 consultation.  We appreciate that the focus of this consultation is on <b>legal compliance</b> and the <b>soundness of the Local Plan</b> as judged against the soundness tests in the National Planning Policy Framework (NPPF) (July 2021) para.35. We have structured our response accordingly. <b>Policy Context</b> NH is responsible for the Strategic Road Network (SRN), with our focus being on its safety, reliability and operational efficiency. Unacceptable impacts on the SRN must be avoided. Furthermore, in accordance with national policy, NH expects the plan-making process to explore all options to reduce a reliance on the SRN for local journeys including a reduction in the need to travel and integrating land use considerations with the need to maximise opportunities for walking, wheeling, cycling, public transport and shared travel. |  |  |

| Ref. No. | Respondent | Policy/<br>Para | Comments  |
|----------|------------|-----------------|---|
|          |            |                 | The policy of the Secretary of State for Transport in relation to the SRN is Circular 1/2022: Strategic road network and the  |
|          |            |                 | <b>delivery of sustainable development</b> . In responding to this consultation, NH has taken Circular 1/2022 ("1/22") as relevant national policy alongside the NPPF.  |
|          |            |                 | The remainder of this response is split into three tables:  |
|          |            |                 | 1. <b>Table 1: Legal Compliance</b> – This is focused on how Crawley Borough Council has engaged with NH during the planmaking process on strategic transport matters relating to the SRN.  |
|          |            |                 | 2. <b>Table 2: Soundness Tests</b> – This is focused on the soundness tests and how plan-making has considered and responded to transport-related matters that are likely to impact on the SRN, as well as compliance with national policy on transport matters, in particular national policy on the SRN (Circular 1/2022).  |
|          |            |                 | 3. <b>Table 3: Detailed Representations</b> – These are focused on detailed comments on individual policies relating to strategic transport matters that are likely to impact on the SRN. In some cases, they highlight how the robustness of the policies could be improved through some minor modifications.  |
|          |            |                 | We would like to thank Crawley Borough Council for their positive engagement with NH during the preparation of the Local Plan. We have valued the opportunities to review and comment on earlier stages and pieces of transport evidence. We recognise that Circular 1/2022 was published by the Department for Transport at a relatively late stage in the plan-making process (December 2022). However, it is important to appreciate that this does represent national policy in respect of the SRN. The Local Plan, in many respects, does address key principles of sustainable development in the Circular and we are happy to work with you to ensure the Plan positively responds to the government's expectations. |
|          |            |                 | A summary of NH's key points concludes the response.  |

| Ref. No. | Respondent | Policy/<br>Para | Comments                                 |  |  |
|----------|------------|-----------------|--|--|--|
|          |            |                 | prior to submission of certain policies. |  | ness issues that NH would wish to work with the Council on to resolve, ideally iments highlighting minor modifications that would strengthen the robustness  |
|          |            |                 | NH Rep. No.                              | Soundness Test   | NH response  |
|          |            |                 | NH002                                    | Positively prepared: unmet housing need and consequences for SRN | It is understood that the spatial strategy in the Local Plan would address 42% of the assessed housing need. This means that the level of unmet need which the Local Plan is not responding to is 58%, which equates to 7,050 residential units.  NH welcome the continual positive engagement with neighbouring authorities about addressing the identified unmet need through their plan-making processes. However, this is clearly at a very early stage and there is little evidence of tangible progress on this matter.  This concerns NH because the level of unmet need is significant and without provisions being made for addressing this across the wider housing market area, it is not possible to assess if potential options (allocations in neighbouring emerging Local Plans) could lead to unacceptable impacts on the safety, reliability and operational efficiency of the SRN (M23 and A23).  In the absence of a clear worked-up strategy, and given the significance of the unmet need, NH does not believe the Local Plan has effectively satisfied, to date, the positively prepared soundness test. |

| Ref. No. | Respondent | Policy/<br>Para | Comments    |  |  |
|----------|------------|-----------------|-------------|--|--|
|          |            |                 | NH Rep. No. | Soundness Test   | NH response  |
|          |            |                 | NH003       | Justified: Transport evidence and consequences for the SRN | NH recognise and appreciate the ongoing engagement on the preparation of the Crawley Transport Study (CTS).  NH have noted that there is a misalignment between the forecast year in the CTS (2035) and the time horizon for the Local Plan (2040). This is a difference of five years.  This may/may not be significant, but it would be unreasonable to assume, in the absence of updated evidence, that there would not be significant implications for/unacceptable impacts on the safety, reliability and operational efficiency of the SRN (M23 and A23).  According to the housing trajectory, 500 new homes are projected to be delivered during the last five years of the plan period. The source of this supply is windfalls. Given that this at the end of the plan period, this may be a conservative estimative of delivery because prior to this point at least one Local Plan review would have been completed and additional sites are likely to be allocated for this period. Furthermore, there may be significant windfall sites coming forward during these last five years which are not possible to rule out at this stage.  Given this misalignment, NH does not believe that the Local Plan has effectively satisfied the justified test because the key piece of transport evidence is not sufficiently proportionate.  NH wishes to work with the Council on what needs to be done to update the transport assessment so that it aligns with the time horizon of the Local Plan. We understand that further work is being considered in relation to the transport impacts of the Local Plan, which is welcomed. |

| Ref. No. | Respondent | Policy/<br>Para | Comments    |   |  |
|----------|------------|-----------------|-------------|---|--|
|          |            |                 | NH Rep. No. | Soundness Test  | NH response  |
|          |            |                 | NH Rep. No. | Justified: Infrastructure Plan and consequences for the SRN | This work is needed to understand fully the infrastructure implications of the development strategy and whether or not unacceptable impacts on the safety, reliability and operation efficiency of the SRN will arise. NH would prefer this work to be completed to our satisfaction prior to the submission of the Local Plan, in case the outputs trigger a need to review our position on the soundness of the Local Plan. This process needs to be captured in the Statement of Common Ground.  Allied to the CTS is the Infrastructure Plan (IP) (May 2023). While it is helpful to identify the range of transport infrastructure that is needed to support the development strategy in the Local Plan, the IP lacks details. There is no detailed phasing of highway mitigation schemes; it simply states " Most highway mitigation schemes critical to the Local Plan are expected to be implemented by 2035 provided that the envisaged buildout is achieved".  As presented, it is not possible to understand the expected commencement and completion dates of these schemes, particularly those relating to the SRN, and how these relate to the housing and economic development trajectories. For the benefit of plan users, it would be helpful to clearly understand what the projects are, how much they will cost, who will be the lead delivery agency and when will they be phased alongside the housing and economic development. Some of |
|          |            |                 |             |   | economic development trajectories. For the benefit of plan users, it would be helpful to clearly understand what the projects are, how much they will cost, who will be the lead delivery agency and when will they  |

| Ref. No. | Respondent | Policy/<br>Para | Comments    |  |   |
|----------|------------|-----------------|-------------|--|---|
|          |            |                 | NH Rep. No. | Soundness Test                           | NH response   |
|          |            |                 |             |  | However, there are no details of when the mitigations would be required     |
|          |            |                 |             |  | during the plan period and how this would relate to the housing and         |
|          |            |                 |             |  | economic development trajectories. This is needed to provide                |
|          |            |                 |             |  | confidence that the overall development strategy is deliverable, and to     |
|          |            |                 |             |  | facilitate 'monitor and manage' so that the Council and NH can keep         |
|          |            |                 |             |  | track with delivery of the vision for developments.                         |
|          |            |                 |             |  | 'Monitor and manage' is a key element of national policy in respect of      |
|          |            |                 |             |  | the SRN (Circular 1/2022, para.15). It is necessary for ensuring that       |
|          |            |                 |             |  | vision-led developments are delivered by providing a mechanism for          |
|          |            |                 |             |  | determining if interventions are needed to achieve the outcomes             |
|          |            |                 |             |  | communities want. The government expects transport planning to move         |
|          |            |                 |             |  | away from the 'predict and provide' model.                                  |
|          |            |                 |             |  | Given the lack of details, NH does not believe that the Local Plan has      |
|          |            |                 |             |  | effectively satisfied the justified test because the IP is not sufficiently |
|          |            |                 |             |  | proportionate.  |
|          |            |                 |             |  | As highlighted above in rep. NH003, NH wishes to work with the Council      |
|          |            |                 |             |  | on what needs to be included so that is possible to clearly understand      |
|          |            |                 |             |  | the impacts on the SRN.   |
|          |            |                 | NH005       | Effective: Potential strategic transport | The previously expressed concerns about the level of unmet need and         |
|          |            |                 |             | matters and consequences for the SRN     | the disproportionate evidence on transport matters (CTC and IP) means       |
|          |            |                 |             |  | that NH question whether the Local Plan has satisfied the effective         |
|          |            |                 |             |  | soundness test.   |
|          |            |                 |             |  | The misalignment between the CTS and the time horizon for the Local         |
|          |            |                 |             |  | Plan and the lack of details in the IP on the phasing of infrastructure     |

| Ref. No. | Respondent | Policy/<br>Para | Comments    |  |   |
|----------|------------|-----------------|-------------|--|---|
|          |            |                 | NH Rep. No. | Soundness Test   | NH response   |
|          |            |                 |             |  | alongside the housing and economic development trajectories cast doubts over whether the spatial strategy is deliverable over the plan period. It certainly makes it challenging for NH to assess if the spatial strategy would result in unacceptable impacts on the safety, reliability and operation efficiency of the SRN.  The absence of details on how the significant amount of unmet housing need will be addressed across the wider housing market area in neighbouring authorities means that it is not possible to conclude that this and related cross-boundary strategic matters such as transport and impacts on the SRN have been effectively dealt with.  As noted above, NH wishes to work with the Council to address these concerns so that it is possible to fully understand the impacts of the spatial strategy on the safety, reliability and operational efficiency of the |
|          |            |                 | NH006       | Consistent with national policy:   | SRN. As highlighted at the beginning of this letter, DfT Circular 1/2022  |
|          |            |                 |             | Department for Transport (DfT) Circular 1/2022: Strategic Road Network and the delivery of sustainable development | represents national policy in relation to the SRN (see para.8 of the circular), alongside the NPPF. This was published in December 2022. This represents a significant change in the approach to delivering sustainable development, particularly in respect of transport planning. One of the principal drivers for this change is the need to achieve legally binding net-zero carbon targets by 2050.  The government expects transport planning for developments to move away from the traditional model of 'predict and provide' to planning that sets an outcome communities want to achieve and provides the   |

| Ref. No. | Respondent | Policy/<br>Para | Comments    |                |   |
|----------|------------|-----------------|-------------|----------------|---|
| Ref. No. | Respondent | -               | NH Rep. No. | Soundness Test | NH response  sustainable transport solutions to deliver those outcomes (vision-led approaches including 'vision and validate,' 'decide and provide' or 'monitor and manage').  NH is mindful that Circular 1/22 is not referenced in the Local Plan.  NH welcome 'Crawley: A Vision' at the beginning of the Local Plan. NH would like to see greater emphasis in this Vision on reducing the need to travel, especially by car, thereby reducing the reliance on the SRN for local journeys.  As well as an overall vision for Crawley in 2040, the setting of a vision needs to be a requirement for the development sites, at least for the key housing sites. The vision should clearly set out an outcome communities want to achieve. It should be focused on reducing car dependency and the overall need to travel and stress the need to maximise opportunities for active travel and public transport. In order to capture and deliver this, masterplans should be required in the relevant policies addressing matters including layout and design to support sustainable development which reduces the need to travel. NH expects this process to reduce a reliance on the SRN for local journeys. The SRN should not be relied upon for the transport accessibility of site allocations except where this relates to roadside facilities or SRN-dependent sectors (such as logistics and manufacturing). |
|          |            |                 |             |                | While the Local Plan does not directly reference and address the expectations of Circular 1/2022, that is not to say that the Plan is silent on the principles of sustainable development and sustainable transport   |

| Ref. No. | Respondent | Policy/<br>Para | Comments              |   |   |
|----------|------------|-----------------|-----------------------|---|---|
|          |            |                 | NH Rep. No.           | Soundness Test                            | NH response   |
|          |            |                 |                       |   | within the Circular. For example, Policy ST1 prioritises the needs of   |
|          |            |                 |                       |   | pedestrians, cyclists and users of public transport over ease of access   |
|          |            |                 |                       |   | by the motorist. This is welcomed by NH.  |
|          |            |                 |                       |   | To help NH's understanding of how far the Local Plan positively   |
|          |            |                 |                       |   | responds to the expectations of Circular 1/2022, it is suggested that a   |
|          |            |                 |                       |   | checklist is prepared, setting out the requirements in the Circular and   |
|          |            |                 |                       |   | signposting to the relevant section of the Local Plan in terms of a response. NH is willing to assist the Council with this work.   |
|          |            |                 |                       |   | It is considered by NH that this additional piece of work is needed, prior  |
|          |            |                 |                       |   | to submission of the Plan, so that a clear assessment can be made of  |
|          |            |                 |                       |   | whether the Local Plan is sufficiently consistent with Circular 1/2022. At  |
|          |            |                 |                       |   | present, NH is unable to conclude that the Local Plan is consistent with  |
|          |            |                 |                       |   | this national policy.   |
|          |            |                 | Suggested Mod         | difications:                              |   |
| REP/011  | National   | SD1             |                       |   | are suggestions for how the Plan and its policies could be made clearer and   |
| (2023)   | Highways   |                 | robust, to assist pla |   | are suggestions for now the relational his policies could be made dealer and  |
|          |            |                 | Table 3: Detailed     |   |   |
|          |            |                 | NH Rep. No.           | Local Plan Reference                      | NH response   |
|          |            |                 | NH007                 | Policy SD1: Presumption in Favour of      | This over-arching strategic policy needs to be strengthened by  |
|          |            |                 |                       | Sustainable Development                   | responding positively to the expectations of Circular 1/2022. For example, reference should be made to reducing the overall need to |
|          |            |                 |                       |   | travel, especially by car, through layout and design of developments.   |
|          |            |                 | Suggested Mar         | difications                               | traver, especially by car, through rayout and design of developments.   |
|          |            |                 | Suggested Mod         | anications:                               |   |
| REP/011  | National   | SD2             |                       |   | set outcomes communities want to achieve. Underpinning these visions  |
| (2023)   | Highways   |                 |                       |   | eed to travel, especially by car, and to maximise opportunities for   |
|          |            |                 |                       |   | nd well-being, as well as reducing the reliance on the SRN for local  |
|          |            |                 |                       |   | ate compliance with the expectations of Circular 1/2022.  |
|          |            |                 | Suggested Mod         | difications:                              |   |
| REP/011  | National   | IN2             | This policy shou      | ld stress the need for new infrastructu   | re to be sited at locations which are highly accessible by sustainable  |
| (2023)   | Highways   |                 | transport. At pre     | sent it only requires major facilities to | be accessible 'by a variety of means of transport', which can include the ed to travel (overall) to comply with Circular 1/2022.    |
|          |            |                 | Suggested Mod         |   | cu to haver (overall) to comply with official 1/2022.   |
|          |            |                 | Tuggested Mot         | anications.                               |   |

| Ref. No.          | Respondent           | Policy/<br>Para                                       | Comments   |
|-------------------|----------------------|---|--|
| REP/011<br>(2023) | National<br>Highways | Chapter 9:<br>Economic<br>Growth &<br>Social Mobility | NH understand that the development numbers for employment in the Transport Study Report (2022) were derived in 2020. The numbers in the submission version of the Plan appear similar in terms of additional employment floorspace. However, NH are unable to confirm that the allocations and windfalls are the same or similar between the current Local Plan and the Transport Study Report. It is unclear whether the amount of consented and non-consented allocations has changed as NH are primarily concerned with the non-consented element of the Plan (allocations and windfalls). Clarity is sought.  Suggested Modifications:   |
| REP/011<br>(2023) | National<br>Highways | EC4   | The policy should include the need for a vision to be developed for the site, as a matter of priority, which sets an outcome communities want to achieve and provides the sustainable transport solutions to deliver this outcome ('vision and validate' – see Circular 1/2022, para.15). The focus should be on reducing the overall need to travel and maximising opportunities for walking, wheeling, cycling, public transport and shared travel. This would help reduce reliance on the SRN for local journeys. NH suggest that this vision and transport solutions should feature in a masterplan prepared for the site. The masterplan should also consider how design can minimise the exposure to strategic traffic, for example a landscape buffer or sensitive screening to shield the environment and development from M23 noise.  The policy needs to address the construction phase and how impacts, especially on the SRN, can be effectively eliminated or acceptably reduced to the satisfaction of NH.  Suggested Modifications: |
| REP/011<br>(2023) | National<br>Highways | GAT1  | NH are currently working with Gatwick Airport Limited (GAL) on their proposals for the Gatwick Airport expansion. Due to the close proximity of Gatwick Airport to the borough and the progress towards its expansion, NH would like to understand how the assumptions on development have changed and whether this has any implications for the findings of the Transport Study report which was written in 2020. The traffic forecasts on Gatwick growth will require review to ensure consistency with current forecasts and assumptions relating to the Plan.  Suggested Modifications:  |
| REP/011<br>(2023) | National<br>Highways | GAT3  | NH are concerned about the provision of additional or replacement airport-related parking. The provision of additional car parking will give rise to additional vehicle trips which, due to the close proximity and the nature of the airport development, could result in a significant increase in the number of vehicle trips on the SRN. This may impact on the safety, reliability and operational efficiency of the SRN. Development proposals outside of Gatwick Airport boundary for additional car parking should be accompanied by a detailed Transport Assessment setting out the impact on the M23 junctions 10, 10a and 11 and what mitigation is proposed.  The passenger mode share targets set out in Policy GAT3 do not align with the latest passenger mode share targets in the Gatwick Airport Transport Assessment. The Policy should be updated to reflect these.  Suggested Modifications:  |

| Ref. No.          | Respondent           | Policy/<br>Para        | Comments   |
|-------------------|----------------------|------------------------|--|
| REP/011<br>(2023) | National<br>Highways | Chapter 12:<br>Housing | NH understand that the development numbers for housing in the Transport Study Report (2022) were derived in 2020. The housing numbers in the submission version of the Plan appear similar. However, NH are unable to confirm that the allocations and windfalls are the same or similar between the current Local Plan and the Transport Study Report. It is unclear whether the amount of consented and non- consented allocations has changed as NH are primarily concerned with the non-consented element of the Plan (allocations and windfalls).  Suggested Modifications:   |
| REP/011<br>(2023) | National<br>Highways | H2                     | The policy should require the preparation of a vision for each housing site which sets the outcome the communities want to achieve, supporting sustainable transport and reducing the need to travel, especially by car. The vision can fit within a masterplan, which sets out how these objectives can be achieved through layout and design. This is needed to comply with the requirements of Circular 1/2022 and to help reduce a reliance on the SRN for local journeys.  Suggested Modifications:   |
| REP/011<br>(2023) | National<br>Highways | EP4                    | NH expect development masterplans for allocations in proximity of the SRN to be designed to minimise the exposure to noise from traffic on the SRN, for example a landscape buffer or sensitive screening to shield the environment and dwellings from M23 noise.  Suggested Modifications:  |
| REP/011<br>(2023) | National<br>Highways | EP6                    | The policy should include a requirement for the assessment of the brightness and effect on public safety of drivers on the SRN in respect of visible external lighting arising from a development in close proximity to the SRN.  Suggested Modifications:   |
| REP/011<br>(2023) | National<br>Highways | ST1                    | The policy should require developments (certainly the key housing sites) to include a vision setting out the outcome communities want to achieve and the sustainable transport solutions to deliver the outcome ('vision and validate'). This is needed to comply with Circular 1/2022 (para.15).  The policy needs to require masterplans for key housing sites to help deliver the vision through layout and design (eg walkable neighbourhoods) to demonstrate how the need to travel, especially by car, will be reduced. The masterplan work should ensure that developments optimise the potential of sites to support local facilities and sustainable transport networks, there by reducing the reliance on the SRN for local journeys.  As well as highway safety, other considerations should include reliability and operational efficiency, especially of the SRN.  Suggested Modifications: |
| REP/011<br>(2023) | National<br>Highways | ST4                    | Based on the high-level details provided for the Crawley Western Multi-Modal Transport Link, NH are satisfied that there will not be an unacceptable impact on the SRN. However, as further details of the alignment are available NH will need to review the impacts.  Summary  |

| Ref. No. | Respondent | Policy/<br>Para | Comments   |                   |   |
|----------|------------|-----------------|--|-------------------|---|
| REP/011  | National   | Duty to         | Thank you for engaging with NH on the Regulation 19 Local Plan. We recognise that Crawley Borough Council has engaged with NH constructively, actively and on an ongoing basis on strategic transport matters relating to the SRN during the preparation of the Local Plan.  There are a few significant soundness issues relating to the Local Plan and potential impacts on the safety, reliability and operational efficiency of the SRN that need addressing. In particular, the misalignment between the forecast year in the CTS (2035) and the time horizon of the Plan (2040). This misalignment means it is not possible to make a reasonable judgement on whether the safety, reliability and operational efficiency of the SRN would be unacceptably impacted by the spatial strategy at the end of the plan period. NH believe this can be resolved, ideally prior to submission, through an Addendum to the CTS so that the forecast year aligns with the time horizon of the Local Plan.  Consistency with national policy must also include consistency with Circular 1/2022, which is the national policy for the SRN. The Plan needs to emphasise the importance of visions for key housing sites setting outcomes communities want to achieve and sustainable transport solutions to deliver those outcomes ('vision and validate'). Masterplans can play an effective role in achieving this through layout and design of development sites which can help reduce the need to travel and, as a consequence, reduce the reliance on the SRN for local journeys. NH is willing to assist in this process, including the drafting of a checklist to demonstrate where and how the Local Plan responds positively to the expectations of Circular 1/2022.  NH is happy to meet up with officers at Crawley Borough Council to discuss these matters and find a way forward to address the concerns raised that relate to the SRN and the delivery of the requirements of Circular 1/2022.  If you have any questions with regards to the comments made in this response, please do not hesitate to contact me v |                   |   |
| (2023)   | Highways   | Cooperate       | NH Rep. No.  | Issue             | NH response   |
|          |            |                 | NH001  | Duty to Cooperate | Crawley Borough Council ("the Council") has engaged with NH constructively, actively and on an ongoing basis on strategic transport matters relating to the SRN during the preparation of the Local Plan. NH hope this can continue up until the point of submission. NH would like to work with the Council and capture this process in a Statement of Common Ground prior to the Local Plan being submitted for examination. On the basis of the process followed and work undertaken during planmaking in respect of strategic transport matters relating to the SRN, NH considers that the Local Plan is legally compliant in respect of the Duty to Cooperate. |
|          |            |                 | Suggested Mod  | difications:      |   |

| Ref. No.          | Respondent         | Policy/<br>Para | Comments  |
|-------------------|--------------------|-----------------|---|
| Natural           | England            |                 |   |
| REP/113<br>(2023) | Natural<br>England |                 | Thank you for your consultation with Natural England early for our views on the Pre-submission local plan ahead of its publishing after the Pre-election Period shared with Natural England on 09 May 2023 and received on the same date. Natural England is a non-departmental public body. Our statutory purpose is to ensure that the natural environment is conserved, enhanced, and managed for the benefit of present and future generations, thereby contributing to sustainable development. Natural England has reviewed:  • Submission Crawley Borough Local Plan 2024-2040 (PDF, 10.73 MB) (Submission Publication Consultation: May – June 2023)  • Sustainability Appraisal - Strategic Environmental Assessment report May 2023 (PDF, 6.23 MB)  • Habitats Regulations Assessment report January 2023 (PDF, 5.56 MB)  • Local Plan map (low res) (PDF, 5.79 MB)  What follows are Natural England's comments on: the draft plan as a whole, the plan's Sustainability Appraisal (SA), the plan's Habitats Regulations Assessment (HRA) and the specific policies and allocations of the plan.  Please note that Natural England has not provided advice on all aspects of the plan, instead focusing on aspects within Natural England's remit; the absence of comments on a policy should not be taken as Natural England giving support. Additionally, Natural England were consulted on the previous iteration of the above documents. Our previously issues advice is still relevant unless specifically stated otherwise. Our comments and views within this letter are relevant to the current submitted draft plan.  Summary of our advice on the plan as a whole  While we have raised some queries and recommended some further modifications to certain policies, we do not find the current plan unsound on any grounds relating to our remit.  Suggested Modifications: |
| REP/113<br>(2023) | Natural<br>England |                 | Comments on specific plan policies Our detailed comments on the policies and site allocations of the local plan are provided in the Annex 1. Please note that we have not provided comments on all policies but those which have most influence on environmental issues. Natural England has no comment to make on the policies not covered in this response. Other than confirming that we have referred to it when considering our advice on specific policies and site allocations.  We have suggested some amendments and additions to both policies and supporting text throughout the Plan, notably on Green Infrastructure, Biodiversity net gain and Water Neutrality. In our view these could all be taken forward as minor modifications but if they were all acted upon they would leave the Plan stronger and more coherent in delivering for the natural environment, which is one of the three central tenets of genuinely sustainable development as set out in the National Planning Policy Framework (NPPF 2021, paragraph 8c). Our advice is explained in annex 1.  Suggested Modifications:  |

| Ref. No.          | Respondent         | Policy/<br>Para | Comments  |
|-------------------|--------------------|-----------------|---|
| REP/113<br>(2023) | Natural<br>England | Vision          | Comments on local plan's Vision We support your vision's focus on protecting the environment and sustainability. We specifically support the strong focus on: CO2 emission reduction, water efficiency, green growth, conservation of natural resources, reduction of pollution, biodiversity net gain, protection of priority species/habitats and the delivery of ecosystem services. Which are in line with the aims of section 15. of the National Planning Policy Framework (NPPF) and the overarching goals and actions of the government's Environmental Improvement Plan (EIP).  Suggested Modifications:   |
| REP/113<br>(2023) | Natural<br>England | CL9             | Policy CL9: High Weald Area of Outstanding Natural Beauty We are generally supporting of this policy's requirements for relevant proposals to consider impacts on the High Weald Area of Outstanding National Beauty (AONB) in line with the aims of the national planning policy framework (NPPF) (paragraphs 20. 130. 174. 176. 177.) as well as the actions of Goal 10 of the Environmental Improvement Plan 2023 (EIP). Beyond this we would encourage your authority to engage closely with the High Weald AONB unit.  Suggested Modifications:  |
| REP/113<br>(2023) | Natural<br>England | DD1             | Strategic Policy DD1: Normal Requirements of All New Development We support requirement G of this proposal. Specifically we strongly support the requirement to retain trees and other GI or biodiversity assets, in line with the aims of the NPPF (paragraphs 20. 131. 174.) and Goal 1 of the EIP. We also support this policy's references to policies DD4 and GI3 (to which our specific comments are provided below) which should ensure that these requirements are clear.  Suggested Modifications:   |
| REP/113<br>(2023) | Natural<br>England | DD4             | Strategic Policy DD4: Tree Replacement Standards We support this policy's requirements for tree retention and replacement in line with the aims of the NPPF (paragraphs 131. 174.) and various commitments and actions of the EIP relating to Urban tree provision, specifically point 3 of goal 1.  Suggested Modifications:   |
| REP/113<br>(2023) | Natural<br>England | OS2             | Policy OS2: Provision of Open Space and Recreational Facilities We support this policy's requirements regarding contributions towards natural greenspaces and green infrastructure, in line with the aims of the NPPF (paragraphs 20. 131. 174.) and Goal 10 of the EIP, specifically the commitments and actions relating to improving access to nature.  Additionally we support the requirements relating to biodiversity net gain and green infrastructure obligations, in line with the aims of the NPPF (paragraphs 20. 91. 150. 171. & 181) and various goals and actions of the EIP relating to green infrastructure provision.  Suggested Modifications: |

| Ref. No.          | Respondent         | Policy/<br>Para | Comments  |
|-------------------|--------------------|-----------------|---|
| REP/113<br>(2023) | Natural<br>England | EC4             | Strategic Policy EC4: Strategic Employment Location We support this policy's requirement j. regarding net zero emissions and carbon neutrality, in line with the aims of the NPPF (paragraphs 118. 148.) and goal 7 of the EIP. We also strongly support this policy's requirements. regarding the protection and enhancement of ancient woodland, trees and hedgerows in line with the aims of the NPPF (paragraphs 131. 174. 180.) and the goals and actions of the EIP, specifically point 3 of the delivery plan for goal 1. We would however suggest strengthening the wording of this requirement by removing the "where possible" clause. Additionally we also strongly support this policy's requirement s. with regards to the enhancement of green/blue infrastructure on the site, in line with the aims of the NPPF (paragraphs 20. 91. 150. 171. 181.) as well as the various goals and actions of the EIP relating to green infrastructure provision.  Suggested Modifications:   |
| REP/113<br>(2023) | Natural<br>England | GAT1            | Strategic Policy GAT1: Development of the Airport with a Single Runway We encourage this policy's requirement ii, regarding the need to ensure that adverse impacts of operation on the environment are appropriately mitigated and compensated, as a last resort. We would however also recommend that wording is altered akin to requirement iii to ensure the mitigation hierarchy is taken into account, as explained within the NPPF and National Planning Policy Guidance.  We also encourage this policy's requirement iii, regarding the need for Biodiversity net gain to be provided and to ensure harm to biodiversity is avoided; in line with the overarching aims of section 15. of the NPPF and Goal 1 of the EIP. In addition to this, we apologise for overlooking a detail in our non-statutory advice provided on 28 April 2023. After review we believe that the targets established in requirement iii, to meet like for like compensation as a last resort, should be changed to be more consistent with part ii, which establishes fair compensation. As a general rule compensation goes beyond like for like in recognition of the seriousness of this stage in the mitigation hierarchy and the potential difficulties with compensatory habitat creation  Suggested Modifications: |
| REP/113<br>(2023) | Natural<br>England | H2              | Policy H2: Key Housing Sites Our full comments regarding water neutrality are set out for policy SDC4 regarding Water Neutrality, however we do note that the following allocations fall within the Sussex North WRZ and as such should demonstrate water neutrality as appropriate:  • Zurich House (53 dwellings)  • Former TSB site (59 dwellings)  • Upper Floors, 7 – 13 The Broadway & 1 - 3 Queens Square, (25 dwellings)  • Shaw House, Pegler Way, West Green (33 dwellings)  • Longley House (121 dwellings)  • Land Adjacent to Sutherland House (30 dwellings)  • Land adjacent to Desmond Anderson (205 dwellings)  • The Imperial (19 dwellings including a drinking establishment (A4 use) and two retail (A1 use) units).   |

| Ref. No.          | Respondent         | Policy/<br>Para | Comments  |
|-------------------|--------------------|-----------------|---|
|                   |                    |                 | Town Centre Key Opportunity Sites (1,500 net dwellings); comprising: Telford Place, Crawley Station and Car Parks, County Buildings, Land North of the Boulevard, Crawley College, Cross Keys and MOKA Tinsley Lane (120 dwellings, mixed use recreation/residential). Breezehurst Drive Playing Fields, (85 dwellings, mixed use recreation/residential) Oakhurst Grange, Southgate (55 dwellings as residential Class C3 use for older people or up to 120 residential rooms as Class C2 (Residential Home) use). St. Catherine's Hospice (residential Class C3 use for older people (60 dwellings) and/or residential rooms as Class C2 (Residential Home) use). While policy GI2 includes various provisions on ancient woodland we still note that various allocations are adjacent to or in close proximity with ancient woodlands and/or veteran trees. As such in line with the NPPF (paragraph 180), the goals and actions of the EIP and Natural England's standing advice (available here) the following allocations will need to ensure that impacts to these irreplaceable habitats are avoided and that enhancements to these habitats are supported: Forge Wood Phase 4B (434 dwellings) Land at Steers Lane (185 dwellings) Land adjacent to Desmond Anderson (205 dwellings) Land to the southeast of Heathy Farm (188 dwellings) Tinsley Lane (120 dwellings, mixed use recreation/residential) |
| REP/113<br>(2023) | Natural<br>England | H3f             | Policy H3f: Open Spaces We support this policy's requirement iv., regarding the need to maintain and improve links to the wider GI network, resulting in Net Gain for biodiversity. This is in line with the NNPF's aims (paragraphs 20. 91. 150. 171. 181.) and the various goals and actions of the EIP relating to green infrastructure provision. Additionally we support policy requirement vii., regarding the protection of ancient woodland, aged trees and TPO protected trees; in line with the NPPF (paragraph 180) and the goals and actions of the EIP.  Suggested Modifications:  |
| REP/113<br>(2023) | Natural<br>England | H8              | Policy H8: Gypsy, Traveller and Travelling Showpeople Sites We support this policy's requirement for the site provision at Broadfield Kennels to ensure the requirements of the AONB Management Plan are satisfied. We also note that the site falls within the Sussex North WRZ, and as such should demonstrate water neutrality as appropriate. Our detailed comments with regard to water neutrality are set out within our comments for policy SDC4.  Suggested Modifications:  |
| REP/113<br>(2023) | Natural<br>England |                 | Environmental sustainability statement We would note that The Environment Act became law in 2021, and that the 25-year Environment Plan was published and updated last month through the Environmental Improvement Plan (EIP). This legislation and the updated plans place great   |

| Ref. No.          | Respondent         | Policy/<br>Para | Comments   |
|-------------------|--------------------|-----------------|--|
|                   |                    |                 | weight on biodiversity and nature recovery, with the apex goal of the EIP being "Improving Nature". We would therefore   |
|                   |                    |                 | suggest that the statement could be developed to give greater prominence to biodiversity, net gain and nature recovery.  |
|                   |                    |                 | Suggested Modifications:   |
| REP/113<br>(2023) | Natural<br>England | GI1             | Strategic Policy GI1: Green Infrastructure We welcome and support this policy with its reference to blue/green infrastructure protection, enhancement aims and the holistic projects approach adopted to provide improvements to the natural environment, increasing public enjoyment, promoting climate resilience and providing health benefits.  We do note that reference could be made to Natural England's Green Infrastructure (GI) Framework and in particular, the updating of 'Accessible Natural Green Space Standards' (ANGSt) to Accessible Greenspace Standards (for further information please see below).  Additionally, this policy could be further strengthened by expanding your list of blue/GI network to include other recognised elements (see the glossary in Natural England's GI Framework, by following the link provided below). As your policy simply refers to the blue green infrastructure network, it may be useful to ensure that the supporting text includes as definitive a list of these elements as possible.  We note that the following are also recognised as blue/GI network elements: Vegetated sustainable drainage systems, SuDS, green roofs, blue roofs, rainwater harvesting and smart controls, downpipe disconnection planters, rain gardens and biofiltration strips, swales, ponds, detention basins, features for species (such as: bird and bat boxes, swift bricks and hedgehog holes) and other miscellaneous featuring including: street trees, allotments, community gardens and orchards, private gardens, city farms, green walls, cemeteries and churchyards.  Natural England's GI Framework Natural England's Green Infrastructure Framework can be used to develop GI policy and we recommend that plans refer to the 15 GI principles which set out the why, what and how to do good GI. The principles in conjunction with the Green Infrastructure Mapping Database - Beta Version 1.1 can be used to assist in planning GI strategically and inform policy  Development should be based on the Green Infrastructure Principle Why 4 - GI should create a |

| Ref. No.          | Respondent         | Policy/<br>Para | Comments  |
|-------------------|--------------------|-----------------|---|
| REP/113<br>(2023) | Natural<br>England | GI2             | Strategic Policy GI2: Biodiversity Sites We support this policy's strong requirements regarding the protection of international/national designated sites and irreplaceable habitats in line with the requirements of the NPPF (paragraphs 174. 175. 179. 180.) and various goals and actions of the EIP.  Suggested Modifications:   |
| REP/113<br>(2023) | Natural<br>England | GI3             | Policy GI3: Biodiversity and Net Gain We welcome this policy and the aim of achieving a minimum percentage of biodiversity net gain of 10%. We welcome the inclusion of wording in the supporting text that relates to the objectives and priorities of the Nature Recovery Network and Local Nature Recovery Strategy. We would however recommend the following:  The policy or its supporting text should make clear that BNG is required over and above meeting wider biodiversity good practice for planning and development. Development should continue to follow the mitigation hierarchy and achieve net gain in addition to this.  The policy or its supporting text should ensure that appropriate management and maintenance measures are in place throughout and after development.  In developing this policy for the Regulation 19 stage, we suggest that you may also want to think about the following and we would be happy to discuss further:  Have you outlined what biodiversity is at risk locally? Are you starting to think about how you wish to target your approach (e.g. onsite v offsite) and make it work in practice (rather than just making general statements)?  Have you considered your most important assets and their connectivity? Providing a map outlining these assets and opportunities is good practice.  Have you identified other relevant plans and strategies and cross referenced these?  Have you established the best and least favourable areas for BNG? Do you have evidence to underpin this?  Have you committed to further evidence gathering where gaps occur or to provide further detail to inform your options? Have you considered the impact of your BNG approach on viability and the deliverability of emerging policies and allocations? |
| REP/113<br>(2023) | Natural<br>England | GI4             | Strategic Policy GI4: Local Green Space We support the increased designation of Local Green Space in line with the aims of the NPPF (paragraphs 101.102.103.) and the aims of the EIP focused on creating and improving access to green spaces.  Suggested Modifications:   |
| REP/113<br>(2023) | Natural<br>England | SDC1            | Strategic Policy SDC1: Sustainable Design and Construction We support this policy's requirements concerning climate change mitigation and adaption in line with the aims of the NPPF (section 14) and goal 7 of the EIP.  Suggested Modifications:  |

| Ref. No.          | Respondent         | Policy/<br>Para | Comments   |
|-------------------|--------------------|-----------------|--|
| REP/113<br>(2023) | Natural<br>England | SDC3            | Policy SDC3: Tackling Water Stress Natural England supports this policy's clear delineation between standard development and development coming forward within the Sussex North Water Resource Zone (WRZ) and the inclusion of a separate policy NE17 to cover this. We support this policy's water efficiency requirements regarding both residential and non-domestic development outside of the WRZ. However we would also strongly support encouragement of lower water efficiency rates for new development and advise that the policy wording could be made stronger, to emphasise that 110 litres per person per day is the maximum rate. Additionally greater encouragement should be given for new developments to achieve lower water efficiency ratings.  Suggested Modifications:  We therefore advise that additional signposting of the Waterwise UK Water Efficiency Strategy to 2030, should be included either within the policy wording supporting text; the Waterwise UK Water Efficiency Strategy to 2030 can provide additional |
| REP/113           | Natural            | SDC4            | guidance on delivering greater water efficiency in the UK by 2030.  Sets out that development in the WRZ is supplied from the Pulborough abstraction.  Could improve clarity by stating which aquifer is specifically being impacted by the Pulborough abstractions.  Suggested Modifications:  "Sussex North WRZ is supplied from ground water abstraction, from the Folkestone beds of the Lower Greensand/Wealden Greensand semi-confined aquifer,"   |
| (2023)            | England            | 15.42           |  |
| REP/113           | Natural            | SDC4            | Sets out requirement to achieve WN for developments coming forward. Could add wording to clarify that achieving WN is one of the most readily available methods to rule out AEOI, but not the only method.  Suggested Modifications: "To provide the necessary certainty, the most feasible approach is for development must to demonstrate that it is water neutral."   |
| (2023)            | England            | 15.43           |  |
| REP/113           | Natural            | SDC4            | As the final strategy is not out yet, we advise that either this, or another appropriate, paragraph should also include some discussion as to why achieving 85lppd is critical for the offsetting scheme's viability.  Should add wording to make apparent within this local plan why these tighter measures are required before offsetting should be considered, given that the final plan is not yet published.  Suggested Modifications:  "(OIS) being prepared; Note that achieving the aforementioned higher levels of efficiency will enable the OIS to provide necessary offsetting more effectively, thereby reducing offsetting costs and ensuring viability for all development within the WRZ. Development may choose   |
| (2023)            | England            | 15.45           |  |
| REP/113<br>(2023) | Natural<br>England | SDC4            | Overall we are satisfied that the policy requirements are sufficient to rule out an adverse effect on integrity (AEOI) from this plan on the Arun Valley designated sites resultant from increased abstraction at Pulborough, from the Folkestone beds of the Lower Greensand/Wealden Greensand semi-confined aquifer. Policy requirement 1 is robust and clearly defines general requirements to rule out an AEOI. Policy requirements 2 and 3 are robust and suitably set out that a strategic offsetting strategy is being developed which should make achieving requirement 1 significantly easier for the allocations of this plan. Policy requirement 4, while useful to include, should include wording to make clear that where alternative water supply is  |

| Ref. No.          | Respondent         | Policy/<br>Para | Comments  |
|-------------------|--------------------|-----------------|---|
|                   |                    |                 | being proposed as a method to avoid AEOI the statement will also need to demonstrate that deliverability of this water supply is certain for the lifetime of the development. As such we would suggest the following example wording:  "4. Where an alternative water supply is to be provided, the statement will need to demonstrate that no water is utilised from sources that supply the Sussex North WRZ. The wider acceptability of and certainty of delivery for alternative water supplies will be considered on a case-by-case basis."  Adding this wording will make apparent to developers seeking alternative supply as an AEOI avoidance measure, what will be required of them by the Habitats Regulations in line with the People Over Wind ruling.  This will have the benefit of ensuring this policy requirement does not unintentionally encourage a proliferation of developers seeking inappropriate water supply solutions while also giving your authority more confidence to reject such inappropriate proposals at an early stage, which should save your authority and developers time and resources.  Policy requirement 5 is also robust and clearly defines the 3 key aspects of a WN statement which are required as a minimum to demonstrate that AEOI on the Arun Valley sites resulting from additional abstraction can be ruled out. |
|                   |                    |                 | Suggested Modifications: We would suggest the following example wording:  "4. Where an alternative water supply is to be provided, the statement will need to demonstrate that no water is utilised from sources that supply the Sussex North WRZ. The wider acceptability of and certainty of delivery for alternative water supplies will be considered on a case-by-case basis."   |
| REP/113<br>(2023) | Natural<br>England | EP5             | Policy EP5: Air Quality We support this policy's requirements to protect the wider environment from significant adverse effects of atmospheric pollution as well as the specific requirements for developments to help improve air quality and enhance the environment. We also support requirements focused on reducing overall background pollution levels. We note that these requirements are in line with the NPPF (paragraphs 174. 186.) and goal 2 of the EIP.   |
|                   |                    |                 | Suggested Modifications:  |
| REP/113<br>(2023) | Natural<br>England | SA/SEA          | Comments on local plan's Sustainability Appraisal (SA) We have no significant comments to make concerning your plan's SA.  Suggested Modifications:   |
| REP/113<br>(2023) | Natural<br>England | HRA             | Comments on local plan's Habitats Regulations Assessment (HRA) We concur with the conclusions of your local plan's HRA and appropriate assessment insofar that the proposed local plan will have no adverse effects on the integrity of any internationally designated sites, either alone or in-combination.  Suggested Modifications:   |

| Ref. No. | Respondent   | Policy/<br>Para   | Comments  |
|----------|--------------|---|---|
| Network  | k Rail       |   |   |
| REP/168  | Network Rail | Local Plan Housing – Unmet Needs Infrastructure Requirements Planning Obligations | NETWORK RAIL RESPONSE TO CRAWLEY BOROUGH COUNCIL LOCAL PLAN (REGULATION 19) CONSULTATION Thank you for providing Network Rail the opportunity to make comment on the Regulation 19 version of the Local Plan. Network Rail have previously submitted comments around Gatwick Airport and the work that has been undertaken, the below are additional covering other issues and the latest evidence base documents.  Network Rail is the statutory undertaker for maintaining and operating railway infrastructure of England, Scotland, and Wales. As statutory undertaker, Network Rail is under license from the Department for Transport (DfT) and Transport Scotland (TS) and regulated by the Office of Rail and Road (ORR) to maintain and enhance the operational railway and its assets, ensuring the provision of a safe operational railway. As a matter of course, proponents of sites which are close to the railway boundary or sites which could affect the railway asset directly are required to engage with our Asset Protection and Optimisation team (ASPRO). Similarly, there are a range of level crossings (both vehicle and pedestrian) that will experience increased usage from the proposed developments proposed within the draft Local Plan. As part of Network Rail's license to operate and manage Britain's railway infrastructure, Network Rail have the legal duty to protect rail passengers, the public, the railway workforce, and to reduce risk at our level crossings so far as is reasonably practicable. A case-by-case risk assessment is required for the affected level crossings as and when planning applications are made and full details of the development has been provided. The assessments may identify that improvements / closure of level crossing is required to mitigate the imported risk. As a public funded company, Network Rail has responsibilities to spend public funds efficiently which consequently means we do not have the funds available to mitigate the impact of third party development on level crossings. Consequently, Network Rail expect any |
| REP/168  | Network Rail | Infrastructure<br>Plan  | Infrastructure Plan It should be noted that the Croydon Area Remodelling Scheme (CARS) has been delayed and there is no updated timetable for completion at this stage. Reference to this within the rail section can be retained however it may be necessary to provide an update to this in the near future.  Consideration should be given to the impacts of the amount of development proposed within Crawley Town Centre on the level crossing located on Brighton Road. Due to the location and proximity of this crossing, it is anticipated that this will be subject to increased use by cars, pedestrians and cyclists. Due to this, alternative mitigations may need to be considered to reduce the risk at this crossing and reference to this should be included within the Infrastructure Plan. It would be expected that any such mitigations would be funded by developer contributions due to the impacts of growth.  Suggested Modifications:   |
| REP/168  | Network Rail | H2 – Crawley<br>Station Car<br>Park   | There are continued concerns over the inclusion of the car park at Crawley Station as part of the Town Centre Key Opportunity Sites. There appears to be no proposals for the reprovision of the car park serving the rail station should the existing be lost. Whilst Network Rail encourages active and sustainable modes of transport to access the station, there remains a need for those who are unable to access other modes to be able to drive and park close to the station. The removal  |

| Ref. No. | Respondent        | Policy/<br>Para  | Comments   |
|----------|-------------------|--|--|
|          |                   |  | of this modal choice impacts negatively on the diversity of offer for those accessing the station and we would encourage the Council to address this issue. Any loss of the car park would conflict with draft policy IN1 which sets out that 'existing infrastructure services and facilities will be protectedunless there is sufficient alternative provision of the same type in the area, or an equivalent replacement'.  Suggested Modifications:  |
| REP/168  | Network Rail      | TC3<br>H2 – Town<br>Centre Key<br>Opportunity<br>Site                          | Further, Network Rail suggest that where development occurs close to Crawley station, within the identified Opportunity site, that consideration is made to securing improvements to the station to support the anticipated increased use of this as a result of potential development that would come forward. Reference to securing developer contributions to support these improvements, both at Crawley station and others in the Borough should be included in the Infrastructure Plan.  Suggested Modifications:  |
| REP/168  | Network Rail      | Local Plan<br>Housing –<br>Unmet Needs   | Network Rail have concerns over Crawley seeking to meet 42% of its total housing need and the potential impact of unmet need on neighbouring authorities. Crawley's location within the Gatwick Diamond and the improvements to Gatwick Airport Station, and possible further extensions to Gatwick Airport, places the Borough as a central tenement of both the local and national economy. The location of Crawley means that it should be contributing significantly to meeting housing need with the Diamond. The impacts of unmet need on neighbouring authorities places huge stresses on infrastructure provision and could make the deliverability of housing need (plus unmet need) especially challenging. These impacts on infrastructure, especially the rail network, requires the identification of funding opportunities from developer contributions. In undertaking the Local Plan Review, Network Rail does not believe that these impacts have been fully assessed or that a suitable spatial strategy, that doesn't rely on neighbouring authorities meeting unmet needs, has not been fully considered. Without meeting need, and capturing developer contributions from this to improve the infrastructure, Crawley places itself in a position whereby the spatial strategy is not sound and failing to fully secure improvements for the Borough.  Suggested Modifications: |
| NHS Sus  | sex ICB           |  |  |
| REP/148  | NHS Sussex<br>ICB | IN1<br>Local Plan<br>Planning<br>Obligation<br>Annex<br>Infrastructure<br>Plan | Thank you for the opportunity to respond to the Crawley Local Plan.  The potential developments and increase in population has a significant impact on NHS services, in particular, primary care (general practice, dental, pharmacy and optometry) but also acute (hospital), community and mental health services.  The NHS led Crawley Programme is ensuring we tailor our health services to meet the needs of our population. Part of this work is ensuring we use our health and local assets more effectively and to ensure we co-locate health and case services where necessary, and ensure services are closer to our communities. We have been working with the Council and are grateful for Clem Smith's (Head of Economy & Planning at Crawley Borough council) involvement.  We expect to understand the service estate need by March 2024 at the latest. Our response therefore is provided recognising that over the coming year we will have a more rounded view of our estate need. However, we are able to set out the need based on the implications of the Crawley Local Plan and the direct impact for general practice only at this time.   |

| Ref. No. | Respondent                       | Policy/<br>Para | Comments  |
|----------|----------------------------------|-----------------|---|
|          |                                  |                 | Our findings are that circa 20,000 new residents are planned over the period of the Crawley Local Plan. This is taken from the housing trajectory of at least 5,000 homes in the next 10 years and further growth beyond that. Using building sector indices, premises required to deliver care just for these new homes growth is 1,350m. This equated to circa £7.8m.  As infrastructure suitable for NHS service delivery is not readily available, the solution to the needs is in work up progress. The barrier to that development is the source of funding from local council plans and/or local Infrastructure Delivery (IDP) plans.  In other council areas in West Sussex, this has been solved by the work on local plans and IDPs, through either s106 specific housing solutions or through an allocation of the infrastructure levy from CIL. Thus, the council needs, residents and NHS are aligned.  We see this as a likely outcome from the Crawley Local Plan work, as the housing growth has been identified.  Suggested Modifications:  The NHS supports the local plan, on the assumption that the local population growth from housing and infrastructure levy on housing, is identified to support the NHS plan for General Practice. The fiscal value of the infrastructure is £7.8m for general practice.   |
| Reigate  | & Banstead                       | Borough Co      |   |
| REP/058  | Reigate &<br>Banstead<br>Council | EC4             | CBC's Local Plan for sustainable economic growth is based on the 2022 Experian Baseline Growth forecast of a minimum 113,390sqm (26.2ha) business land over the period to 2040. It is understood that this is reflected in the updated scenarios highlighted in the Northern West Sussex Economic Growth Assessment Supplementary Update for Crawley (January 2023). Using the Experian analysis and the updated scenarios, there is set to be sufficient land for office uses, but a shortfall for industrial. In addition to new office land coming forward in Crawley, the Horley Strategic Business Park site allocation (RBBC Development Management Plan Policy HOR9) will add to the sub-regional office offer. Therefore, it is known that Crawley's employment land requirements are mostly for industrial and in relation to B8 storage & distribution use.  The constraints for employment land availability are understood to be heavily impacted by Gatwick Airport safeguarded land for a potential future southern runway. The land referred to as 'Gatwick Green' is promoted for employment use, located east of Gatwick Airport and the safeguarding of such land is not deemed to be appropriate for Gatwick's plans of surface car parking. CBC's Local Plan retains safeguarding but amends its boundary to exclude land to the east of Balcombe Road and south of the M23 spur for the Gatwick Green allocation, predominantly for B8 use class. The employment use is thought to address the industrial sector shortage which is not comprehensively catered for in the Manor Royal allocation (Policy EC3). It is also understood to complement the office-led provision provided by RBBC's Horley Business Park. Reigate and Banstead Borough Council support the reasons for the allocation in this regard.  Strategic Policy EC4: Strategic Employment Location refers to the Gatwick Green scheme promoted to CBC by Savills on behalf of Wilky Group. The scheme shows two points of primary vehicular site access off Balcombe Road. As mentioned in our previous response, we strongly support |

| Ref. No. | Respondent                       | Policy/<br>Para    | Comments   |
|----------|----------------------------------|--------------------|--|
|          |                                  |                    | This additional requirement will mitigate the adverse impacts on Balcombe Road, and therefore we feel it is found to be sound.  We also welcome the new requirements set out in criterions e. and m., which further strengthen the policy.   |
|          |                                  |                    | Suggested Modifications:   |
| REP/058  | Reigate &<br>Banstead<br>Council | Unmet housing need | Thank you for providing Reigate and Banstead Borough Council the opportunity to comment on the Regulation 19 Crawley Submission Version Local Plan 2024 – 2040 (February 2023). We previously submitted our response to the Regulation 19 Crawley Borough Local Plan 2021-2037 (January 2021), and associated key documents on the 30th June 2021. We will therefore focus this response on the new changes since then, on the understanding that our response to the previous Regulation 19 consultation will be submitted in full, to the Secretary of State for the Local Plan's examination, along with responses received in this consultation. We would also like to note that we submitted our Duty to Cooperate ("DtC") response to the Draft Duty to Cooperate Statement on 28th April 2023.  Unmet Housing Need  |
|          |                                  |                    | Reigate and Banstead Borough Council ("RBBC") note that Crawley Borough Council ("CBC") will have an unmet housing need of approximately 7,050 dwellings over the Plan period. As mentioned in our recent Draft Duty to Cooperate Statement response, our borough operates in a different housing market to CBC. RBBC operate wholly in the East Surrey housing market and as per our agreement in our most recent Statement of Common Ground (2021), we are not in a position to meet any of CBC's unmet housing need.  Suggested Modifications:  |
|          |                                  |                    |  |
| REP/058  | Reigate &<br>Banstead<br>Council | SA                 | Sustainability Appraisal / Strategic Environmental Assessment In our previous response (dated 30th June 2021) we expressed concern that the CBC draft Sustainability Appraisal ("SA") fails on the grounds of legal compliance. The Council determined that for the proposed allocation Gatwick Green, an option for not allocating land to meet the identified B8 need was not addressed. Having further assessed the most recent draft SA (May 2023), Appendix F: Submission Local Plan Spatial Strategy Options and Appraisal, we note that this has been addressed under the overarching spatial policy EC1: Sustainable Economic Growth. Option 1 is for the reliance on the NPPF to ensure that identified economic growth is directed to the most appropriate and sustainable locations. This is deemed as not directly allocating land and therefore we view this as addressing the option of not allocating land to meet B8 usage need. As a result, we would like to withdraw our previously written statement on the SA in our previous response and we no longer find any issues on legal compliance in this case. |
|          |                                  |                    | Suggested Modifications:   |
| REP/058  | Reigate &<br>Banstead<br>Council | HRA                | Habitat Regulation Assessment We welcome the updated Habitat Regulation Assessment Report (January 2023) which builds upon the draft 2021 Report. We note that the Appropriate Assessment ("AA") for the Mole Gap to Reigate Escarpment, Special Area of Conservation ("SAC") for Air Quality and Water is complete. We previously raised concerns about the Nitrogen levels, and we note that the new AA explores the impacts to the SAC. Table 9.2 shows that: "The nitrogen deposition levels associated with emissions from traffic on the A217 from the Local Plan alone at roadside are between 0.44kg /N/ha/yr and 0.69kg /N/ha/yr at the closest point to the  |

| Ref. No.          | Respondent                    | Policy/<br>Para           | Comments   |
|-------------------|-------------------------------|---------------------------|--|
|                   |                               |                           | SAC". This is said to be a slight increase in nitrogen deposition on the A217 (between 0.14 and 3kg N/ha/yr), whilst overall there is a reduction in the total level of nitrogen in the future scenarios. All the future scenarios modelled show an improvement in nitrogen deposition concentrations and the conclusion is that there is no Adverse Impact on Site Integrity (AIOSI). When considering water impacts too, it is stated that the Local Plan will have no AIOSI either alone or in combination at the Mole Gap to Reigate Escarpment SAC.  Suggested Modifications:   |
| Slaugha           | ι<br>m Parish Coι             | ıncil                     |  |
| REP/170           | Slaugham<br>Parish<br>Council | Unmet<br>Housing<br>Needs | Please find below Slaugham Parish Council's response to the Crawley Borough Local Plan Consultation. Slaugham Parish Council (SPC) are situated in the District of Mid Sussex in an Area of Outstanding Natural Beauty. The Slaugham Neighbourhood Plan was made in 2019 and is up to date. https://www.midsussex.gov.uk/media/4465/slaugham-neighbourhood-plan.pdf  The District Council advised SPC that the required minimum provision at Pease Pottage (Slaugham Parish) is significantly greater than other settlements within Category 3 due to the strategic allocation for 600 homes, in addition to the housing already taken within the Parish during the plan period. This meant that the other settlements within the Parish (Handcross, Slaugham and Warninglid) will not be required to identify further growth. This site is meeting unmet need of Crawley Borough along with developer infrastructure monies allocated to assets such as K2, so outside of the District/Parish that took the development.  As part of the preparation of the SNP, and prior to the adoption of the MSDP, SPC undertook a Housing Needs Consideration Assessment. This applied different methodologies to calculate housing need, reliant upon data from a variety of sources. The Assessment provided a range of housing figures for growth of the Parish over the Plan period. Noting the results of the Assessment, and the position of the District housing need, which at the time was following an upward trajectory, SPC resolved to consider whether further, modest growth should be facilitated in the SNP. Having regard to the areas already mentioned, the relative scale and sustainability of the Parish's four settlements, the then emerging district plan and housing requirement pressure from central government, alongside the aspirations set out in the SNP to a small scale site in Handcross.  With this evidence the additional measures taken by SPC to prevent unwanted spatial development they have gone beyond what was required to safeguard the Parish.  We there cannot take any further hous |
| Sport Er          | ngland                        |                           |  |
| REP/029<br>(2023) | Sport<br>England              | SD2<br>3.19               | Paragraph 3.19 is supported for the reasons set out in Sport England's representations on policy SD2 of the 2020 submission consultation. However, minor updates are requested to paragraph 3.19 to reflect that Sport England's Active Design guidance has been reviewed in 2023. While the 10 Active Design principles referenced in the paragraph have been maintained some   |

| Ref. No.  | Respondent                  | Policy/<br>Para             | Comments   |
|---|-----------------------------|-----------------------------|--|
|   |                             |                             | minor amendments have been made to the wording of some of the principles, notably principles 3, 4, 7, 8, 9 and 10. The reviewed guidance is now supported by Active Travel England and the Office for Health Improvement and Disparities (OHID) rather than Public Health England that has now been replaced by OHID.  |
|   |                             |                             | Suggested Modifications:  Minor amendments are requested to paragraph 3.19 ensure that the references to Active Design are up-to-date and accurate. The wording of the applicable Active Design principles should be amended to reflect the wording of the principles in the latest guidance - see the Active Design guidance document on Sport England's website for details https://www.sportengland.org/guidance-and-support/facilities-andplanning/design-and-cost-guidance/active-design. Reference to "Sport England and Public Health England" should be replaced by "Sport England supported by Active Travel England and the Office for Health Improvement and Disparities".  |
| Surrey C  | ounty Counc                 | cil                         |  |
| REP/166<br>(check   | Surrey<br>County            | DD1                         | SCC also welcome the requirement, as set out in policies DD1, H3c and H3e, for waste and recycling storage to be designed into new housing development schemes from the start. However, we note that a requirement for the sustainable management  |
| 2020 –<br>REP/059   | Council                     | H3c                         | of construction, demolition, and excavation waste is not included within these policies, as suggested in our previous comments dated 2 March 2020, and in accordance with West Sussex Waste Local Plan 2014, Policy W23: 'Waste  |
| and 2021<br>reps)   |                             | H3e                         | Management within Development'  Suggested Modifications:   |
| REP/166<br>(check<br>2020 –<br>REP/059<br>and 2021<br>reps) | Surrey<br>County<br>Council |                             | Consultation on the draft Submission Crawley Borough Local Plan Thank you for consulting Surrey County Council (SCC) on the draft Submission Crawley Borough Local Plan. We previously responded by letter, dated 2 March 2020, to the consultation on the initial Regulation 19 Local Plan Review and by letter dated, 30 June 2021, to the second stage of Regulation 19 Consultation. Our earlier comments related to minerals and waste, education, and highways. This is an officer response, and our comments are set out below in relation to the council's role as the Education Authority, the Highways Authority and the Minerals and Waste Planning Authority for Surrey.   |
|   |                             |                             | Suggested Modifications:   |
| REP/166<br>(check<br>2020 –<br>REP/059<br>and 2021<br>reps) | Surrey<br>County<br>Council | IN1 IN2 Infrastructure Plan | Education As we said in our June 2021 comments secondary school provision is constrained within the areas of Surrey closest to the border with Crawley and one of the closest Surrey Secondary Schools, Oakwood School in Horley, does not have the capacity to take additional pupils from Crawley. Oakwood School has been expanded to 11 forms of entry - 330 places (since 2021) and it is very unlikely to be able to expand further. We are in discussion with colleagues in West Sussex Education place planning about the problem of lack of secondary places in the wider area.  In addition, we are expecting demand for primary places in Horley to exceed supply and will mitigate this by adding a bulge class to at least one primary school as well as allocating children to travel to schools north of the Horley area. |
|   |                             |                             | Suggested Modifications:   |

| Ref. No.  | Respondent                  | Policy/<br>Para                           | Comments   |
|---|-----------------------------|---|--|
| REP/166<br>(check<br>2020 –<br>REP/059<br>and 2021<br>reps) | Surrey<br>County<br>Council | H2 (Tinsley<br>Lane)<br>Local Plan<br>Map | Minerals and Waste SCC previously provided comments regarding the consultation on the initial Regulation 19 Local Plan Review in March 2020. SCC reiterate our support for Policy H2: Key Housing Sites, which relates to development at Tinsley Lane, Three Bridges, adjacent to the Crawley Goods Yard safeguarded minerals site. This policy states that development on the proposed housing site must be designed to minimise potential future conflicts and constraints on the function of the adjacent safeguarded minerals site. This is supported, as the continued operation of this facility will help to ensure that Surrey and the wider South East is supplied with necessary construction aggregates. We note that the Crawley Goods Yard is also included within the Local Plan map.  Suggested Modifications:  |
| REP/166<br>(check<br>2020 –<br>REP/059<br>and 2021<br>reps) | Surrey<br>County<br>Council | 17.2<br>17.4<br>17.5<br>ST1               | Highways SCC welcomes the assertion that existing transport infrastructure should be enhanced with active travel and public transport facilities to encourage use of non car modes of transport. It is mentioned in paragraph 17.2 that the Borough of Crawley would work closely with West Sussex County Council and National Highways. Where there are impacts across the county boundary this could include a commitment to work with Surrey Highways.  It is noted in the key issues in paragraph 17.4 that Crawley's population is still growing, two new neighbourhoods are being added to the town and additional housing sites are proposed along with growth in employment and anticipated growth at Gatwick Airport. This growth should be supported with active travel and public transport modes with no direct access from the developments to the A23 and A217 heading north to Surrey.  It is acknowledged in paragraph 17.5 that the location of development is crucial and that developments in sustainable locations would be able to meet travelling needs by active and travel modes suggesting that such development would be preferable. This is welcome as this would reduce reliance on motorised forms of transport and therefore traffic heading north into Surrey.  It is welcome that Policy ST1 would prioritise active and public transport modes of travel in new development and that walking and cycling infrastructure forming part of the development is in place and usable at the point of first occupation. This would encourage the use of non car modes of transport which could mitigate the impact of increased motor traffic heading north in Surrey. In developments that generate significant amounts of travel it would be necessary for developers to contribute to active and public transport infrastructure.  Suggested Modifications: |
| Thames  | Water Utiliti               | ies Limited                               |  |
| REP/005<br>(2023)   | Thames<br>Water             | DD1                                       | Where any proposed development is within 800m of Crawley Sewage Works, the developer or local authority should liaise with Thames Water to consider whether an odour impact assessment is required as part of the promotion of the site and potential planning application submission. The odour impact assessment would determine whether the proposed development would result in adverse amenity impact for new occupiers, as those new occupiers would be located in closer proximity to a sewage treatment works.   |

| Ref. No.          | Respondent      | Policy/<br>Para            | Comments   |
|-------------------|-----------------|----------------------------|--|
|                   |                 |                            | Paragraph 174 of the NPPF, February 2021, sets out that: "Planning policies and decisions should contribute to and enhance the natural and local environment by:e) preventing new and existing development from contributing to, being put at unacceptable risk from, or being adversely affected by, unacceptable levels of soil, air, water or noise pollution or land instability. Development should, wherever possible, help to improve local environmental conditions such as air and water quality, taking into account relevant information such as river basin management plans"  Paragraph 185 goes on to state: "Planning policies and decisions should also ensure that new development is appropriate for its location taking into account the likely effects (including cumulative effects) of pollution on health, living conditions and the natural environment, as well as the potential sensitivity of the site or the wider area to impacts that could arise from the development"  The online PPG states at Paragraph: 005 Reference ID: 34-005-20140306 that: "Plan-making may need to consider:whether new development is appropriate near to sites used (or proposed) for water and wastewater infrastructure (for example, odour may be a concern)"  The odour impact study would establish whether new resident's amenity will be adversely affected by the sewage works and it would set the evidence to establish an appropriate amenity buffer.  Suggested Modifications:  On this basis, text similar to the following should be incorporated into the Local Plan: "When considering sensitive development, such as residential uses, close to the Sewage Treatment Works, a technical assessment should be undertaken by the developer or by the Council. The technical assessment should be undertaken in consultation with Thames Water. The technical assessment should confirm that either: (a) there is no adverse amenity impact on future occupiers of the proposed development or; (b) the development can be conditioned and mitigated to ensure that any potential |
| REP/005<br>(2023) | Thames<br>Water | DD4<br>Para 5.37 &<br>5.44 | We support the reference to taking account of existing sewerage and water infrastructure when planting trees. Thames Water recognises the environmental benefits of trees and encourages the planting of them. However, the indiscriminate planting of trees and shrubs can cause serious damage to the public sewerage system and water supply infrastructure. In order for the public sewers and water supply network to operate satisfactorily, trees, and shrubs should not be planted over the route of the sewers or water pipes.  Suggested Modifications:  |
| REP/005<br>(2023) | Thames<br>Water | IN1<br>8.10                | As you will be aware, Thames Water are the statutory sewerage undertaker for the Borough.  We support Policy IN1 and paragraph 8.10 in principle, but consider that there should be specific mention in the Policy to wastewater/sewerage infrastructure, similar to the separate policy IN3 on telecommunications.  Thames Water seeks to co-operate and maintain a good working relationship with local planning authorities in its area and to provide the support they need with regards to the provision of water supply and sewerage/wastewater treatment infrastructure. A key sustainability objective for the preparation of Local Plans and Neighbourhood Plans should be for new development to be co-ordinated with the infrastructure it demands and to take into account the capacity of existing infrastructure. Paragraph 20 of the revised National Planning Policy Framework (NPPF), 2021, states: "Strategic policies should set out an overall   |

| Ref. No. | Respondent | Policy/ | Comments  |
|----------|------------|---------|---|
|          |            | Para    |   |
|          |            |         | strategy for the pattern, scale and quality of development, and make sufficient provision for infrastructure for waste  |
|          |            |         | management, water supply, wastewater"   |
|          |            |         | Paragraph 11 states: "Plans and decisions should apply a presumption in favour of sustainable development. For plan-making this means that:   |
|          |            |         | a) all plans should promote a sustainable pattern of development that seeks to: meet the development needs of their area; align growth and infrastructure; improve the environment; mitigate climate change (including by making effective use of land in urban areas) and adapt to its effects"  |
|          |            |         | Paragraph 28 relates to non-strategic policies and states: "Non-strategic policies should be used by local planning authorities and communities to set out more detailed policies for specific areas, neighbourhoods or types of development. This can include allocating sites, the provision of infrastructure"   |
|          |            |         | Paragraph 26 of the revised NPPF goes on to state: "Effective and on-going joint working between strategic policy-making authorities and relevant bodies is integral to the production of a positively prepared and justified strategy. In particular, joint working should help to determine where additional infrastructure is necessary"   |
|          |            |         | The web based National Planning Practice Guidance (NPPG) includes a section on 'water supply, wastewater and water quality' and sets out that Local Plans should be the focus for ensuring that investment plans of water and sewerage/wastewater companies align with development needs. The introduction to this section also sets out that "Adequate water and wastewater infrastructure is needed to support sustainable development" (Paragraph: 001, Reference ID: 34-001-  |
|          |            |         | 20140306).  It is important to consider the net increase in wastewater and water supply demand to serve the development and also any impact that developments may have off site, further down the network. The Neighbourhood Plan should therefore seek to ensure that there is adequate wastewater and water supply infrastructure to serve all new developments. Thames Water will work with developers and local authorities to ensure that any necessary infrastructure reinforcement is delivered ahead of the occupation of development. Where there are infrastructure constraints, it is important not to under estimate the time required to deliver necessary infrastructure. For example: local network upgrades take around 18 months and Sewage Treatment & Water Treatment Works upgrades can take 3-5 years.   |
|          |            |         | The provision of water treatment (both wastewater treatment and water supply) is met by Thames Water's asset plans and from the 1st April 2018 network improvements will be from infrastructure charges per new dwelling.  From 1st April 2018, the way Thames Water and all other water and wastewater companies charge for new connections has changed. The economic regulator Ofwat has published new rules, which set out that charges should reflect: fairness and affordability; environmental protection; stability and predictability; and transparency and customer-focused service.  The changes mean that more of Thames Water's charges will be fixed and published, rather than provided on application, enabling you to estimate your costs without needing to contact us. The services affected include new water connections, lateral drain connections, water mains and sewers (requisitions), traffic management costs, income offsetting and infrastructure charges. |
|          |            |         | Thames Water therefore recommends that developers engage with them at the earliest opportunity (in line with paragraph 26 of the revised NPPF) to establish the following:  - The developments demand for water supply infrastructure;  |

| Ref. No.          | Respondent      | Policy/<br>Para | Comments  |
|-------------------|-----------------|-----------------|---|
|                   |                 | Para            | The developments demand for Sewage/Wastewater Treatment and network infrastructure both on and off site and can it be met; and The surface water drainage requirements and flood risk of the development both on and off site and can it be met. Thames Water offer a free Pre-Planning service which confirms if capacity exists to serve the development or if upgrades are required for potable water, waste water and surface water requirements: Thames Water offer a free Pre-Planning service which confirms if capacity exists to serve the development or if upgrades are required for potable water, waste water and surface water requirements: <a href="https://www.thameswater.co.uk/developers/larger-scale-developments/planning-your-development/water-and-wastewater-capacity">https://www.thameswater.co.uk/developers/larger-scale-developments/planning-your-development/water-and-wastewater-capacity</a> Suggested Modifications:  Addition to Policy IN1: "The Local Planning Authority will seek to ensure that there is adequate water and wastewater/sewerage infrastructure to serve all new developments. Developers are encouraged to contact the water/waste water company as early as possible to discuss their development proposals and intended delivery programme to assist with identifying any potential water and wastewater network reinforcement requirements. Where there is a capacity constraint the Local Planning Authority will, where appropriate, apply phasing conditions to any approval to ensure that any necessary infrastructure upgrades are delivered ahead of the occupation of the relevant phase of development."  It would also be helpful to amend the supporting paragraph 8.10 to refer to the Thames Water free Pre-Planning service which confirms if capacity exists to serve the development or if upgrades are required for potable water, waste water and surface water requirements. Details on Thames Water's free pre planning service are available at: https://www.thameswater.co.uk/developers/larger-scale-developments/planning-your-developme |
| REP/005<br>(2023) | Thames<br>Water | IN2             | Local Plans should consider the requirements of the water companies for land to enable them to meet the demands that will be placed upon them as recognised in paragraph 8.10 This is necessary because it will not be possible to identify all the water and wastewater/sewerage infrastructure required over the plan period due to the way water companies are regulated and plan in 5 year periods (AMPs). Thames Water are currently in the AMP7 period which runs from 1st April 2020 to 31st March 2025 and does not therefore cover the whole Local Plan period. AMP8 will cover the period from 1st April 2025 to 31st March 2030.  Suggested Modifications:  Addition to Policy IN2: "The development or expansion of waste water facilities will normally be permitted, either where needed to serve existing or proposed development in accordance with the provisions of the Development Plan, or in the interests of long term waste water management, provided that the need for such facilities outweighs any adverse land use or environmental impact that any such adverse impact is minimised."  |
| REP/005<br>(2023) | Thames<br>Water | GAT2            | We support the deletion the Gatwick Airport Safeguarded Land policy.  The previous safeguarded area includes Thames Water's Crawley Sewage Works and therefore provided uncertainty in relation to future upgrades at the sewage works.  There are currently no approved plans for an additional runway at Gatwick Airport and this does not form part of the Government's Aviation Strategy and therefore we agree the safeguarding should be removed.  Suggested Modifications:   |

| Ref. No.          | Respondent      | Policy/<br>Para | Comments   |
|-------------------|-----------------|-----------------|--|
| REP/005<br>(2023) | Thames<br>Water | H2              | The information contained within the new Local Plan will be of significant value to Thames Water as we prepare for the provision of future infrastructure.  The attached table provides Thames Water's site specific comments from desktop assessments on sewerage/waste water network and waste water treatment infrastructure in relation to the proposed sites. We are also engaged in the Gatwick water cycle study. More detailed comments will follow / supersede these in the Gatwick water cycle study. Early engagement between the developers and Thames Water would be beneficial to understand:  • What drainage requirements are required on and off site  • Clarity on what loading/flow from the development is anticipated As recognised at Paragraph 8.10 of the draft Local Plan, it should be noted that in the event of an upgrade to our sewerage network assets being required, up to three years lead in time is usual to enable for the planning and delivery of the upgrade. As a developer has the automatic right to connect to our sewer network under the Water Industry Act we may also request a drainage planning condition if a network upgrade is required to ensure the infrastructure is in place ahead of occupation of the development. This will avoid adverse environmental impacts such as sewer flooding and / or water pollution. Wastewater/Sewage Treatment Works upgrades take longer to design and build. Implementing new technologies and the construction of a major treatment works extension or new treatment works could take up to ten years to plan, design, obtain approvals and build.  In relation to Gatwick Airport, Thames Water have had a number of constructive meetings with Gatwick Airport Company. Work to understand what network and process upgrades will be required to continue to serve the single runway operation have been included in our assumption to serve Crawley's local plan along with housing and other employment proposals. We have however not considered the impact of a second runway at Gatwick and discussion continue with the o |
| REP/005<br>(2023) | Thames<br>Water | EP1             | Need to make reference to any site specific sewerage/wastewater infrastructure concerns  We support Policy EP1 part iv) in particular as this is in line with our previous representations.  With regard to surface water drainage it is the responsibility of the developer to make proper provision for drainage to ground, watercourses or surface water sewer. It is important to reduce the quantity of surface water entering the sewerage system in order to maximise the capacity for foul sewage to reduce the risk of sewer flooding.  Limiting the opportunity for surface water entering the foul and combined sewer networks is of critical importance to Thames Water. Thames Water have advocated an approach to SuDS that limits as far as possible the volume of and rate at which surface water enters the public sewer system. By doing this, SuDS have the potential to play an important role in helping to ensure the sewerage network has the capacity to cater for population growth and the effects of climate change.  SuDS not only help to mitigate flooding, they can also help to: improve water quality; provide opportunities for water efficiency; provide enhanced landscape and visual features; support wildlife; and provide amenity and recreational benefits. We therefore also support Policy EP1 part iii) in particular.   |

| Ref. No. | Respondent                     | Policy/<br>Para | Comments   |
|----------|--------------------------------|-----------------|--|
|          |                                |                 | In relation to flood risk, the National Planning Practice Guidance (NPPG) states that a sequential approach should be used by local planning authorities in areas known to be at risk from forms of flooding other than from river and sea, which includes "Flooding from Sewers".  When reviewing development and flood risk it is important to recognise that water and/or sewerage infrastructure may be required to be developed in flood risk areas. By their very nature water and sewage treatment works are located close or adjacent to rivers (to abstract water for treatment and supply or to discharge treated effluent). It is likely that these existing works will need to be upgraded or extended to provide the increase in treatment capacity required to service new development. Flood risk sustainability objectives should therefore accept that water and sewerage infrastructure development may be necessary in flood risk areas.  Flood risk policies should also make reference to 'sewer flooding' and an acceptance that flooding can occur away from the flood plain as a result of development where off site sewerage infrastructure and capacity is not in place ahead of development.  Suggested Modifications: |
| Wealde   | n District Cou                 | uncil           | <u> </u>   |
| REP/159  | Wealden<br>District<br>Council | EC1             | Strategic Employment Matters It is noted that Strategic Policy EC1: Sustainable Economic Growth of the draft Crawley Borough Council Local Plan confirms that there is need for a minimum of 26.2 hectares of new business land in the borough over the Plan period, which will be partly be met by opportunities identified in the Council's Employment Land Trajectory and a new allocation under Strategic Policy EC4: Strategic Employment Location, referred to as Gatwick Green, that will provide a minimum of 13.73 hectares of new industrial land (predominantly Use Class B8). If the new allocation proceeds, CBC will be able meet its identified employment floorspace needs in full. This is fully supported by WDC and will make the best use of existing brownfield sites (with the exception of 'Gatwick Green') within a sustainable town and will ensure that residents within the town have further opportunities to work in close proximity to where they live, reducing the need to travel.  Suggested Modifications:   |
| DED/450  | 10/                            | 114             |  |
| REP/159  | Wealden<br>District<br>Council | H1              | Wealden District Council Response to Crawley Borough Submission draft Local Plan 2024 – 2040 (Regulation 19) Thank you for your invitation to make a representation on the Crawley Borough Council Local Plan Consultation Draft (Spring 2023) under regulation 19 of the Town and Country Planning (Local Planning) (England) Regulations 2012 as amended that has been published for a six-week period between Tuesday 9 May until Tuesday 20 June 2023. The officer comments below have been endorsed by the Cabinet Member for Planning and Development. Strategic Housing Matters We note that the draft Crawley Borough Council Local Plan sets out a local housing need figure calculated via the 'standard method' under the National Planning Policy Framework (NPPF) of 755 dwellings per annum (dpa) equating to 12,080 homes over the Local Plan period (2024-2040). The draft Crawley Borough Council Local Plan at Strategic Policy H1: Housing Provision, identifies housing sites to deliver a minimum of 5,030 (net) dwellings in the administrative boundary of the borough  |

| Ref. No. | Respondent | Policy/ | Comments   |
|----------|------------|---------|--|
|          |            | Para    |  |
|          |            | Para    | (this equates to 42% of its housing need), meaning there will be an unmet housing need of approximately 7,050 dwellings, arising from Crawley over the Plan period. The policy goes on to state that: 'the council will continue to work closely with its neighbouring authorities, particularly those which form the Northern West Sussex Housing Market Area, in exploring opportunities and resolving infrastructure and environmental constraints in order to meet this need in sustainable locations. This will include continued assessment of potential urban extensions to Crawley'.  At this stage, it is not clear from the draft Crawley Borough Council Local Plan as to how it may address this issue of unmet housing need and how any identified unmet housing needs might be met across the wider sub-region. This issue is defined clearly within paragraph 26 of the NPPF and states that joint working should help determine whether development needs that cannot be met wholly within a particular plan area could be met elsewhere.  Paragraphs 12.17 to 12.23 of the draft Crawley Borough Council Local Plan does outline potential key considerations for urban extensions at Crawley and the criteria for when such extensions would be supported. It is noted that such extensions will likely be outside of Crawley Borough Council (CBC) administrative area and will therefore be subject to further discussion with neighbouring local planning authorities, particularly Horsham District Council and Mid Sussex District Council who also form part of the Northern West Sussex Housing Market Area (HMA).  WDC supports Strategic Policy H1: Housing Provision in that it confirms that the Council will continue to work closely with its 'neighbouring authorities', particularly those that form the Northern West Sussex HMA, in exploring opportunities and resolving infrastructure and environmental constraints in order to meet this need in sustainable locations, including urban extensions to Crawley. WDC agrees that this is likely to be the most sustainable and appropriat |
|          |            |         | Housing Market Area (HMA)  The latest Local Housing Needs Assessment (LHNA)1 for Wealden concludes that Wealden District is overlapped by a number of different HMAs, which cross and fall within the district boundary in several locations. In terms of the LHNA conclusions, it is only suggested that a small, predominantly rural part of Wealden (incorporating Forest Row) to the northwest of the district overlaps with the Northern West Sussex HMA and this HMA only incorporates 6% of Wealden's own population or around 2% of the overall HMA population.  The latest information on the HMA for Crawley Borough Council was identified in the Northern West Sussex Strategic Housing Market Assessment (November, 2019)2 document and confirms that evidence continues to support the definition of a Northern West Sussex HMA which is comprised, as a best fit to local authority boundaries, of Crawley, Horsham and Mid Sussex. It is recognised however that there is some evidence of an overlap with other local authorities, albeit Wealden is not specifically defined in this study, and this more relates to Surrey authorities to the north and the Coastal West Sussex HMA (that incorporates parts of Lewes District and Mid Sussex District) to the south.   |

| Ref. No. | Respondent | Policy/ | Comments  |
|----------|------------|---------|---|
|          |            | Para    |   |
|          |            |         | Given the above, the evidence shows a limited interaction between Wealden District and Crawley Borough in terms of those linkages. In addition, the administrative boundary of CBC is not shared with that of WDC and it is considered that the linkages shown in Wealden's LHNA with the Northern West Sussex HMA are likely to stem from Mid Sussex District (particularly, East Grinstead) rather than Crawley.  |
|          |            |         | As noted above, the overlap with Northern West Sussex HMA in Wealden is limited to a rural area that incorporates Forest Row, and whilst not wishing to pre-empt the Local Plan process, it is considered that there will likely be only very limited opportunities for further growth, given the constraints in that location that includes the High Weald AONB, flood risk and the Ashdown Forest SPA. The growth of other sustainable settlements within the south of Wealden District, such as Uckfield, Hailsham or other settlements on the outskirts of Eastbourne all fall outside of the Northern West Sussex HMA. Given this, any growth in these locations are unlikely to fulfil the housing needs of CBC specifically.  Sustainability of New Development  |
|          |            |         | Paragraph 73 of the NPPF (July, 2021) states that 'the supply of large numbers of new homes can often be best achieved through planning for larger scale development, such as new settlements or significant extensions to existing villages and towns, provided they are well located and designed, and supported by the necessary infrastructure and facilities (including a genuine choice of transport modes)'. Paragraph 105 of the NPPF (July, 2021) states that 'significant development should be focused on locations which are or can be made sustainable, through limiting the need to travel and offering a genuine choice of transport modes'. Given our comments earlier regarding the constraints of Forest Row (which is located within the Northern West Sussex HMA), it is considered, on sustainability grounds alone, it would be better to address unmet development needs of CBC within and/or adjacent to large regional centres such as Crawley, where jobs, sustainable transport links and retail are largely located. This would be in line with national planning policy on this matter. Substantial development away from these areas, particularly within the High Weald AONB designation, in a rural area, would be considerably less sustainable and may exacerbate existing outcommuting patterns from Wealden District. |
|          |            |         | Infrastructure WDC, as part of its local plan process will also need to consider its existing infrastructure constraints and to test how and where we can accommodate growth, including the strategic road network. It is not yet known whether WDCs own development needs can be met through its existing infrastructure and/or what new infrastructure is required to deliver growth in the longer term.  |
|          |            |         | As part of our local plan production, we are working with East Sussex County Council and other local authority partners (Eastbourne, Rother, the South Downs National Park Authority, Lewes and Hastings) to test growth options, specifically in relation to existing road networks. A countywide transport model is currently being devised for this purpose. We will also need to consider as part of our growth strategy whether an offline A27 is required to support growth. RIS2 was published in March 2020 and identifies further work that will be undertaken in order to progress developing proposals for the A27 between Lewes and Polegate as a potential pipeline scheme for construction between 2025 and 2030. We will need further clarification as to the potential of this scheme in order to inform housing delivery and options for delivery. In the meantime, we are waiting to hear the outcome of a Major Road Network (MRN) bid to support the delivery of a number of junction improvements for the A22/A27 to facilitate growth. We hope to know more on this shortly.  |

| Ref. No.          | Respondent                       | Policy/<br>Para                 | Comments   |
|-------------------|----------------------------------|---------------------------------|--|
|                   |                                  |                                 | Turning to the specific request, WDC is clear that given the geography of the Northern West Sussex HMA and the physical distance from Crawley, the options for WDC to take some or all of this unmet housing need would be less sustainable than the alternative of delivering this growth either within the CBC area or its adjoining authorities. Put simply, any solution would either be to build in a rural part of Wealden District in an unsustainable location, within the High Weald AONB, or to seek to build outside the small, shared element of the HMA, thereby not meeting the needs of CBC residents.  Suggested Modifications:  |
| West Su           | ssex County                      | Council                         |  |
| REP/032<br>(2023) | West Sussex<br>County<br>Council | IN1 (Viability<br>Assessment)   | Policy IN1 (Infrastructure Provision) is worded flexibly to secure CIL contributions or S106 for the funding of education infrastructure.  WSCC would like to withdraw its previous comment (from 2021) in relation to the 'Whole Plan Policies and Community Infrastructure Levy Viability Assessment' (March 2021). The Viability Assessment update (December 2022) clarifies that, there is the possibility of s106 monies for education and other infrastructure being appropriate outside of the scope of CIL but no such strategic scale/neighbourhood-level development is currently proposed in the local plan and therefore this scenario is unlikely and unforeseeable.  Suggested Modifications:  |
| REP/032<br>(2023) | West Sussex<br>County<br>Council | OS3                             | WSCC wish to withdraw their previous comments in relation to Policy OS3 as the policy is now more positively worded, referring to 'enhancing' Public Rights of Way in accordance with the NPPF.  Suggested Modifications:  |
| REP/032<br>(2023) | West Sussex<br>County<br>Council | IN1<br>(Infrastructure<br>Plan) | The County Council considers the level of information currently available on the arrangements for delivery of the transport mitigation to be insufficient to demonstrate deliverability. Therefore, the Local Plan, as a whole, is not yet considered to be effective or compliant with Paragraphs 11, 16 and 106 of the NPPF. WSCC therefore maintains a holding objection to the Local Plan and will continue to work with Crawley Borough Council to consider if this objection can be withdrawn. The transport study identifies a package of highways mitigation and sustainable transport schemes in the Borough to mitigate planned development. The County Council's experience is that it is unlikely that schemes will be fully funded using developer contributions (because doing so would not be compliant with the CIL regulations), so delivery of these schemes will be partially dependent on securing funding from central Government or other sources that is not guaranteed. The Infrastructure Plan currently fails to identify the scheme-specific requirements for additional funding and the overall scale of additional funding required.  For this reason, it is unclear how the transport mitigation measures, identified through the transport study, will be funded and the extent to which they will rely on non-development related sources. It is considered that the Infrastructure Plan should explain how sustainable transport infrastructure schemes and measures can potentially be funded as well as information on the rationale, phasing, cost and delivery arrangements. However, it is recognised that there will be some gaps in the information, due to schemes being at an early stage particularly those that are needed towards the end of the plan period. |

| Ref. No.          | Respondent                       | Policy/<br>Para               | Comments   |
|-------------------|----------------------------------|-------------------------------|--|
|                   |                                  |                               | Therefore, we request further information/wording is provided in the Infrastructure Plan and Policy IN1 (Infrastructure Provision) to identify how the Council will work with key delivery partners to prioritise schemes and secure additional funding and delivery of the transport mitigation required over the plan period to ensure the plan is effective.  In order to address this issue, the above should be reflected in policy. Additional wording could be included in Policy IN1 (Infrastructure Provision) to explain that CIL will be used to contribute towards the cost of improvements to mitigation measures in the Infrastructure Plan and that new development may also be required to deliver or contribute towards specific improvements directly related to the development. The Policy could explain that in order to deliver the transport mitigation requirements the Council will work proactively with National Highways, West Sussex County Council, other transport and service providers and developers to provide a better integrated transport network and to improve accessibility to key services and facilities. Also, that opportunities to secure funding to implement the package of improvements (set out in the Infrastructure Plan) will be maximised by working proactively with government agencies including National Highways, other |
|                   |                                  |                               | public sector organisations and private investors.  Suggested Modifications: It is considered that the Infrastructure Plan should explain how sustainable transport infrastructure schemes and measures can potentially be funded as well as information on the rationale, phasing, cost and delivery arrangements. However, it is recognised that there will be some gaps in the information, due to schemes being at an early stage particularly those that are needed towards the end of the plan period. Therefore, we request further information/wording is provided in the Infrastructure Plan and Policy IN1 (Infrastructure Provision) to identify how the Council will work with key delivery partners to prioritise schemes and secure additional funding and delivery of the transport mitigation required over the plan period to ensure the plan is effective.  In order to address this issue, the above should be reflected in policy. Additional wording could be included in Policy IN1  |
|                   |                                  |                               | (Infrastructure Provision) to explain that CIL will be used to contribute towards the cost of improvements to mitigation measures in the Infrastructure Plan and that new development may also be required to deliver or contribute towards specific improvements directly related to the development. The Policy could explain that in order to deliver the transport mitigation requirements the Council will work proactively with National Highways, West Sussex County Council, other transport and service providers and developers to provide a better integrated transport network and to improve accessibility to key services and facilities. Also, that opportunities to secure funding to implement the package of improvements (set out in the Infrastructure Plan) will be maximised by working proactively with government agencies including National Highways, other public sector organisations and private investors.   |
| REP/032<br>(2023) | West Sussex<br>County<br>Council | IN1 (Viability<br>Assessment) | Policy IN1 (Infrastructure Provision) is worded flexibly to secure CIL contributions or S106 for the funding of education infrastructure.  WSCC would like to withdraw its previous comment (from 2021) in relation to the 'Whole Plan Policies and Community Infrastructure Levy Viability Assessment' (March 2021). The Viability Assessment update (December 2022) clarifies that, there is the possibility of s106 monies for education and other infrastructure being appropriate outside of the scope of CIL but no such strategic scale/neighbourhood-level development is currently proposed in the local plan and therefore this scenario is unlikely and unforeseeable.  Suggested Modifications:  |

| Ref. No.          | Respondent                       | Policy/<br>Para        | Comments   |
|-------------------|----------------------------------|------------------------|--|
| REP/032           | West Sussex                      | IN2                    |  |
| (2023)            | County<br>Council                | 8.14                   | Suggested Modifications: Supporting Text It is recommended that paragraph 8.14 is amended from 6-8FE to 4-6FE to reflect the latest wording in the Infrastructure Plan in relation to the need for additional forms of entry at secondary school level during the course of the Local Plan.  |
| REP/032<br>(2023) | West Sussex<br>County<br>Council | Infrastructure<br>Plan | Suggested Changes to Infrastructure Plan Cycling and Walking strategy The Crawley LCWIP sets out the ambition to develop a network of active travel routes across the Borough, which provides a strong basis on which to identify priorities to support planned development. However, the LCWIP does not currently include a clear set of priorities linked to planned development or specific proposals to connect the network to development sites identified in the LP. Policy ST1 in the local plan highlights the necessity of cycling and walking to major developments without clearly specifying the priorities i.e. the routes/schemes that are needed to help mitigate planned development. An assessment of Crawley Housing Trajectory suggests that in the first five years of the Plan Period, the Forge Wood Development and routes that would connect it to key destinations are likely to be important.  Suggested Modifications:  |
|                   |                                  |                        | To address these points, it is recommended that CBC identify short term (i.e. to be progressed in the first five years) active travel priorities and phasing (where possible) linked to delivery of development sites in the Infrastructure Plan. This would help to deliver the 9% reduction in car mode share that has been assumed in the Crawley Transport Study draft 2022. Just as recommended above for the cycling and walking schemes, it is recommended that the CBC Infrastructure Plan classifies the schemes listed in its current findings section page 45 according to short terms, mid-terms, and long terms throughout the designated Infrastructure plan period i.e. 2024- 2040. It is also recommended to provide greater certainty for schemes to be delivered in the short term as the plan will be reviewed every 5 years in accordance with the CBC housing development trajectory.  The Kilnwood Vale development is not dependent on provision of a new railway station on the Arun Valley Line and in effect such a station would only be 1km away from the Faygate station. Furthermore, the station which is described in the Infrastructure Plan does not feature within the WSTP; As it has proved difficult to demonstrate that there is a business case for such a scheme, CBC should consider removing this scheme from the Infrastructure Plan to manage stakeholder expectations. |
| REP/032<br>(2023) | West Sussex<br>County<br>Council | Infrastructure<br>Plan | Education (Early Years) It is recommended that the Infrastructure Plan makes reference to the need to be flexible and updated as a result of changes to the local authority statutory duties around Early Years and Childcare which were announced in the spring budget (Early education entitlements and funding update: March 2023 - GOV.UK (www.gov.uk)). These changes will considerably increase the demand for funded places, starting from April 2024 and may increase the requirement for provision of places for Early Years  Suggested Modifications:  |
| REP/032<br>(2023) |                                  | IN1                    | The County Council considers the level of information currently available on the arrangements for delivery of the transport mitigation to be insufficient to demonstrate deliverability. Therefore, the Local Plan, as a whole, is not yet considered to be  |

| Ref. No. | Respondent                       | Policy/<br>Para        | Comments  |
|----------|----------------------------------|------------------------|---|
|          | West Sussex<br>County<br>Council | Infrastructure<br>Plan | effective or compliant with Paragraphs 11, 16 and 106 of the NPPF. WSCC therefore maintains a <b>holding objection</b> to the Local Plan and will continue to work with Crawley Borough Council to consider if this objection can be withdrawn. The transport study identifies a package of highways mitigation and sustainable transport schemes in the Borough to mitigate planned development. The County Council's experience is that it is unlikely that schemes will be fully funded using developer contributions (because doing so would not be compliant with the CIL regulations), so delivery of these schemes will be partially dependent on securing funding from central Government or other sources that is not guaranteed. The Infrastructure Plan currently fails to identify the scheme-specific requirements for additional funding and the overall scale of additional funding required.  For this reason, it is unclear how the transport mitigation measures, identified through the transport study, will be funded and the extent to which they will rely on non-development related sources. It is considered that the Infrastructure Plan should explain how sustainable transport infrastructure schemes and measures can potentially be funded as well as information on the rationale, phasing, cost and delivery arrangements. However, it is recognised that there will be some gaps in the information, due to schemes being at an early stage particularly those that are needed towards the end of the plan period. Therefore, we request further information/wording is provided in the Infrastructure Plan and Policy IN1 (Infrastructure Provision) to identify how the Council will work with key delivery partners to prioritise schemes and secure additional funding and delivery of the transport mitigation required over the plan period to ensure the plan is effective.  In order to address this issue, the above should be reflected in policy. Additional wording could be included in Policy IN1 (Infrastructure Provision) to explain that CIL will be used to contribute toward |
|          |                                  |                        | Suggested Modifications:  It is considered that the Infrastructure Plan should explain how sustainable transport infrastructure schemes and measures can potentially be funded as well as information on the rationale, phasing, cost and delivery arrangements. However, it is recognised that there will be some gaps in the information, due to schemes being at an early stage particularly those that are needed towards the end of the plan period. Therefore, we request further information/wording is provided in the Infrastructure Plan and Policy IN1 (Infrastructure Provision) to identify how the Council will work with key delivery partners to prioritise schemes and secure additional funding and delivery of the transport mitigation required over the plan period to ensure the plan is effective.  In order to address this issue, the above should be reflected in policy. Additional wording could be included in Policy IN1 (Infrastructure Provision) to explain that CIL will be used to contribute towards the cost of improvements to mitigation measures in the Infrastructure Plan and that new development may also be required to deliver or contribute towards specific improvements directly related to the development. The Policy could explain that in order to deliver the transport mitigation  |

| Ref. No.          | Respondent                       | Policy/<br>Para   | Comments   |
|-------------------|----------------------------------|---|--|
|                   |                                  |   | requirements the Council will work proactively with National Highways, West Sussex County Council, other transport and service providers and developers to provide a better integrated transport network and to improve accessibility to key services and facilities. Also, that opportunities to secure funding to implement the package of improvements (set out in the Infrastructure Plan) will be maximised by working proactively with government agencies including National Highways, other public sector organisations and private investors.   |
| REP/032           | West Sussex                      | Minerals and  | Minerals and Waste   |
| (2023)            | County<br>Council                | Waste   | Reference to the West Sussex Joint Minerals Local Plan, 2018 (Partial Review 2021) and the West Sussex Waste Local Plan (2014) as forming part of the development plan for Crawley Borough should be included in the Planning Policy Context. It is  |
|                   | Countries                        | 9.51  | noted that reference to the West Sussex Joint Minerals Local Plan in (new para. 9.51) has been amended to since our previous comments but this has not been amended in Appendix B. para. 9.46 (new para. 9.51) and Appendix.   |
|                   |                                  | EC3   | Suggested Modifications:   |
|                   |                                  | 200   | Paragraph 005 of the Planning Practice Guidance states that; "District Councils show Mineral Safeguarding Areas on their policy maps". The Local Plan map currently does not show the brick clay safeguarding area (including buffer zone) and it is requested that this is included as a modification to the Plan. The safeguarded railhead also includes a buffer zone which does not need to be shown on the Local Plan map. The buffer zone is included in the Mineral Consultation Area (MCA) for consultation purposes only.   |
| REP/032<br>(2023) | West Sussex<br>County<br>Council | Gatwick<br>Airport<br>Runway<br>Project<br>Transport<br>Modelling | Gatwick Northern Runway Project Gatwick Airport Ltd are developing plans to expand the airport by bringing the northern runway into regular use as part of their Northern Runway Project. There is potential for impacts of the project and the Crawley Local Plan to be cumulative and an application for a Development Consent Order for the scheme is imminent, so this could be a topic of discussion at a future examination in public. In order to provide evidence to inform future discussions on cumulative impacts of these schemes on the transport network, the County Council recommends that a sensitivity test is undertaken and included in the evidence base. This would also help to identify projects that could help to mitigate these cumulative impacts such as the Crawley Western Link Road / Multi-modal Transport Link between the A264 and A23. |
|                   |                                  | ST4   | Suggested Modifications:   |
| REP/032<br>(2023) | West Sussex<br>County            | GAT2  | WSCC objected to the previous Regulation 19 consultation (in 2021) due to a conflict between safeguarded land for the potential future additional wide space runway at Gatwick airport and the safeguarded search corridor for a Crawley Western   |
|                   | Council                          | ST4   | Link Road. Further technical work has now taken place and a solution has been found, WSCC would like to withdraw this objection.   |
|                   |                                  |   | Suggested Modifications:   |
| REP/032           | West Sussex                      | GAT2  | WSCC objected to the previous Regulation 19 consultation (in 2021) due to a conflict between safeguarded land for the  |
| (2023)            | County<br>Council                | ST4   | potential future additional wide space runway at Gatwick airport and the safeguarded search corridor for a Crawley Western Link Road. Further technical work has now taken place and a solution has been found, WSCC would like to withdraw this objection.  |
|                   |                                  |   | Suggested Modifications:   |

| Ref. No. | Respondent  | Policy/        | Comments  |
|----------|-------------|----------------|---|
|          |             | Para           |   |
|          |             |                |   |
| REP/032  | West Sussex | Page 298 –     | WSCC Officer response to the Draft Crawley Local Plan 2024-2040 Submission Consultation (June 2023)                         |
| (2023)   | County      | Electric       | This note sets out changes that Crawley Borough Council may wish to take into consideration but do not affect the soundness |
|          | Council     | Vehicle        | of the Local Plan.  |
|          |             | Charging       | Suggested Changes to Local Plan   |
|          |             | Infrastructure | Transport Planning and Policy: Policy on Electric Vehicles  |
|          |             |                | The Local Plan refers to the "Building Regulations Approved Document S: Infrastructure for electric charging vehicles,      |
|          |             |                | DLUHC, 2022" as a professional guidance document. It continues on page 298 to negate the existence of the latter by stating |
|          |             |                | "Until the introduction of national requirements for EV charging infrastructure in new developments, through Building       |
|          |             |                | Regulations or otherwise, provision should be made as follows:  |
|          |             |                | Suggested Modifications:  |
|          |             |                | It is recommended to rephrase the statement as there is an existing national guidance for EV charging infrastructure in new |
|          |             |                | developments since 2022.  |

# Appendix H: Formal Letter to All Neighbouring Authorities to Clarify Crawley Borough Level of Unmet Needs (January 2020)

#### Sent to:

- > Adur and Worthing Councils
- > Arun District Council
- > Brighton and Hove City Council
- > Chichester City Council
- ➤ London Borough of Croydon Council
- > Horsham District Council
- ➤ Lewes and Eastbourne Councils
- ➤ Mid Sussex District Council
- ➤ Mole Valley District Council
- > Reigate and Banstead Borough Council
- > Tandridge District Council

# **Economy & Planning Services**

Contact: Elizabeth Brigden Date: 21 January 2020

Direct Line: 01293 438624 Email: elizabeth.brigden@crawley.gov.uk



By Email Only

Dear Councillor,

# Crawley Borough Local Plan Review 2020 - 2035: Duty to Cooperate

As you may be aware, the Crawley Borough Local Plan Review 2020 – 2035 was approved for publication and submission at the Full Council meeting held on 16 December 2019. The publication consultation will take place for a 6-week period commencing **Monday 20 January until Monday 2 March 2020.** 

The Local Plan has been prepared in the context of substantial, positive, ongoing cross-boundary working carried out over the various functional strategic areas in which Crawley forms part and I acknowledge and thank you for this.

The purpose of this letter is to draw your attention to the critical outcomes of the Crawley Local Plan in relation to meeting Crawley borough's objectively assessed development needs. I invite your comments on the information provided and formally request confirmation of the role your authority is able to play in assisting my council in addressing identified unmet development needs under the Duty to Cooperate provisions.

I have extended the range of this letter to those authorities considered to have some degree of strategic planning relationship with Crawley even where administrative boundaries are not shared.

As has been acknowledged in the currently adopted Local Plan (Crawley 2030), in light of Crawley's tight administrative boundaries, the historic Gatwick Airport 'safeguarded' land for a potential southern runway and physical constraints such as aircraft noise contours, flooding, nature conservation constraints and few infill opportunities due to the age and planned nature of the New Town, there is very limited land within the borough for accommodating further development.

There is already long-established, effective joint working within the Northern West Sussex (NWS) Housing Market Area (HMA). Crawley's unmet housing need established from the adopted Local Plan is being addressed by the combined adopted Local Plans within the NWS HMA. Currently, the adopted Local Plans for Horsham and Mid Sussex are anticipated to provide an additional 3,150 dwellings, predominantly to meet Crawley's unmet needs, above their objectively assessed housing needs, over the period from 2020. However, it is acknowledged that through Local Plan Reviews this is likely to change, particularly as the Standard Method increases the housing needs within these districts above those established in the adopted Plans.

The updated total **unmet need**, calculated for the Local Plan Review, against the assessed needs for both housing and employment, arising from within Crawley over the Plan period (2020 – 2035) is:

- Housing: 5,925 dwellings;
- Employment: a minimum 21ha of land for B Use Classes, based on a continuation of past development levels with a constrained employment land supply.

The following sections of this letter set out a summary of Crawley's position in relation to its housing and employment needs. Comments would be welcomed in relation to whether your authority is in agreement with the conclusions reached.

#### Housing

Crawley's submission Local Plan confirms that the government's Standard Methodology for calculating housing need results in a total housing need for the 15 year plan period (2020-2035) of 11,280 dwellings (based on 752 dwellings per annum).

The draft Local Plan identifies the borough's land supply allows for almost half of this to be met on sites within the borough's administrative boundaries: a minimum totalling 5,355 dwellings (an increase of 549 dwellings since the Regulation 18 Local Plan (July 2019) due to additional sites and increased densities of existing sites following their reassessments). This equates to an annualised average of 357dpa.

However, a stepped trajectory is reflected in the Policy to account for the higher delivery in the early Plan period and the lower anticipated levels towards the end (due to the build out of the last remaining large sites available within the borough):

- Years 1-5 (2020-25): 500dpa
- Years 6-10 (2025-30): 450dpa
- Years 11-15 (2030-35): 121dpa

The council is working hard to maximise capacity within the borough's boundaries, including by introducing extremely high density targets for the Town Centre and accessible locations (Policy CL5) and a series of housing typology policies to positively influence development opportunities within, and immediately beyond, the borough (Policies H3, and H3a-H3g).

This leaves a total unmet need figure of 5,925 dwellings to be accommodated within the wider housing market area, insofar as is consistent with the National Planning Policy Framework and delivery of sustainable development.

In addition to the overall unmet housing needs amount, the 2019 Strategic Housing Market Assessment (SHMA) has considered the needs of specific communities within the borough. This has included:

- · Those who require affordable housing
- Families with children
- Older people
- Students
- People with disabilities
- · People who rent their homes and
- People wishing to commission or build their own homes.

## Affordable Housing:

With particular reference to affordable housing, the SHMA has highlighted a net need for 739 affordable homes per year in Crawley (of which 563 dwellings per year are needed as rented affordable housing). As Crawley is only able to meet approximately 50% of its overall housing needs within the borough, even with the 40% affordable housing requirement established by the Local Plan policy (Policy H5) there will be a significant shortfall of affordable housing.

Therefore, where Crawley's unmet housing needs are being met outside the borough boundary, it is requested discussions can take place to explore and agree mechanisms for opportunities for Crawley's affordable housing needs to similarly be met, including through nomination rights being extended to residents on Crawley's housing register. This is particularly, but not restricted to, where housing needs are being met by developments on Crawley's boundaries.

#### Self and Custom Build Homes:

The SHMA has also highlighted the need for Duty to Cooperate discussions to explore opportunities to meet needs of those who wish to Self- or Custom-Build their own home. As a planned, urban New Town, the potential for meeting the level of development needed is limited within Crawley borough. Also, the high density nature of the majority of Crawley's anticipated delivery, particularly in the Town Centre, is not often appropriate for Self- or Custom-Builders.

The emerging Crawley Borough Local Plan proposes a draft policy approach. However, discussions would be welcomed to consider whether there are opportunities for this to be considered over a wider area (particularly if there are duplicate entries across districts and boroughs).

## **Employment**

In addition to the unmet housing needs, joint working undertaken across Northern West Sussex through the joint commissioning of the recent Economic Growth Assessment (EGA), 2020, has highlighted continued significant anticipated levels of economic growth in the Functional Economic Market Area. Much of the identified growth is associated with the economic strength of Crawley and Gatwick.

The EGA identifies a need for a total of 33 hectares of business land in Crawley over the Plan period, based on a continuation of past development levels which are based on a constrained land supply. As identified by the Employment Land Trajectory, the available business land supply pipeline within Crawley is approximately 12ha, resulting in an outstanding current requirement for 21ha business land.

However, there is potential for a greater level of business growth in Crawley, which uses the 'unconstrained' housing need figure of 752dpa, which identifies a projected B-class business land requirement of 113ha. This level of growth is considered likely to be needed should further major urban extensions to Crawley come forward.

In order to take a proactive approach to addressing economic growth needs in the area, the draft Crawley Local Plan proposes the removal of "safeguarding" of land for a potential southern runway at Gatwick Airport. This land, covering 613ha to the north of Crawley, between the town and the Airport, has instead been designated for an Area Action Plan (AAP).

The AAP will assess the needs for future growth and operational needs of the airport alongside other development needs arising in Crawley, including:

- i. Economic growth;
- ii. Housing (although this will be very limited due to noise constraints from the existing runway);
- iii. Infrastructure;
- iv. Community/recreation facilities; and
- v. Other uses identified through the evidence gathering and consultation on the AAP.

The council is committed to commencing work on the AAP within three months of the adoption of the Local Plan and it may conclude that sites for Strategic Employment Location(s) can be identified within Crawley, should some or all of the AAP land not be required for airport expansion. The AAP will be a future Development Plan Document.

I would welcome a written response from your local authority by **Monday 2 March 2020**, to help formalise the understanding between us with regard to whether your authority is able to assist Crawley in meeting its unmet needs.

Similarly, please let me know if your authority considers there are any other strategic issues not sufficiently covered or ways in which you believe Crawley may be able to assist you in your strategic planning needs.

Please contact me or my officer, Elizabeth Brigden, should you have any questions or require further clarification with any of the content included above.

I look forward to continuing to work with you in the future to seek positive solutions to these challenging strategic issues.

Yours Sincerely,

Cllr. Peter Smith

Cabinet Member for Planning and Economic Development

# Appendix I: Responses from Neighbouring Authorities to Crawley Unmet Needs Letter 2020

- Adur and Worthing Councils (12 February 2020)
- Brighton and Hove City Council (13 February 2020)
- Chichester District Council (24 February 2020)
- Horsham District Council (2 March 2020)
- Mid Sussex District Council (2 March 2020)
- Mole Valley District Council (2 March 2020)
- Reigate and Banstead District Council (2 March 2020)
- Tandridge District Council (3 February 2020)



# Planning and Development

Councillor Peter Smith Crawley Borough Council

By Email to Elizabeth Brigden

Our Ref: JA/MH/lja

Your Ref: 12<sup>th</sup> February 2020

Dear Councillor Smith,

<u>Crawley Borough Local Plan Review – Duty to Co-operate.</u>

Many thanks for your letter dated 21st January 2020.

Thank you for consulting Adur District Council and Worthing Borough Council (Adur and Worthing Councils - AWC). We welcome the progress made on the Crawley Local Plan and acknowledge the considerable efforts made to maximise opportunities to meet development needs in the Borough, as well as the joint working arrangements already in place within the Northern West Sussex Housing Market Area. We note that the Plan seeks to provide a minimum of 5,355 dwellings up to 2035, and that this results in an unmet need of approximately 5,900 dwellings and over 21ha of B class employment land.

As you are probably aware, development opportunities in both Adur and Worthing are highly constrained due to their location between the South Downs National Park and English Channel, and it has previously been accepted that neither authority would be able to meet their own needs.

Although the Adur Local Plan was adopted in December 2017, the adopted target delivers just 54% of the Objectively Assessed Need identified through the Local Plan review (resulting in a shortfall of 3,107 dwellings). As such, Adur district is unable to accommodate unmet need from other authorities. Furthermore, the future review of the Adur Local Plan will, of course, be based on the Standard Methodology, and is likely to result in a further, significant shortfall.

The Draft Worthing Local Plan (Reg 18) published at the end of 2018 reported that the identified need for Worthing over the plan period equated to over 750 dwellings a year. More recent calculations made to inform the Submission Draft version of the Plan (expected in the autumn) now indicates a total housing need over the Plan period of over 15,000 dwellings per annum (approximately 900 dwellings / year).



Adur & Worthing Councils, Portland House, 44 Richmond Road, Worthing, West Sussex, BN11 1HS web: www.adur-worthing.gov.uk

To meet as much of this need as is sustainable the Council has taken a proactive approach towards maximising opportunities to deliver as much housing as possible leaving 'no stone unturned'. This has included a positive and robust assessment of all greenfield sites around the borough and a review of intensification opportunities to ensure that development opportunities are maximised whilst taking account of environmental constraints and the lack of available land. Despite this, the Draft Local Plan indicated that only 39% of the identified need would be met over the Plan period. Whilst the precise level of supply (and shortfall against need) within the Submission version of the Plan is still being calculated it is clear that given the constraints that the Borough is subject to, Worthing will never be in a position to meet its own need (as currently calculated). The lack of land available for Worthing to meet its need was previously accepted in the South East Plan.

Given the above, unfortunately neither Adur District or Worthing Borough is able to assist with delivering Crawley's unmet needs (both for housing and employment land).

Adur and Worthing Councils have been engaging with Crawley Borough and other local authorities via the West Sussex and Greater Brighton Strategic Planning Board. We look forward to working together to explore how the sub-region's development needs can be met in the longer term.

Yours sincerely

Councillor Kevin Jenkins

Worthing Executive Member for Regeneration

Councillor Brian Boggis

Adur Executive Member for Regeneration

City Planning
Brighton & Hove City Council

Councillor Peter Smith
Cabinet Member for Planning and Economic Development
Crawley Borough Council

13 February 2020

Dear Councillor,

# Crawley Borough Local Plan Review 2020 – 2035: Duty to Cooperate

Thank you for your letter of 21 January 2020 regarding the Crawley Borough Local Plan Review and the Duty to Cooperate. I note in particular the Borough Council's formal request for assistance in meeting Crawley's unmet needs with respect to housing (including affordable housing) and employment.

Brighton & Hove shares similarities with Crawley Borough in being subject to severe physical and environmental constraints with the sea to the south and the South Downs National Park to the north, east and west of the built-up area. This has led to a shortage of potential development sites and a substantial unmet housing need. It should also be noted that Brighton & Hove is a considerable distance from Crawley (over 20 miles) and falls within a different housing and functional economic market area, although there is some overlap between the Greater Brighton and northern West Sussex market areas.

# <u>Draft Crawley Borough Local Plan 2020 – 2035: Submission Consultation</u>

Brighton and Hove City Council (BHCC) does not wish to make any detailed comments on the draft Crawley Borough Plan. However, we support the commitment to maximise capacity within the Borough's boundaries and the intention to prepare an Area Action Plan for land between the town and Gatwick Airport, which may offer opportunities for Strategic Employment Location(s).

# **Duty to Cooperate**

Brighton and Hove City Council (BHCC) is committed to engaging positively with its neighbours to address strategic planning matters through the Duty to Cooperate and to ensure that any 'larger than local' issues are highlighted and addressed. The City Council is a member of the West Sussex and Greater Brighton Strategic Planning Board (established in 2013) which also includes Crawley BC. The purpose of the Board is to identify and manage the spatial planning issues that impact on more than one local planning authority area and support better integration and alignment of strategic spatial and investment priorities.

The Board is currently working towards preparing a third revision of the Local Strategic Statement (LSS3), which will explore options for meeting the area's unmet needs for housing and employment, and identify the strategic infrastructure required to support the planned growth. It is intended that LSS3 will provide a longer term strategy for the sub-region over the period 2030-2050 which will help guide the future location and delivery of development to be identified and allocated within the constituent Local Plans. This joint work demonstrates the level of commitment on behalf of the constituent local planning authorities to working collaboratively in line with the requirements of the NPPF. However, the work to prepare LSS3 is still at an early stage with limited progress so far.

BHCC adopted the Brighton & Hove City Plan Part One (CPP1) in March 2016. CPP1 sets the strategic planning framework for the city to 2030 and sets minimum levels of housing and employment floorspace to be delivered over that period. The Council is currently progressing work on the preparation of City Plan Part Two (CPP2) which includes site allocations and detailed development management policies. It is intended to publish the CPP2 Proposed Submission draft for Regulation 19 consultation in May/June 2020 and then to submit CPP2 for examination in Autumn 2020.

#### Housing

CPP1 sets a housing provision target to deliver a minimum of 13,200 new dwellings over the period 2010- 2030 (660 net dwellings per annum). This figure falls well short of the city's objectively assessed housing needs (OAN) which were assessed in 2015 as 30,120 net dwellings (1,506 net dwellings per annum), which reflects the constraints affecting the city. It should be noted that, following submission of the draft CPP1 in 2013, the examination inspector required the Council to undertake further detailed work to assess more rigorously all opportunities to meet the city's housing need, including detailed studies to assess the potential for housing development on the urban fringe. As a result of this work, the CPP1 housing provision was increased from 11,300 to 13,200 homes in the current adopted Plan. However, there remains a significant unmet housing need with the City Plan providing for only 44% of the estimated OAN.

The 2015 housing assessment also identified a net need across the city for 810 affordable homes per year (representing 61% of the total OAN). Taking account of land availability and viability considerations, the affordable housing

policy in CPP1 seeks 40% affordable housing on sites of 15 or more dwellings, with lower percentages sought for smaller housing developments. Reflecting this, the CPP1 Implementation and Monitoring Plan sets a target to achieve approximately 30% of all housing delivery as affordable housing. Again this falls well short of the city's assessed requirement.

The City Council has also fallen well short of meeting the demand for self- or custom-build homes identified on the council's housebuilding register. As in Crawley Borough, there is limited scope for meeting the demand within the city, as there are very few greenfield housing opportunities with the vast majority of housing development comprising high density development on brownfield urban sites.

# **Employment**

The evidence supporting CPP1 identified growth requirements within Brighton & Hove for an additional 112,240 sq.m of office floorspace (B1a, B1b) and 43,430 sq.m of industrial floorspace (B1c, B2 and B8). As with housing, opportunities to meet the city's employment space requirements are extremely constrained due to the limited supply of suitable sites. In addition, there is strong market demand to redevelop existing employment sites for housing and other higher value uses and there has been substantial loss of office space to housing through permitted development rights since their introduction in 2013.

CPP1 sets out a framework to safeguard and upgrade current employment sites in the city and to create new employment floorspace through the regeneration of key sites. Overall the Plan includes provision for up to 96,000 sq.m office floorspace and 9,000 sq.m industrial floorspace. However, despite this, there has been an overall net loss within all categories of employment floorspace (B1-B8) in the city over the period since 2010. Given the difficulties in meeting the city's own employment needs, there is currently no scope to meet the unmet employment needs of neighbouring areas.

For the reasons set out above, regrettably, the City Council is not in a position to help meet any of Crawley's unmet housing or employment development needs. The Council does not consider that there are any other strategic issues involving Crawley that would need to be addressed through the Duty to Cooperate.

Yours sincerely,

11 24

**Councillor Nick Childs** 

Lead Member for Planning Policy

# Chichester District Council



Cllr. Peter Smith
Cabinet Member for Planning and Economic Development
Crawley Borough Council
Town Hall, The Boulevard, Crawley RH10 1UZ

24 February 2020

Dear Councillor Smith

# Crawley Borough Council Local Plan Review 2020 - 2035: Duty to Co-operate

Many thanks for your email of 21 January 2020 on the above subject. As a fellow member of the Coastal West Sussex and Greater Brighton Strategic Planning Board we are keen to work with you to address cross boundary strategic planning issues.

Chichester District Council is currently undertaking a review of its Local Plan. The Council is currently updating its Housing and Economic Land Availability Assessment to ascertain the future supply of land which is suitable, available and achievable, alongside progressing its evidence base on environmental and planning constraints and the extent to which they can be overcome.

The Council has already signed a Statement of Common Ground with the South Downs National Park Authority and the Council has resolved that, subject to the completion of ongoing evidence-based work and the assessment of sites to meet the identified housing needs associated with the Local Plan Review, Chichester District Council will assess its ability to meet some or all of the unmet housing needs from the part of the South Downs National Park within Chichester District. The *Preferred Approach* draft plan published for consultation in December 2018 included proposals to meet an additional 779 dwellings arising from the National Park area.

In total the *Preferred Approach* draft plan consultation set out proposals to deliver a 50% uplift in housing delivery from the adopted plan position. The consultation responses raised significant issues, including the capacity of the key A27 strategic highway, the capacity of waste water treatment works, nitrates in the sensitive environment associated with the Solent, and a range of other delivery issues. Full details are available on the Council's website at <a href="https://chichester.moderngov.co.uk/ieListDocuments.aspx?CId=135&MId=1169&Ver=4">https://chichester.moderngov.co.uk/ieListDocuments.aspx?CId=135&MId=1169&Ver=4</a>.

We do consider that the best way of addressing strategic planning issues is through the Coastal West Sussex and Greater Brighton Strategic Planning Board, and despite delays with this work we are encouraged by the recent positive signs of progress. However we do appreciate the issue with regards to your own local plan timetable.

Therefore while the review of the Plan is still ongoing, the Council is aware of significant issues with delivering the levels of development to meet our own needs derived from the standard methodology, and we are aware of unmet needs in authority areas more directly related to the Chichester Plan area. Therefore we are unable to agree to meet any unmet needs arising from Crawley Borough at this time.

If you have any queries concerning this letter, please do not hesitate to contact Toby Ayling, Planning Policy Divisional Manager at tayling@chichester.gov.uk or on 01243 521050.

Yours sincerely

Susan T. Taylor.

Susan Taylor

Deputy Leader of the Council and Cabinet Member for Planning



Cllr Peter Smith
O Cabinet Member for Planning
and Economic Development
Crawley Borough Council, Town Hall
The Boulevard
Crawley
RH10 1UZ
Sent by email to Elizabeth Brigden, Planning Policy Manager

Our ref: Crawley DtC

Your ref:

Date: 02 March 2020

Dear Cllr Smith

# Re: Crawley Borough Local Plan Review 2020-2035: Duty to Cooperate

Thank you for your letter dated 21 January 2020. Horsham District Council is committed to continued close cooperation and joint working between our councils, reflecting our joint housing market area and common functional economic market area. I am pleased that we are building on our existing Northern West Sussex Authorities joint Position Statement and working towards an updated Statement of Common Ground between Crawley Borough Council and Mid Sussex and Horsham District Council.

You have rightly identified a number of key Duty to Cooperate issues on which I have provided my initial response below. We recognise that you are still preparing a number of key pieces of evidence to support the draft Crawley Plan, and by corollary the proposed unmet need figure. Our comments are therefore not able to reflect the outcome of these studies and we would welcome the opportunity to review and comment as they become available. These studies include the Transport Study, the Viability Study, and a Windfall Allowance Review. A further key piece of work which is in our view needed to provide a solid basis for further discussion is a study which examines appropriate densities and potential infill and regeneration opportunities in Crawley (a 'densification study'), the potential scope of which is discussed in further detail below.

Clearly such matters will be a basis of ongoing discussion between our authorities and I am confident that we can reach positive outcomes on these matters.

#### Housing

You have formally asked what role HDC is able to play in assisting CBC in addressing unmet housing needs. You have stated that the <u>total</u> unmet need for housing arising from Crawley for the period 2020-2035 is 5,925 dwellings.

Capacity in Horsham District

Horsham District currently has a housing target of 800 dwellings per year which includes an annual contribution towards the current Crawley unmet need of 150 dwellings per year. This provides a significant amount of housing which, together with sites in Mid Sussex District, has ensured that the previously assessed housing need for the North West Sussex area has largely been met. As you will know the need is being met through strategic sites including the West of

Bewbush strategic allocation as set out in the Joint Area Action Plan that was adopted by both councils in 2009 and Land to the North of Horsham.

The Horsham District Local Plan review has reached Regulation 18 stage and has been published for a period of consultation between 17 February and 30 March 2020. The consultation document reaffirms that the main housing market area for the District continues to be North-West Sussex, but that the south east of the district also falls within the Coastal Sussex housing area. As reported in the jointly prepared North West Sussex HMA SHMA, the assessed Local Housing Need for Horsham is 965 homes per annum, compared with the 650 per annum need established in the Horsham District Planning Framework before the 150 homes to meet Crawley's unmet need is added. We are currently testing options for the overall level of growth, as follows:

| 1000<br>homes<br>per year  | This would meet the minimum local housing need as determined using the Government's standard formula. This would fully address the housing need in Horsham District, together with the 5% buffer that is required to provide flexibility, but would not provide any additional housing towards the unmet housing needs of Crawley and the Coastal Sussex area. |
|----------------------------|--|
| 1,200<br>homes<br>per year | This would meet the local housing need and 5% buffer. It would also provide around 200 homes each year to help meet the unmet housing needs of Crawley in particular, and a small element in the Coastal Sussex area.  |
| 11 '                       | This would meet the local housing need and 5% buffer and provide around 400 homes each year to help meet the unmet housing needs of Crawley and the Coastal Sussex area.   |

This demonstrates that the Council accepts the principle that there is an unmet housing need in Crawley and that this has to be taken into account as we take forward our own local plan. Notwithstanding this, there are known to be significant challenges in meeting even the lower level of growth highlighted above, and we will not know what capacity (if any) there will be to meet additional growth requirements relating to Crawley, over and above the local housing need for Horsham district (965 dpa, compared with the 800 dpa target in the adopted Horsham District Planning Framework). There is significant work being done to support the emerging Horsham District Local Plan Review in this respect, the outcome of which will not be known for some months.

To assist you I have highlighted below the known significant constraints to achieving the very high levels of growth that would be needed in Horsham District to make a substantive contribution to the Crawley unmet need, and the work currently being undertaken to find out the extent to which these limit capacity to meet this.

| Constraint            | Details   | Action / evidence                                   |
|-----------------------|---|---|
| Landscape<br>capacity | Horsham district has two areas of nationally designated landscape protection: the South Downs National Park to the south (14.3% of the District – HDC is not the planning authority), and the High Weald AONB to the north-east (7% of the District). Much of the rest of the district enjoys very good quality landscape, which is highly valued by local communities, and provides many | Landscape Capacity Study.<br>Final site assessments |

|  | opportunities for informal recreation for   |  |
|--|---|--|
|  | surrounding areas, including Crawley.   |  |
| Environmental constraints                  | Much of the landscape of the District is still heavily wooded of which over 6% is classified as ancient woodland. Approximately 8% of the land is designated for its importance in nature conservation terms, including the Arun Valley Special Protection Area and the Mens Woodland SAC, which are of international importance. The Mens Woodland SAC has a secondary area of constraint relating to the protection of bats which forage beyond the Internationally-designated site. 6% of the district is located within functional floodplain, however, the majority of the district is very rural in character with its natural fluvial and surface water management role. | These environmental constraints are inherent constraints. Opportunities for mitigation will be tested through the Local Plan review, by way of the Habitats Regulation Assessment process and the Sustainability Appraisal.  |
| Pressure on infrastructure                 | There is justifiable concern within HDC and across communities that the scale and pace of development in Horsham district will lead to failure of infrastructure to cope. There are particular concerns for the combined impact that large scale new development will have on the transport networks. Education provision is also at capacity in some areas of the district. Significant new development will require new infrastructure to be provided potentially including new sewage works. Larger pieces of infrastructure provision may delay the level of development that can be supported until they are in place.   | HDC is preparing a new Infrastructure Delivery Plan (IDP) to identify where the significant gaps are likely to occur, and how these might be addressed. HDC is also preparing a comprehensive Horsham District Transport Study, focusing on the road network, which includes a strategic model to assess likely impacts of growth scenarios and identify appropriate mitigation. A Water Cycle Study is also being prepared jointly with Crawley BC and Mid Sussex DC. |
| Market<br>absorption of<br>scale of growth | The level of growth necessary to go above and beyond the minimum Local Housing Need is unprecedented. We are aware that delivery rates are an area of scrutiny at Local Plan Examinations and have to be clearly demonstrable. The ability of the market to deliver enough homes annually may stymie the growth levels required for meeting additional need from neighbouring areas.  | HDC has commissioned Iceni<br>Projects Ltd to undertake a<br>Housing Delivery Study. This<br>will provide a steer on the<br>limits housing market<br>geographies and developer<br>practices will have on overall<br>levels of development in the<br>district.  |

There are of course a number of further constraints that HDC has or will provide evidence on, which will have a further bearing on realistic levels of development. These include viability and flood risk.

# Capacity in Crawley District

In your letter you state that CBC is working hard to maximise capacity within the borough's boundaries. I am pleased to see that the draft plan has sought to identify a number of different mechanisms by which the standard housing methodology figures as calculated for Crawley Borough could be achieved. I note that this covers a range of approaches, including through increased densities, estate regeneration, the development of any surplus open spaces, town centre development and upward extensions, increased building heights and garden sites.

However we remain unclear at this stage as to the extent to which the potential yield that such approaches could generate over the plan period has been considered, and whether there is potential for this to assist housing delivery, particularly in the latter part of the plan period. For example Policy CL5 sets minimum densities for development, and Policy TC3 identifies a number of Key Opportunity Sites in the Town Centre. Paragraph 11.19 states that at least 1,500 dwellings are anticipated across all of these sites (consistent with Policy H1), however there is no clear evidence of how this number has been arrived at, or whether a comprehensive study of opportunity sites within the town centre, and appropriate densities within these, has been undertaken.

It is not clear to me how opportunities for estate regeneration (and associated densification) have been looked at. The draft Local Plan in paragraph 12.55 states that there are no estate regeneration projects planned in Crawley. We would welcome discussion as to why this has not been taken forward as an option for increasing housing delivery within Crawley Borough whilst also delivering significant community benefits.

I note that the Strategic Housing Land Availability Assessment (SHLAA) supporting the emerging Local Plan makes an assumption that the Gatwick southern runway may still come forward, and incorporates an assumption that maximum permissible noise levels may therefore be exceeded. This change appears to have had the effect of ruling out large sites of several hectares which had previously been included in the housing trajectory for the 2015 Local Plan. The SHLAA recognises that such sites may be reconsidered as part of the North Crawley Area Action Plan. Although we appreciate there are considerable uncertainties in relation to this mater, it could be argued that such sites should not have been ruled out at this stage, given the increase in housing need for Crawley and for the housing market area. Again, we would welcome further discussion around these points.

Further areas of investigation regarding land use efficiency and maximising delivery within Crawley Borough could reasonably include:

- i. A more generous assumption relating to windfall development (currently assumed at 55 dwellings per hectare). It is noted that the draft Local Plan refers on page 223 to a background document 'Windfall Allowance Review 2020-2035' however this does not appear to have been published on your website.
- ii. Positive identification at the plan-making stage of any further surplus or under-used green space or industrial land in Crawley Borough (albeit it is recognised that fit-for-purpose green infrastructure should be protected and enhanced). It is noted that currently published open space studies are some 6 years old and may now be in need of update;
- iii. Reassess whether sites in the SHLAA should have been found to be unsuitable for development. The airport noise contour issue has already been mentioned above, and there are further justifications given for rejecting sites that could be better evidenced,

e.g. site adjacent (but not within) a flood risk area, or the higher infrastructure costs associated with redeveloping industrial sites.

In summary, Horsham District Council recognises that some steps are being taken to increase housing delivery within Crawley Borough, but we would question whether sufficient evidence exists to show that there has been no stone unturned. We therefore request that a more comprehensive study which examines appropriate densities and potential infill and regeneration opportunities in Crawley is undertaken (i.e. a 'densification study'). This should consider the above questions and others as appropriate, to provide a robust understanding of how much of the Crawley housing need should in principle be accommodated by neighbouring authorities including Horsham district.

## Affordable housing

I note your request to discuss the issue of nominations rights for affordable housing being delivered outside Crawley Borough to meet Crawley's unmet needs. For HDC's part, we are obliged first and foremost to prioritise meeting our own very significant housing needs, which includes an assessed need for 503 affordable homes per year. It will be very difficult to meet this in full, even with a high policy requirement, and it is therefore anticipated that there may be limited opportunity to meet a significant proportion of Crawley's affordable housing need on top.

# **Employment**

I note your comments on an unmet need for employment land supply. It is encouraging to note that there may be opportunity to meet this through the North Crawley AAP. I also understand that Crawley has further opportunity to work with Reigate and Banstead Borough Council to further address the need through allocation of employment land in that district.

For Horsham's part, our emerging Local Plan has the key aim of maximising the self-containment of the district, and to this end we are working to the principle of providing one job per new home. Clearly if there is land allocated in Horsham District to help meet Crawley's unmet housing needs, we would expect employment to come forward to meet the employment needs of those communities, thereby helping to address the 'unconstrained' growth scenario you outline in your letter.

## **Next steps**

I would welcome further discussions on the full range of issues covered by the Duty to Cooperate. We will of course continue to look for opportunities to meet the wider unmet development needs of the area, but this has to be in the context of prioritising the needs of our own District, and dependent on an appropriate level of evidence being made available to support the unmet needs 'ask' from Crawley. I believe both authorities recognise the scale of the challenges we jointly and respectively face, and look forward to positive and meaningful discussions to support our respective local plans. My officers will continue to engage and be available for such discussions in the first instance.

Yours sincerely,

Marself.

Councillor Claire Vickers

Cabinet Member for Planning and Development



Contact:

Oaklands Road Haywards Heath West Sussex RH16 1SS Switchboard: 01444 458166

DX 300320 Haywards Heath 1 www.midsussex.gov.uk

Your Ref: Date:

Councillor Andrew MacNaughton Tel: 01293 522817 **Our Ref:** AMN/RS 2<sup>nd</sup> March 2020 email: andrew.macnaughton@midsussex.gov.uk

By e-mail only forwardplans@crawley.gov.uk

Dear Councillor Smith,

# Crawley Local Plan Review 2020 - 2035 - Duty to Cooperate

Thank you for your letter of 21<sup>st</sup> January 2020, in which Crawley Borough Council has asked for this Council's view on several matters, including the role Mid Sussex may have in assisting Crawley Borough Council in addressing identified unmet development needs under the Duty to Cooperate provisions. Please note that I will be responding to your Local Plan Regulation 19 Consultation (which started on 20 January) in a separate letter.

Mid Sussex District Council is committed to working jointly and proactively with neighbouring authorities to address identified development needs. This commitment is set out in Policy DP5: Planning to Meet Future Housing Need of the Mid Sussex District Plan and is reflected in the ongoing cross council working between Horsham, Crawley and Mid Sussex. As part of this there is ongoing work over the preparation of an updated Statement of Common Ground between Horsham and Crawley Councils given our joint housing market area (HMA) and functional economic market area (FEMA).

In your letter you asked for confirmation of the role Mid Sussex can play in meeting unmet housing needs; if Mid Sussex could help meet the needs of specific communities including affordable housing, and self-build/custom build housing; comments on the evidence base regarding quantum of unmet needs; and Mid Sussex's views on the proposed approach to delivery of a significant level of employment development on the land previously safeguarded for a southern runway at Gatwick Airport.

I have addressed each of these matters in turn below.

#### The Role of Mid Sussex in Meeting Unmet Housing Needs

The Mid Sussex District Plan (2014 - 2031) was adopted in 2018. The District Plan has a housing requirement of 16,390. This is made up of the Mid Sussex Objectively Assessed Housing Need of 14,892 dwellings and 1,498 dwellings primarily to address Crawley's unmet need. Horsham District Council also commits in its adopted Local Plan to make an annual contribution towards the current unmet need for Crawley. Therefore, in the current adopted plans there is a commitment to assisting with the delivery of the previously assessed unmet need for the North West Sussex area.

Working together for a better Mid Sussex



Notwithstanding this principle, there are a number of significant constraints to development in Mid Sussex. In particular, Mid Sussex needs to ensure that there is no harm from development on the integrity of the European Habitat sites in the Ashdown Forest. The Inspector into the Mid Sussex District Plan agreed to an average requirement of 876 dwellings per annum (dpa) up to 2023/24 with a step to 1,090 dpa in the latter part of the Plan period, subject to there being no harm to the integrity of the Ashdown Forest. Indeed the Inspector made clear that the delivery of the amount of housing above 876 dpa must be subject to further Habitats Regulations Assessment (HRA). In order to ensure delivery of the housing requirement, Mid Sussex is preparing a Site Allocations Development Plan Document (the Sites DPD) to identify additional housing and employment sites to ensure the need established in the adopted District Plan is met in full over the Plan period. Work on the Site DPD is progressing, and it is anticipated that the document will be submitted for Examination in Summer 2020. This work must be completed to provide certainty over the allocation of sufficient deliverable sites to meet both this Council's need and help meet Crawley's unmet need to 2031.

Going forward, District Plan Policy DP5: Planning to Meet Future Housing Need, acknowledges that the three adopted Local Plans within the HMA (Crawley, Horsham and Mid Sussex) follow different time periods. Crawley's Local Plan expires a year before Mid Sussex's Plan and its review is taking place ahead of work by Mid Sussex to review its District Plan. As such, the adopted Mid Sussex District Plan only addresses unmet need up to 2031 and any future unmet need at Crawley has yet to be established or tested.

Whilst the review of the Mid Sussex District Plan will seek to address any further unmet development needs arising within the Housing Market Area this must be secured through the proper plan making process i.e. through the review of the District Plan. Such a process will establish the revised local housing needs and the preparation of a robust evidence base to ascertain if and how these needs can be met, including an HRA to test the impact on the Ashdown Forest. At this stage options and capacity for development beyond 2031 in Mid Sussex have not been tested and therefore it is not possible to confirm the role which Mid Sussex could play in assisting Crawley.

Mid Sussex confirmed through its examination that the District Plan Review would start in 2021, with submission to the Secretary of State by 2023. However, it is the Council's intention that the review should start in 2020/21 – bringing the review period forward by a year.

# Crawley's Conclusions Regarding Unmet Housing Need

In your letter you also invite comments on the information provided to support the Crawley Local Plan's position regarding the level of unmet housing need and, on the conclusions reached.

I am aware that Crawley Borough is still preparing additional evidence to support its Plan (including the Transport Study and the Viability Study) which may have implications for the level of unmet needs identified and therefore comments below are made based on the current evidence base.

Mid Sussex has been kept informed of the updates to the Crawley and Horsham commissioned 'Strategic Housing Market Assessment', as part of the Council's continued joint working on housing matters. As a result, it is accepted that the total housing need in Crawley is 11,281 dwellings to 2035.

Mid Sussex notes and welcomes the additional work Crawley has undertaken since the publication of its draft Local Plan and welcomes the additional sources of housing supply (through increasing densities on sites and the identification of other sites) which has resulted in identification of a supply of a further 550 additional units.

Mid Sussex supports policies CL4 and CL5 which relate to making effective use of land. The Council welcomes the fact that Crawley is exploring mechanisms to increase housing supply. However, Mid Sussex considers that Crawley needs to provide additional evidence to demonstrate fully that all opportunities to increase capacity in Crawley have been taken. In particular it would be helpful if Crawley could set out the assumptions behind the capacity of Opportunity Sites (Policy TC3); assumptions behind the density policy (Policy CL5); that all opportunities for estate regeneration have been explored; and assumptions around the use of existing employment land and other uses which could be relocated onto the formally safeguarded land at Gatwick Airport (which I turn to in more detail below).

## Affordable Housing

I note your request to explore and agree mechanisms for opportunities for Crawley's affordable housing needs to be met outside of the Borough, including for nomination rights to be extended to residents on Crawley's housing register.

You will appreciate that Mid Sussex's immediate priority is to meet the significant affordable housing needs of those who live in Mid Sussex. The assessed need for affordable homes each year in this district is 258 dpa. Therefore it is very difficult for the Council to meet this need and as a result the Council has a record number of families in temporary accommodation.

## Self and Custom Build Housing

I note the concerns which you have set out regarding the opportunities in Crawley to deliver self and custom build homes.

This Council cannot commit to meeting any of Crawley's unmet need regarding this specific aspect of specialist housing provision until its own District Plan review is completed. However, I agree that discussions over processes regarding self-build registers would be helpful, particularly so that we can understand the actual level of demand given the likelihood of duplicate entries across districts and boroughs.

#### Crawley's Conclusions on Employment Need

Crawley, Horsham and Mid Sussex have worked collaboratively to understand employment needs in the FEMA through the joint commissioning of the Economic Growth Assessment (EGA). The methodology and outcomes were jointly agreed and therefore I can confirm Mid Sussex's support for the evidence base material. Given the anticipated level of housing delivery in Crawley it is also accepted that there is an outstanding requirement for 21 ha of business land.

Mid Sussex notes that the level of employment land required would increase if Crawley delivered more housing although it is recognised that this is unlikely to be in the region of the 113ha of employment need cited in your letter. In addition to meeting Mid Sussex's employment needs, we are actively pursuing the development and delivery of a sub-regional Science and Technology Park which could contribute towards meeting unmet needs within the FEMA and could help to meet additional need should Crawley deliver further housing.

Mid Sussex supports the intention of the new Policy SD3 which makes provision for the preparation of an Area Action Plan (AAP) for the area of land to the south of Gatwick Airport that has historically been safeguarded to accommodate the possible construction of an additional runway and associated facilities. At 613ha the area of land is significant and would be able to accommodate the 21ha of unmet need for employment in Crawley whilst also accommodating other uses. For example, opportunities should be explored for the relocation of existing pockets of employment elsewhere in Crawley to this area to create an enhanced employment offer, thereby releasing additional sites for housing. In view of the new opportunities which Policy SD3 provide Mid Sussex would therefore suggest Policy EC1: Sustainable Economic Growth is revisited to allow for a more flexible approach towards the relocation of employment areas to the safeguarded land.

# Next Steps

Mid Sussex welcomes the opportunity for further discussion with Crawley on these matters. My officers will continue to work with you in a positive manner.

Yours sincerely

Councillor Andrew MacNaughton

Cabinet Member for Housing and Planning

De Mullet



Strategic Planning
Crawley Borough Council
Town Hall
The Boulevard
Crawley
West Sussex
RH10 1UZ

If telephoning please ask for: Andrew Barber Email: <a href="mailto:planning.policy@molevalley.gov.uk">planning.policy@molevalley.gov.uk</a>

2 March 2020

By email only

# Crawley Borough Council Local Plan Review (2020-2035): Duty to Cooperate

#### Dear Sir/Madam

Thank you for your 'Duty to Cooperate' letter dated 21 January 2020 setting out Crawley Borough Council's position in relation to meeting the boroughs objectively assessed development needs.

#### Housing

CBC calculates their local housing need to be 752 dwellings per annum using the 'Standard Method' set out in planning practice guidance. This equates to a total housing need of 11,280 dwellings over the lifetime of the 15-year plan (2020-2035). Crawley's Local Plan Review identifies the borough's housing land supply to be 5,355 dwellings over the plan period. This leaves a total unmet need figure of 5,925 net dwellings.

MVDC recognise the difficulties in delivering sustainable growth and the challenge of effectively balancing competing environmental, social and economic pressures. Nonetheless MVDC are concerned that CBC will have an unmet need of approximately 5,925 net dwellings over the plan period (2020-2035). Based on the reasoning set out below, it is considered MVDC is not in a position to be able to assist CBC in meeting the boroughs unmet housing need.

#### Housing Market Area

CBC say there is already a long-established, effective joint working within the Northern West Sussex (NWS) Housing Market Area (HMA). The NWS HMA comprises Crawley, Horsham, Mid Sussex and a small part of Reigate & Banstead local planning authorities and does not include Mole Valley District.

Crawley's unmet housing need established from CBC's adopted Local Plan is being addressed by the combined adopted Local Plans within the NWS HMA. Currently the adopted Local Plans for Horsham and Mid Sussex are anticipated to provide an additional 3,150 dwellings above their objectively assessed housing needs, mostly to meet the unmet housing need arising from Crawley. CBC says that local plan reviews have acknowledged the 3,150 dwellings figure is

likely to change in particular because the 'standard method' for calculating local housing need increases the housing needs in Horsham and Mid Sussex above those established in their respective adopted Plans.

MVDC considers that as Mole Valley does not form part of the NWS HMA, the responsibility for meeting Crawley's unmet housing needs, in the first instance, would fall to those local planning authorities within NWS HMA.

#### Constraints, Green Belt and demonstrating Exceptional Circumstances

CBC say its adopted Local Plan is acknowledgement that there is very limited land within Crawley for accommodating further development because of the boroughs tight administrative boundaries; the historic Gatwick Airport 'safeguarded' land for a potential southern runway; physical constraints such as aircraft noise contours, flooding, nature conservation constraints, and; few infill opportunities due to the age and planned nature of Crawley New Town.

Mole Valley is also heavily constrained. 75% of the district is within the Metropolitan Green Belt and this includes land adjacent to Crawley's administrative boundaries. The district is also constrained by landscape and environmental designations, including the Surrey Hills Area of Outstanding Natural Beauty (AONB) and the Mole Gap to Reigate Escarpment Special Area of Conservation (SAC). As with Crawley, Mole Valley is also constrained by areas prone to flooding and aircraft noise contours associated with Gatwick. In addition, transport links and public transport connections between Mole Valley and Crawley are weak.

Mole Valley has published its Draft Local Plan (Future Mole Valley) for consultation between 3 February and 23 March 2020. It is clear from this draft plan MVDC cannot meet its own housing need on brownfield land and/or within the district's existing built-up areas. At this stage, MVDC has not identified any opportunities for part of Mole Valley's housing need to be met by neighbouring local planning authorities. Therefore, having fully explored all other reasonable options for meeting the district's housing need, exceptional circumstances may exist for MVDC to consider some degree of change to Green Belt boundaries. This is one of the principles which is being considered through MVDC's current Regulation 18 consultation.

Paragraph 137c of the NPPF 2019 says that before concluding exceptional circumstances exist to just changes to Green Belt boundaries, MVDC has to demonstrate it has examined fully all other reasonable options for meeting its identified need for development. This will include whether the strategy has been informed by discussions with neighbouring authorities about whether they could accommodate some of Mole Valley's identified need for development. Therefore where neighbouring local planning authorities, particularly those in the NWS HMA as they are not constrained by Green Belt boundaries, are capable of meeting their own housing needs then further discussions may be required about whether they could accommodate some of Mole Valley's housing need, to avoid changes to Green Belt boundaries, which both MVDC and the Government attach great importance to<sup>1</sup>.

#### Area Action Plan for Land North of Crawley

CBC proposes removing the 'safeguarding' of some 613ha of land for a potential southern runway at Gatwick Airport and preparing an Area Action Plan (AAP) for the future development of this land. The AAP will assess needs for future growth and operational needs of airport alongside other development needs arising in Crawley including for housing, though CBC state housing development would be limited due to aircraft noise contours. CBC would commence work on the AAP after the adoption of the Submission Draft Crawley Local Plan 2035 which is

-

<sup>&</sup>lt;sup>1</sup> As indicated in Paragraph 133 of the NPPF 2019.

expected in December 2020<sup>2</sup> (notwithstanding the Planning Inspector's recommendations following independent examination of the Local Plan).

MVDC supports CBC in seeking to remove the current safeguarding. CBC should consider bringing forward preparation of this AAP to align with the Local Plan Review 2020-2035 in order to determine the amount of housing which can be developed on land within the AAP boundary. It appears that the AAP could potentially contribute towards Crawley's unmet housing need. Without further assessment of land availability in the AAP, it is possible the level of unmet housing need arising from Crawley maybe overstated or non-existent.

# **Employment**

Joint working across Northern West Sussex (NWS) also resulted in a joint assessment of economic growth. The NWS Economic Growth Assessment (EGA) 2020 update recommends an identified need for a total of 33ha of employment land in Crawley based on the continuation of past development trends which in turn is based on a constrained land supply. However, Crawley's Employment Land Trajectory only identifies a supply of circa 12Ha, resulting in an unmet need of at least 21ha of employment land over the plan period. Furthermore, the EGA update 2020 also said there is potential for a greater level of business growth based on the 'unconstrained' local housing need figure of 752 dwellings per annum. Using this approach, the EGA identifies an 'unconstrained' employment land requirement of 113ha for Crawley. CBC consider this amount of employment land is likely to be needed should further major urban extensions to Crawley come forward.

It is considered, for the reasons set out below, MVDC is not in a position to be able to assist CBC in meeting its unmet employment needs.

## Functional Economic Market Area

The NWS EGA update 2020 concluded that NWS authorities (Crawley, Horsham and Mid Sussex) continue to operate as a broad functional economic market area (FEMA). The assessment also identifies that influential economic linkages also exist with Coastal West Sussex, Reigate & Banstead (e.g. Horley) and East Sussex. Mole Valley is not included within the NWS FEMA nor is the district identified as having influential economic influences with NWS authorities.

MVDC considers that as Mole Valley does not form part of the NWS FEMA, the responsibility for meeting Crawley's unmet employment needs, in the first instance, would fall to those local planning authorities within NWS FEMA and then subsequently, if necessary, those areas with which influential economic linkages exist, which doesn't include Mole Valley.

#### Constraints

CBC say its adopted Local Plan is acknowledgement that there is very limited land within Crawley for accommodating further development because of the boroughs tight administrative boundaries; the historic Gatwick Airport 'safeguarded' land for a potential southern runway; physical constraints such as aircraft noise contours, flooding, nature conservation constraints, and; few infill opportunities due to the age and planned nature of Crawley New Town.

As stated previously, Mole Valley is also heavily constrained. 75% of the district is within the Metropolitan Green Belt and this includes land adjacent to Crawley's administrative boundaries. The district is also constrained by the Surrey Hills Area of Outstanding Natural Beauty (AONB), the Mole Gap to Reigate Escarpment Special Area of Conservation (SAC). As with Crawley, Mole Valley is also constrained by areas prone to flooding and aircraft noise contours

<sup>&</sup>lt;sup>2</sup> CBC's Local Development Scheme 2019 to 2022.

associated with Gatwick. In addition, transport links and public transport connections between Mole Valley and Crawley are weak.

#### Area Action Plan for Land North of Crawley

As mentioned previously, CBC proposes removing the 'safeguarding' of some 613ha of land for a potential southern runway at Gatwick Airport and preparing an Area Action Plan (AAP) for the future development of this land. The AAP will assess needs for future growth and operational needs of airport alongside other development needs arising in Crawley including for economic growth. CBC would commence work on the AAP after the adoption of their new Local Plan and CBC say this work may conclude sites for Strategic Employment Locations can be identified within Crawley should some or all of the land encompassed by the AAP not be required for airport expansion.

Given the AAP covers approximately 613ha and the unconstrained employment land need is 113ha, it appears that all of Crawley's employment needs can be met within the Borough with surplus land available within the AAP which can be used to meet other development needs, including housing. MVDC therefore supports CBC in seeking to remove the current safeguarding. CBC should also consider bringing forward preparation of this AAP to align with the Local Plan Review 2020-2035 in order to determine the amount of employment land that can be developed within the AAP boundary.

#### **Summary**

In summary:

- MVDC is not in a position to be able to assist CBC in meeting the boroughs unmet housing needs.
- MVDC is not in a position to be able to assist CBC in meeting the boroughs unmet employment needs.
- MVDC supports the removal of safeguarding land for a potential southern runway at Gatwick Airport and supports the preparation of an AAP setting out the future development of this land to meet development needs arising in Crawley.
- CBC should consider bringing forward preparation of the AAP to understand the level of developments needs that can be accommodated within the AAP boundary.

Yours faithfully

Jane Smith

Jane Smith

Interim Planning Policy Manager

### **Planning Policy**



By email

Our Ref: CLP/19/0320

Date: 2 March 2020

Dear Strategic Planning,

Crawley 2035 – Local Plan Review – Regulation 19 Publication, draft Sustainability Appraisal/ Strategic Environmental Assessment and Habitats Regulations Assessment Screening Report

Thank you for the opportunity to comment on the Regulation 19 Crawley Borough Local Plan 2020-35 (January 2020), draft Sustainability Appraisal / Strategic Environmental Assessment and Habitats Regulations Assessment Screening Report. We have the following comments.

#### <u>Outstanding Evidence</u>

We appreciate the need for swift adoption of the Local Plan Review to ensure that Crawley Borough Council (CBC) retains an up-to-date Local Plan in accordance with Paragraph 33 of the revised National Planning Policy Framework (NPPF). However, we think that it may be prudent to consider completion of further evidence before finalising and submitting the draft Local Plan for examination.

The Town and Country Planning (Local Planning) (England) Regulations 2012 ("the Regulations"), require at Regulation 19 Publication a copy of each of the "proposed submission documents" (and a statement of the representations procedure) to be made available in accordance with Regulation 35 of the Regulations.

As part of this publication, we have been invited to consider whether the Local Plan complies with legal requirements, the duty to co-operate and is sound. For reasons of

www.reigate-banstead.gov.uk
 Follow the council on twitter.com/reigatebanstead

legal compliance, we are concerned that there are a number of key pieces of evidence that are key to assessing needs within the borough and identifying an appropriate strategy to meet the identified needs, that we would expect to be included as "proposed submission documents" to inform the Plan review which have not been made available. These include Plan viability; transport modelling; open space, sport and recreation; heritage; Gatwick sub-region Water Cycle Study and Strategic Flood Risk Assessment; and Gypsy and Traveller Needs Assessment. Given that these studies have not been made available, we and other specific and general consultees will not have had an opportunity to consider these evidence documents (save the Gatwick Water Cycle Study which we are jointly commissioning), nor how their findings may justify the strategy in the Plan to be submitted. Part of the test of soundness (NPPF Paragraph 35) is for the Plan's strategy to be based on proportionate evidence.

#### Legal Compliance and Duty to Co-Operate

Section 33A of the Planning and Compulsory Purchase Act 2004 places a duty upon local authorities and other prescribed bodies to co-operate on strategic matters that cross administrative boundaries. In order to demonstrate compliance with duty to co-operate, Paragraph 27 of the revised NPPF states that "strategic policy-making authorities should prepare and maintain one or more statements of common ground, documenting the cross-boundary matters being addressed and progress in cooperating to address these". It advises that "these should be produced using the approach set out in national planning practice guidance, and be made publicly available throughout the plan-making process to provide transparency". Compliance with national policy, which includes the NPPF, is part of the test of soundness of a Local Plan.

As part of the Regulation 19 publication we note that no statements of common ground have been produced, and this Council has not been approached yet by CBC to produce one. This is contrary to Paragraph 020 Reference ID: 61-020-20190315 of the national planning practice guidance (PPG) which specifically advises that "authorities should have made a statement of common ground available on their website by the time they publish their draft plan, in order to provide communities and other stakeholders with a transparent picture of how they have collaborated".

It also leads to questions regarding the soundness of the plan proposed. Paragraph 35 of the revised NPPF which outlines the tests of soundness states that for plans to be "positively prepared", plans should provide a strategy which is informed by agreements with other authorities and that in order for plans to be "effective" they should be based on effective joint working on cross-boundary strategic matters that have been dealt with rather than deferred, as evidenced by the statement of common ground.

Without statement of common ground(s) it is difficult to understand what the strategy will be to meet unmet needs in the borough, which again raises questions of soundness.

#### **Housing Needs**

As part of this Regulation 19 Publication RBBC have been asked to formally confirm whether we can meet any of CBC's unmet housing need.

Whilst we appreciate the challenges and constraints faced by CBC, we note that the scale of potential unmet housing need in the Regulation 19 Crawley Local Plan is significant. RBBC also faces considerable constraints, including significant extent of Green Belt, AGLV and flooding, which limits our own ability to accommodate growth. The constrained nature of our borough was acknowledged and accepted through Examination of our adopted Core Strategy (2014, reviewed 2019) which recognised that we were unable to fully meet our objectively assessed housing needs in a sustainable manner, giving rise to a shortfall of our own of 2,100-2,700 over our plan period. As such, whilst we are committed to maximising housing supply (as demonstrated through our recent delivery record and housing delivery test score), and to working together to understand how housing needs can be met as fully as possible, we are not in a position to accommodate any of Crawley's identified unmet housing needs.

Whilst we appreciate that our Core Strategy recognises that migration between our respective boroughs (and beyond) would continue and be facilitated within the Core Strategy housing requirement of at least 460 dwellings per annum, we would reiterate that there is no specific quantified allowance for Crawley's unmet needs within our adopted housing requirement.

Although there is an allowance within our housing requirement for between 90-130 dwellings to cater for net in-migration into the borough, there is no specific quantified allowance for in-migration from individual boroughs. Notably, the Strategic Housing Market Assessment (SHMA) used to inform our Core Strategy showed that the greatest numbers moving into RBBC were from Greater London and Tandridge, not Crawley. Given this position, to ensure that it is clear for readers that the strategy for meeting Crawley's unmet needs does not include allowances within RBBC's housing requirement, we request that Paragraph 2.27 of CBS's Regulation 19 Local Plan is amended to reflect the fact that there is no specific requirement within our adopted housing requirement to specifically cater for unmet needs within the Crawley / the North West Sussex Housing Market Area.

Similarly, in order to be explicit with regards to the strategy to meet Crawley / North West Sussex Housing Market Area unmet housing needs, we also request that Paragraph 2.30 of the Regulation 19 Crawley Borough Local Plan is amended to make it clear that the new neighbourhood level extensions to Horley (the adopted Sustainable Urban Extensions within RBBC's DMP) are to meet RBBC's housing needs and not Crawley / North West Sussex Housing Market Area unmet needs. We also note that Figure 2 below this Paragraph which refers to "Planned Development Adjacent to Crawley" depicts the Horley Strategic Business Park and not the adopted Sustainable Urban Extensions in / around Horley.

For reasons of soundness, we request that with regards to housing market areas, that Paragraph 2.26 of the Regulation 19 Crawley Local Plan is amended to accurately reflect only localised links between Horley and the North West Sussex Housing Market Area (and not our borough as a whole). Whilst we accept that there are some very localised linkages between Horley and the North West Sussex authorities, as defined in the 2008 East Surrey SHMA, RBBC forms part of an East Surrey HMA with Elmbridge, Epsom & Ewell, Tandridge and Mole Valley. As drafted, Paragraph 2.26 could be interpreted as suggesting a much greater degree of interaction between our housing market areas than the evidence supports.

Notwithstanding our position, more generally we support the strategy of neighbouring authorities accommodating Crawley's unmet need where they can deliver this near to the administrative boundary of Crawley (subject to sites being identified as suitable,

sustainability appraisal etc.). We also support the strategy of affordable housing provision in these areas being delivered to meet Crawley's affordable housing needs as otherwise Crawley's unmet affordable housing need (which the SHMA identifies as a substantial 739 dwellings per annum) may remain unmet as Crawley residents may be unable to qualify for affordable housing in adjoining boroughs.

#### **Housing Trajectory**

We note that the Housing Trajectory includes a windfall allowance of 55 dwellings per annum for each year of the plan period. Whilst we recognise that this is the same provision as that currently included within Crawley's Local Plan (2015-2030), taking into consideration the tests of soundness, we question whether this windfall allowance is justified. Paragraph 70 of the revised NPPF states that "where an allowance is to be made for windfall sites as part of anticipated supply, there should be compelling evidence that they will provide a reliable source of supply" and that "any allowance should be realistic having regard to the strategic housing land availability assessment, historic windfall delivery rates and expected future trends". We note that no evidence has been provided as to whether the current windfall allowance continues to be an appropriate level going forward (no evidence for example has been provided on previous levels of windfall delivery).

In relation to windfalls we also note that the January 2020 Strategic Housing Land Availability Assessment (SHLAA) identifies three potential sites as coming forward as windfalls: 46-48 Goffs Park Road; 102-112 London Road and 2-4 Tushmore Lane; and 116-136 London Road. We consider that these sites should all be excluded from any windfall allowance: the later two are identified as not currently available due to multiple landownership and the former is already included within the trajectory as an identified site to come forward within the plan period (we also question whether it should be included in the trajectory as it has uncertain landownership).

We also note that the Housing Trajectory includes a number of deliverable and developable "suitable SHLAA sites". We note that a number of the developable sites (such as Rear Gardens Dingle Close/ Ifield Road and Rear Gardens Snell Hatch/ Ifield Road) are included in the trajectory despite not being promoted for housing development. We question therefore, whether in line with the NPPF glossary, there is a reasonable prospect that these sites will become available for development at the

point envisaged. Whilst we appreciate the importance of identifying suitable sites as part of the SHLAA, we question whether they should be included in the trajectory as deliverable / developable sites and whether instead they should be treated as windfall sites.

#### **Gatwick Airport**

#### GAT1 "Development of the Airport with a Single Runway"

We consider that the overarching strategy proposed in Policy GAT1 is sound. It is in line with the strategy in our Core Strategy (Policy CS9 "Gatwick Airport") which the Core Strategy Inspector considered sound.

We agree that, as set out in proposed Policy GAT1 and Paragraphs 10.12 and 10.13, it is important that any future growth minimises the impacts of operation of the airport on the local environment and surrounding residents and that any future growth is supported by appropriate infrastructure and maximum benefits across surrounding authorities. In line with our own Core Strategy policy, we would therefore welcome reference in Policy GAT1 to the importance of joint working with neighbouring authorities and partners across the Gatwick Diamond through existing mechanisms such as Gatwick Officers Group to ensure that these shared strategic objectives are achieved for all.

#### GAT2 "Gatwick Airport Related Parking"

We strongly support the approach set out in this policy and consider that the proposed approach is sound. The proposed policy is aligned with our adopted DMP Policy TAP2 "Airport Car Parking" which our DMP Inspector considered sound, and reflects the long-standing, cross-boundary approach to the management of parking associated with the airport.

#### GAT3 "Employment Uses at Gatwick"

We strongly support the approach outlined in proposed Policy GAT3 and welcome the recognition within this policy and the supporting text of the importance of demonstration that new non-airport related commercial floorspace within the airport boundary will only be permitted where it can be demonstrated that it will not have an unacceptable impact on the role and function of town centres and employment areas beyond Crawley's boundaries.

We consider that this approach is sound and in accordance with the sequential test for main town centre uses, seeking to ensure that the role of town centres and employment areas is not impacted by non-essential airport related office provision at Gatwick Airport.

#### Safeguarded Land

We note that the draft submission Local Plan no longer proposes safeguarding land to the north of Crawley and south and east of Gatwick Airport for a potential future second runway. We note that instead Strategic Policy SD3 "North Crawley Area Action Plan" proposes designating this area for the preparation of an Area Action Plan which will commence within three months of the adoption of the Plan. The AAP will assess the needs for future growth and operational needs of the airport alongside other development needs arising in Crawley including economic growth, housing, infrastructure, community/ recreational facilities and any other uses identified through the evidence gathering and consultation on the Area Action Plan.

Whilst we understand that this is being proposed as CBC does not consider that there is, at this time, robust evidence within the draft Aviation Strategy, Aviation 2050, to continue the safeguarding of the land and that continual safeguarding is restricting the provision of land to meet economic, housing, infrastructure, community/ recreation and other needs, we have historically tentatively supported maintaining the safeguarded land in order to provide future flexibility for airport expansion (please note however that this should not be interpreted as Council support for a new southern runway).

#### **Economic Needs**

We welcome the amendment requested at Regulation 18 stage to proposed Policy EC1 "Sustainable Economic Growth" which removes the hierarchy for delivering new strategic employment land. We remain committed to joint working on strategic employment needs, but this amendment removes potential uncertainty for residents living within RBBC.

We support in broad terms of the commitment in proposed Policies EC1 "Sustainable Economic Growth" and EC2 "Economic Growth in Main Employment Areas" to make best use of and intensify existing employment areas. We note that the intention of these policies is in line with our DMP Policies EMP1 "Principal Employment Areas",

EMP2 "Local Employment Areas" and EMP4 "Safeguarding Employment Land and Premises".

Thank you for the opportunity to comment earlier on a previous draft version of the Northern West Sussex Economic Growth Assessment Update as part of duty to cooperate discussions. We note that the study has identified a need for -1.1ha employment needs (baseline job growth scenario), 33.0ha past development rates scenario) and 113.0ha (baseline labour supply scenario) and that Lichfields (Paragraph 8.74 North West Sussex Economic Growth Assessment Update) considers that for Crawley "the baseline job growth scenario does not appear to provide a robust scenario for positively planning for future employment space" and "that the Council [should] consider planning to accommodate the past take-up based requirement as a minimum, to enable historically strong levels of employment development to continue in the Borough over the new plan period".

The Regulation 19 Crawley Borough Local Plan therefore seeks as a minimum to provide employment needs in line with the past development rates scenario. When subtracting the available land supply pipeline, it is stated that this gives an outstanding business land need of 21ha. This outstanding business land need however does not take into account any employment needs that are proposed to be met on the Horley Strategic Employment Site, Policy HOR9 of RBBC's Development Management Plan. In addition to helping to meet RBBC's strategic office needs, the Horley Strategic Business Park was also allocated to help meet CBC's unmet strategic office needs. Taking into consideration the 45,513sqm of CBC's unmet strategic office needs proposed to be accommodated on the Horley Strategic Employment Site, we consider that there is no unmet need for office accommodation (surplus of 62,524sqm baseline job growth scenario; surplus of 69,884sqm past development rates scenario; and surplus of 40,279sqm labour supply scenario).

In relation to potential unmet need for industrial, manufacturing and distribution accommodation, given our policy position (i.e. an up-to-date Local Plan) we can confirm that we are not able to assist in meeting this unmet need. We note that one option proposed to meet the identified unmet manufacturing and distribution needs arising in the Crawley is to assess the future growth needs of the airport for the

safeguarded land to the north of Crawley and to the south and east of Gatwick Airport, and to determine whether the future growth needs of the airport require any, or all of the land. If not, it is proposed that a sustainable site/s within the area will be designated to accommodate strategic employment needs based on Crawley's unconstrained business land requirements. Should this land be designated for employment needs, to ensure the approach is justified / effective, we consider that this provision should be focussed to meeting Crawley's unmet strategic manufacturing, industrial and distribution uses.

#### Retail and Town Centres

We support and consider that the town centre first approach proposed in Policy TC5 "Town Centre First" is sound. We note that it is consistent with national policy and the approach set out in our DMP (Policy RET5 "Development of Town Centre Uses Outside Town and Local Centres").

We note that for retail and town centre policies to be found sound, Paragraph 85 of the revised NPPF requires planning policies to define a network and hierarchy of town centres. This is defined in Paragraph 11.28 of the Regulation 19 Crawley Borough Local Plan<sup>1</sup>. We would welcome / question whether there is a need for greater clarity with regards to the policy position of neighbourhood centres. Paragraph 11.28 appears to suggest that neighbourhood centres will be treated as out-of-centre sites, however, criterion (b) of Strategic Policy TC5 "Town Centre First" appears to suggest that neighbourhood parades will be given the same policy weight as town centres. We note that the revised NPPF excludes neighbourhood parades from the town centre definition, but question whether in a Crawley context neighbourhood centres are considered as town centres and that the use of the word reflects the historic new town designation.

\_

<sup>&</sup>lt;sup>1</sup> "For the purposes of policy interpretation, for retail uses Town Centre sites are defined as those locations falling within the Primary Shopping Area as identified on the Local Plan Map. Sites falling outside of the Primary Shopping Area, though within the Town Centre Boundary, are defined as edge-of-centre sites and these are the next most sequentially preferable sites. All locations beyond the Town Centre Boundary, in retail terms, represent out-of-centre locations".

If neighbourhood centres within Crawley are not given the same policy position as town centres, to be in accordance with the revised NPPF "town centre first" approach, we consider that there is a need to amend Strategic Policy TC5 to ensure that centres within other authorities in the retail catchment of proposals (for example town centres in RBBC) are given the same policy position as town centres in CBC.

We also question whether Strategic Policy TC5 criterion (b) should be amended – in accordance with Paragraph 89 of the revised NPPF – to take into consideration the impact on local consumer choice and trade as part of the impact on town centre vitality and viability. Whilst we note that Paragraph 11.35 advises that the retail impact assessment should take into consideration forecast trade draw, given the decision in Cherkley Campaign Ltd, R (on the application of) v Mole Valley District Council and Anor [2014] confirmed that the supporting text to a policy does not have the same weight as policy, we suggest that this requirement would be better included within the policy.

Similarly, we note that a retail impact threshold of 500sqm is proposed in Paragraph 11.34. We welcome and support the introduction of a lower retail impact threshold than the national standard to support / protect town centres and note that our adopted DMP includes a retail impact assessment threshold of 150sqm for comparison retail and 250sqm for convenience retail. Given the above appeal decision we suggest that this requirement would be better included in a policy rather than the supporting text.

### Gypsies, Travellers and Travelling Showpeople

RBBC note that CBC is currently in the process of updating its 2014 Gypsy & Traveller Needs Assessment. We note that the current, 2014, Gypsy, Traveller and Travelling Showpeople Assessment identifies a potential need for up to 10 pitches and that this is the need that is currently being planned for in the Regulation 19 Crawley Borough Local Plan. We suggest that you may wish to consider the soundness of a proposed submission Local Plan policy "reserve" allocation, based on outdated evidence.

We note that the 2014 study sought to meet the needs of the Gypsies, Travellers and Travelling Showpeople as defined in the National Planning Policy for Traveller Sites. The current National policy is from August 2015, postdating CBC's current evidence on G&T housing needs. Our DMP makes provision to meet the needs of households

who meet the National Planning Policy definition of "Traveller", and also those who meet the wider equalities definition, and those for whom it was unclear. We would therefore urge CBC to also seek to meet the needs of both definitions in order to ensure that the needs of this wider group are properly planned for in accordance with the public sector equalities responsibility.

Should the updated G&T needs assessment study identify a greater need for Gypsy, Traveller and Travelling Showpeople than that currently being planned for, in order for the plan to be "justified" based on an appropriate strategy, and therefore sound, further sites may need to be identified to meet this updated need, a process which would require Main Modifications to be made to the proposed submission plan.

Whilst we note that proposed Policy H8 "Gypsy, Traveller and Travelling Showpeople Sites" allows windfall sites to come forward, subject to a criteria based approach, opportunities in the borough may be few given the land constraints and high land values.

We appreciate the land constraints within CBC, however, we would like to reiterate that whilst our DMP has sought to meet our pitch and plot needs through site-specific allocations and as part of wider housing/ employment/ community development on our Sustainable Urban Extensions, there is no surplus available to accommodate any potential unmet needs from CBC.

#### Strategic Policies

We note that from the table on page 10 of the Regulation 19 Crawley Borough Local Plan that adoption is anticipated for December 2020. Paragraph 22 of the revised NPPF advises that "strategic policies should look ahead over a minimum 15-year period from adoption (except in relation to town centre development), to anticipate and respond to long-term requirements and opportunities, such as those arising from major improvements in infrastructure". Should the anticipated adoption slightly slip, the strategic policies in the plan will not look ahead over the minimum 15-year period.

#### Draft Sustainability Appraisal/ Strategic Environmental Assessment

We note that given that the Regulation 19 Crawley Borough Local Plan is largely a review of the current Crawley Local Plan, CBC have sought largely to only review the

previous SA / SEA conclusions, update where changes are proposed, and where new options are proposed consider these.

We recognise that the only policy that identified a potential negative impact is GAT2 "Gatwick Airport Related Parking". As stated previously in this response, this policy is in line with Policy TAP2 "Airport Car Parking" in our adopted DMP and we support this approach and consider that it is sound as it reflects the historic and cross-boundary policy position to meet airport car parking needs.

More generally we have the following comments:

<u>Measurability of criteria/ objectives:</u> Whilst we appreciate that this is only a review of the current SA/ SEA, from reading the document there appears to be limited specificity with regards to the criteria and objectives used to assess the options.

<u>Evidence:</u> It is recognised that a number of evidence studies are still being finalised, the findings of these studies will need to be taken into consideration in an update to the SA/ SEA.

<u>Paragraph 3.7:</u> Incorrectly states that CBC has a 9.59 year land supply position, the Housing Trajectory produced to accompany the consultation identifies a land supply position of 5.80 years.

<u>Paragraph A32:</u> We question whether this paragraph should be amended to reflect the fact that as local authorities we work together to measure/ monitor/ mitigate air quality issues.

<u>Paragraph C11:</u> We note that the mix identified for affordable housing is different to that identified in Paragraph 13.14 of the Regulation 19 Crawley Borough Local Plan.

<u>Paragraph C11:</u> We note that only 0.5% of 4-bedroom properties have been delivered despite a need for 5%/5-10%. We are currently in the process of preparing a Affordable Housing SPD, as part of this our Housing Services Team suggested that we should require 3-bedroom accommodation to be provided as 3b6p accommodation not 3b5p as some of the need for 4-bedroom properties is due to families with three children not being able to be housed in 3b5p houses.

<u>Paragraph D5:</u> Recognises that "the allocated Horley Business Park in RBBC will help to meet some of Crawley's unmet business land needs", this however isn't reflected in the economic growth options.

<u>Policy H5: Affordable Housing:</u> We note that Option 4 "40% affordable housing with no threshold" has been identified as the "chosen option". Whilst we recognise the need for affordable housing, we note that this is contrary to national policy which states that "the provision of affordable housing should not be sought for residential developments that are not major developments" (Paragraph 63 revised NPPF). Major developments are defined in the revised NPPF as sites "where 10 or more homes will be provided, or the site has an area of 0.5hectares or more".

We note that the options include only the provision of either 30% or 40% affordable housing with/out a threshold. No rationale for these options is provided. The 40% threshold is a continuation of the current Local Plan policy. No testing of a higher percentage requirement/ rationale for not including a higher percentage threshold.

#### <u>Policy H1: Housing Provision:</u> It is noted that five options were tested:

- Option 1: Housing requirement of 1,848dpa based on identified affordable housing need of 739dpa (i.e. total housing required to meet need on basis of 40% affordable housing provision)
- Option 2: Housing requirement based on Government's standard method for calculating housing need, excluding the cap (752dpa)
- Option 3: Housing requirement based on Government's standard method for calculating housing need, including the cap (476dpa)
- Option 4: Supply-led locally determined housing requirement (minimum of 357dpa 2020-2035 stepped as a 500dpa requirement years 1-5; 450dpa years 6-10; and 121dpa years 11-15)
- Option 5: Supply-led locally determined housing requirement (minimum of 357dpa 2020-2035 stepped as a 500dpa requirement years 1-5; 450dpa years 6-10; and 121dpa years 11-15) with 'unmet need' expressed.

and that Option 4 was identified as the "chosen option".

Following our comments on the affordable housing appraisal, we note that no options were considered to deliver the full amount of affordable housing with a different percentage requirement.

More generally we note that some of the commentary is quite general/ includes untested statements such as for Option 1 "housing delivery at this level would be well beyond what has been achieved in recent years, suggesting that market factors and the capacity of the construction industry are likely to prevent delivery at this level, which would involve excess provision of market housing ... kit is also a level unlikely to be met or sustained by the housing industry (with annual delivery levels traditionally averaging around a quarter to a third of this)".

#### Habitats Regulations Assessment Screening Report

RBBC recognises that for the 2015 Local Plan, evidence was gathered to demonstrate that the possible effects of the local plan would not have a significant impact either on their own or "in-combination" with other plans on the three European Sites within 15km of CBC. We understand that due to the findings of the Lewes and South Downs Joint Core Strategy 2017 Legal Challenge in relation to how "in-combination" effects are considered that CBC will do further work to understand the possible impacts on the European sites arising from the Regulation 19 Crawley Borough Local Plan and "incombination" with other plans.

We suggest that when considering the findings of the 2015 Habitats Regulations Assessment Screening Report, consideration is given to the 'People over Wind' judgement<sup>2</sup> which clarified that when making screening decisions for the purposes of deciding whether an Appropriate Assessment is required, competent authorities cannot take into account any mitigation measures.

We note that Paragraph 5.6 states that "the following authorities have considered/ are considering the Habitat Regulation Assessment requirements as part of their planmaking processes in light of the legal judgement in relation to the "in-combination" effects ...". As part of the preparation/ examination of our DMP, we also took into consideration "in-combination" effects. We then undertook an Appropriate Assessment which included consideration of the potential changes in air quality from

<sup>&</sup>lt;sup>2</sup> Case C-323/17 People Over Wind and Peter Sweetman v Coillte Teoranta ('People Over Wind')

the "in-combination" effects on predicted traffic. It then assessed mitigation measures to protect the foraging habitat referred to as a 'functional linkage' of Bechstein's bats surrounding the Mole Gap to Reigate Escarpment SAC. The Appropriate Assessment concluded that the DMP would not result in any adverse effect on the integrity of any European designated site within 15km of the borough boundary either alone or "incombination" with other local authorities.

We hope that you find these comments helpful. Should you have any queries, please do not hesitate to contact us. We are very happy to discuss any of the points raised above in more detail.

Yours faithfully,

Andrew Benson

Andrew Bason

Head of Planning



Council Offices, 8 Station Road East, Oxted, Surrey RH8 0BT customerservices@tandridge.gov.uk Tel: 01883 722000, Dx: 39359 OXTED

# Report, apply or pay for it online www.tandridge.gov.uk

Phone: Strategy Team on 01883 722000

E-mail: localplan@tandridge.gov.uk

03 February 2020

#### Dear Elizabeth,

Many thanks for getting in touch. The Council ("Tandridge District Council") continue to welcome the ongoing co-operation with Crawley Borough Council (CBC) and the Statement of Common Ground of December 2018 between our two authorities remains entirely relevant. We recognise that matters have progressed, particularly in plan-making terms, since then and we would be happy to see this updated to reflect the current position. That said, however, the Tandridge District Council (TDC) position in terms of our ability to assist you in meeting development needs has not altered from the point of signing.

#### Housing Market Area (HMA)

The Council continue to be of the view that Crawley forms part of the wider Northern West Sussex housing market area, which extends to include Horsham and Mid Sussex, and to a lesser extent Reigate and Banstead (particularly in relation to Horley). Whilst the Housing Market Area element of the Council's Strategic Housing Area Assessment (SHMA) has not been recently updated, we still believe that there is no fundamental links between Tandridge and Crawley in housing terms but continue to recognise Crawley as part of a much wider Housing Market Area which shares some functional components. This continues to be accurately reflected in the current Statement of Common Ground.

#### Housing Need Calculations

In terms of the detailed housing position and calculation for CBC set out in your letter of 21 January 2020, we will not comment and trust that CBC will have extensively explored its housing need and have still arrived at a housing figure it is unable to meet due to the constraints of your borough. However, TDC is not able to assist in this and indeed at the time of writing, is at the post hearing stage of our own Local Plan which demonstrates that we are unable to meet our own housing needs, in full and is relying on 'step-change' spatial strategy in Tandridge which will see higher levels of development in the area than ever before.

Due to significant green belt, landscape and infrastructure constraints TDC has a shortfall in the local housing need and in a similar situation to neighbouring districts and boroughs across the South East, we have been unable to find an alternative authority, including Crawley to assist us. In fact TDC has only been able to come close to meeting its own needs through the allocation of a Garden Community for 4,000 homes at South Godstone which is reliant on upgrades to its rail service as well as both junction 6 of the M25 and the Felbridge Junction on the A22. It is anticipated that the road junctions can be done with the assistance of a successful bid to the Housing Infrastructure Fund (HIF), without which our ability to come close to meeting our local needs for all development, will be difficult.

#### Employment & Gatwick

In terms of employment, the Council has, though its Local Plan, been able to secure sufficient B-Class employment by making the best use of existing sites. Whilst we have ensured there is some flexibility in the employment land supply by around 6ha all of our identified sites, barring the Strategic Employment Sites, are within the Green Belt and schemes may not be delivered. However, we are confident that our need of 15.4ha, can be achieved. It is recommended that this is kept under review as part of the ongoing 'Duty' discussions and recognises the CBC approach to an AAP. Given the potential changes to operations and expansions at Gatwick we support all of these matters continuing to be considered as part of the ongoing joint working regarding Gatwick intended expansion which will inevitably have implications for economic development, housing and infrastructure for a number of authorities.

I hope this is useful, but should you wish to discuss the matter further or look to revise and agree an updated Statement of Common Ground, please contact me.

Yours sincerely,

SLThompson

Sarah Thompson Head of Strategy

## Appendix J: Formal Letter to All Neighbouring Authorities to Clarify Crawley Borough Level of Unmet Needs (April 2023)

Letter, along with the draft Duty to Cooperate Statement and Unmet Needs Topic Paper Sent to:

- Adur and Worthing Councils (and signed SoCG)
- Arun District Council (and signed SoCG)
- Brighton and Hove City Council
- Chichester City Council
- London Borough of Croydon Council
- Epsom & Ewell Borough Council
- Guildford Borough Council
- Horsham District Council (and NWS signed SoCG)
- Lewes and Eastbourne Councils
- Mid Sussex District Council (and signed Bilateral and NWS SoCG)
- Mole Valley District Council (and signed SoCG)
- Reigate and Banstead Borough Council (and signed SoCG)
- South Downs National Park Authority
- > Tandridge District Council (and signed SoCG)
- Wealden District Council

Duty to Cooperate Statement and Unmet Needs Topic Paper Sent to:

West Sussex County Council (and signed WSCC and NWS SoCG)

Duty to Cooperate Statement alone Sent to:

- Surrey County Council
- > Environment Agency
- Historic England
- National Highways
- Natural England

#### **Economy and Planning**

Contact name: Elizabeth Brigden Email: elizabeth.brigden@crawley.gov.uk



By Email Only

Dear Head of Planning,

#### Crawley Borough Submission draft Local Plan 2024 - 2040: Duty to Cooperate

As you may be aware, the Crawley Borough Local Plan 2024 – 2040 was approved for publication and submission at the Full Council meeting held on 22 February 2023. The publication consultation will take place for a 6-week period commencing **Tuesday 9 May until Tuesday 20 June 2023.** 

Date: 14 April 2023

Direct line: 01293 438624

The purpose of this letter is to draw your attention to the Crawley Local Plan in relation to meeting Crawley borough's objectively assessed development needs. The Local Plan has been prepared in the context of substantial, positive, ongoing cross-boundary working carried out over the various functional strategic areas of which Crawley forms part and I acknowledge and thank you for this.

As you are aware this will be the third time the draft Crawley Local Plan review has been subject to formal Publication (Regulation 19) consultation. Ahead of the initial Publication consultation held in January 2020, Crawley Borough Council sent a formal letter requesting assistance in addressing identified unmet development needs as part of the Local Plan Review. A number of Statements of Common Ground have since been agreed between authorities (attached where relevant) and our Duty to Cooperate Statement has been updated to document these and all the work which has been carried out to date in relation to cross-boundary, strategic issues.

I invite your comments on the information provided within the updated draft Duty to Cooperate Statement (enclosed).

In particular, I formally request confirmation of the role your authority is able to play in assisting my council in addressing identified unmet development needs under the Duty to Cooperate provisions:

- The updated total **unmet housing need**, calculated for the Local Plan Review, based on the Standard Methodology for housing, arising from within Crawley over the Plan period (2024 2040) is **7,050 dwellings**.
- In addition, there are particular housing types which are needed to meet the needs of specific communities.

#### Overall Housing Need:

Crawley's submission Local Plan confirms that the government's Standard Methodology for calculating housing need results in a total housing need for the 16 year Plan period (2024-2040) of 12,080 dwellings (based on 755 dwellings per annum (dpa)).

The draft Local Plan identifies that the borough's land supply allows 42% of this to be met on sites within the borough's administrative boundaries: a minimum totalling 5,030 dwellings. This equates to an annualised average of 314dpa.

However, a stepped trajectory is reflected in the Policy to account for the higher delivery in the early Plan period and the lower anticipated levels towards the end (due to the build out of the last remaining large sites available within the borough):

- Years 1-5 (2024-29): 400 dwellings per annum (dpa)
- Years 6-10 (2029-34): 360dpa
- Years 11-16 (2034-40): 205dpa.

The council is working hard to maximise capacity within the borough's boundaries, including by introducing extremely high density targets for the Town Centre and accessible locations and a series of housing typology policies to positively influence development opportunities within the borough.

This leaves a total unmet need figure of 7,050 dwellings to be accommodated within the wider housing market area, insofar as is consistent with the National Planning Policy Framework and delivery of sustainable development.

In addition to the overall unmet housing needs amount, the 2019 Strategic Housing Market Assessment (SHMA) considered the needs of specific communities within the borough. More details are set out in our draft Unmet Needs Topic Paper, enclosed for information and any detailed factual comments.

#### Affordable Housing:

With particular reference to affordable housing, the SHMA has highlighted a net need for 739 affordable homes per year in Crawley (of which 563 dwellings per year are needed as rented affordable housing). As Crawley is only able to meet approximately 42% of its overall housing needs within the borough, even with 40% affordable housing requirement proposed by the draft Local Plan policy, there will be a significant shortfall of affordable housing. In addition, viability evidence has confirmed it is not possible to require 40% affordable housing from town centre residential developments, in these cases the Policy establishes a 25% affordable housing requirement. On this basis, less than 15% of Crawley's affordable housing needs can be met within the borough (108dpa).

Therefore, where Crawley's unmet housing needs are being met outside the borough boundary, it is requested discussions can take place to explore and agree mechanisms for opportunities for Crawley's affordable housing needs to similarly be met, including through nomination rights being extended to residents on Crawley's housing register. This is particularly, but not restricted to, where housing is coming forward in developments on Crawley's boundaries.

#### Self and Custom Build Homes:

The SHMA has also highlighted the need for Duty to Cooperate discussions to explore opportunities to meet needs of those who wish to Self- or Custom-Build their own home. As a planned, urban New Town, the potential for meeting the level of development needed is limited within Crawley borough. Also, the high density nature of the majority of Crawley's anticipated delivery, particularly in the Town Centre, is not often appropriate for Self- or Custom-Builders.

The emerging Crawley Borough Local Plan proposes a draft policy approach. However, discussions would be welcomed to consider whether there are opportunities for this to be considered over a wider area (particularly if there are duplicate entries across districts and boroughs).

I appreciate we are currently in the pre-Election period, but I would welcome an initial officer response from your local authority by **Friday 28 April 2023**, to help confirm the understanding between us with regard to whether your authority is able to assist Crawley in meeting its unmet needs. Further discussions can then take place between our authorities, as necessary, ahead of the submission of the Crawley Borough Local Plan for its Examination.

Any concerns you may have with the updated DtC document, particularly where your authority is referred to, would also be welcomed by **28 April** so that any issues can be addressed before we publish the document for consultation on 9 May. More general responses can obviously be made during our Publication consultation.

It would also be helpful to understand, where we have an agreed Statement of Common Ground, if this needs to be updated; or, where we don't have an existing agreed Statement of Common Ground, if this is something we should consider preparing in advance of the submission of the Crawley Borough Local Plan (anticipated to be during July 2023).

Similarly, please let me know if your authority considers there are any other strategic issues not sufficiently covered or ways in which you believe Crawley may be able to assist you in your strategic planning needs.

Please contact me or the Planning Policy Manager, Elizabeth Brigden, should you have any questions or require further clarification with any of the content included above.

I look forward to continuing to work with you in the future to seek positive solutions to these challenging strategic issues.

Yours Sincerely,

Clem Smith

**Head of Economy and Planning** 

Chan Sinh

## Appendix K: Responses from Neighbouring Authorities to Crawley Unmet Needs Letter 2023

- Adur and Worthing Councils (25 April 2023)
- Arun District Council (15 June 2023)
- Brighton and Hove City Council (4 May 2023)
- Chichester District Council (19 June 2023)
- Epsom and Ewell Borough Council (27 April 2023)
- Guildford Borough Council (19 April 2023)
- Horsham District Council (19 April 2023)
- Mole Valley District Council (18 April 2023)
- Reigate and Banstead Borough Council (28 April 2023)
- South Downs National Park Authority (5 May 2023)
- Wealden District Council (20 June 2023)

Informal and technical/factual responses have also been received from:

- Chichester District Council
- Mid Sussex District Council
- South Downs National Park Authority
- Wealden District Council

Responses received from the other Prescribed Bodies include:

- Environment Agency
- Historic England
- National Highways
- West Sussex County Council



Adur & Worthing Councils Portland House 44 Richmond Road Worthing West Sussex, BN11 1HS www.adur-worthing.gov.uk

Elizabeth Brigden Crawley Borough Council By email Date: 25th April 2023 Service: Planning Policy Tel: 01273-263247

Planning.policy @adur-

worthing.gov.uk

Dear Elizabeth,

#### Crawley Borough Submission Local Plan - Duty To Co-operate

Many thanks for your letter of 14 April 2023, regarding the forthcoming submission of the Crawley Local Plan and associated Duty to Co-operate matters.

We have looked at the Duty to Co-operate document and 'Unmet Needs and Duty to Co-operate Topic Paper', and have no issues we wish to raise.

The Adur Local Plan was adopted in December 2017. This seeks to deliver a minimum of 3,718 dwellings per annum up to 2032 (an annual target of 177 dwellings). This was a capacity based figure due to the recognised constraints and development capacity of the Adur Local Plan area. This is in contrast to the assessment of Objectively Assessed Need at that time, of 325 dwellings per annum (or 6,825 dwellings over the plan period). In summary the Plan at adoption was meeting just 54% of Adur's identified need.

The update of the Adur Local Plan has commenced, and is looking up to at least 2039. The Standard Methodology figure for Adur is currently 448 dwellings per annum. The Council is undertaking a thorough appraisal of all potential options and is committed to 'leaving no stone unturned'; however despite this it is likely that not all need for housing, employment and other forms of development can be met within the Adur Local Plan area.

Similarly the Worthing Local Plan was adopted on 28th March 2023 with a housing capacity figure of a minimum of 3,672 dwellings over the period 2020-2036. This again is a capacity-based figure based on the identified constraints and development capacity of the Borough. This is significantly below the level of housing needs required (14,160 dwellings) and represents approximately 26% of Worthing's housing need.

As both Adur District and Worthing Borough Councils are unable to meet their own needs in full, I am afraid that the Councils will be unable to assist Crawley in meeting its unmet needs for housing, employment, or other development needs as set out in Crawley's Unmet Needs and Duty to Co-operate Topic Paper.

With regards to Statements of Common Ground, I note a Statement was agreed between Worthing Borough Council and Crawley Borough Council on 13th May 2021. We are happy to update this, and to agree a similar statement between Adur District Council and Crawley.

Yours sincerely,

Moira Hayes

Adur Planning Policy Manager

moira.hayes@adur-worthing.gov.uk

Tel:01273-263247

Mr Clem Smith (Head of Economy and Planning)
Crawly Borough Council
Town Hall,
The Boulevard
Crawley
West Sussex
RH10 1UZ

Arun District Council Arun Civic Centre Maltravers Road Littlehampton West Sussex BN17 5LF

Tel: 01903 737853

Fax: 01903 730442

DX: 37853 Minicom: N/A



e-mail: kevin.owen@arun.gov.uk

15 June 2023

Please ask for: Kevin Owen Planning Policy Team Directorate of Growth

Our Ref: LCBC DtC140623

Dear Clem Smith,

#### Crawley Borough Submission draft Local Plan 2024 – 2040: Duty to Cooperate

Thank you for your letter of 14 April regarding the 3<sup>rd</sup> Publication Local Plan consultation (re above) and identifying matters that may need updating in the Statement of Common Ground agreed by each party authority (Crawley Borough Council and Arun District Council on 17 June and 22 July 2021 respectively). Apologies I have not been able to meet your suggested response deadlines. My response is set out below in this letter.

In your letter with respect to the updated position on Crawley Borough Council's level of unmet housing need, you invite Arun District Council (ADC) to comment on the information included with Crawley Borough Council's (CDC) updated Duty to Cooperate Statement and in particular, ADC's role in assisting with unmet need under the 'Duty to Cooperate' (DtC) as calculated against the Standard Housing Methodology for CBC over the Local Plan period 2024 – 2040. This suggests:-

- A 7,050 dwelling unmet need
- The needs of specific communities

ADC commenced a Local Plan update in January 2020 but this was paused in 2021 and 2022. At the Planning policy Committee on 6 June 2023 members agreed to recommend to Full Council (19 July) that the pause be lifted. It is therefore, very early in the Local Plan update process and officers are hoping that the update will be resumed by Full Council on 19 July. Part of the evidence base on the potential housing need for Arun is explored in a Housing Need Review study 2023:-

#### https://www.arun.gov.uk/download.cfm?doc=docm93jijm4n19744.docx&ver=24231

Arun will have a significant challenge in delivering a 1,400-dwelling pa (based on Government's Standard Housing Methodology) calculation of housing need compared to the current adopted Local Plan Target of 1,000 dpa. One of the key pieces of evidence will be to commission a Housing and Economic Development Needs Assessment.

Until Arun has commissioned further evidence such as the HEDNA and undertaken significant further work on constraints and infrastructure to update the Local Plan, it is not possible to come to a view on meeting unmet needs from elsewhere or indeed provision for specific forms of need including affordable housing.

As your letter points out, CBC sits within the North West Sussex Housing Market Area (NWS HMA) with Horsham and Mid Sussex council's and the priority must be to try to resolve unmet need within that HMA. While it is shown in your evidence that there remains an unmet need, ADC would urge that collective authorities within that the NWS HMA exhaust all possibilities through looking at potential land supply and viable densities including the recycling of brownfield land.

Arun is likely to face significant issues in accommodating its own housing requirements including delivering affordable housing. It would not seem sustainable or pragmatic for unmet needs including affordable needs to be exported beyond the NWS HMA where jobs, a strong economy, services transport, family and social support networks already exist.

Arun is very remote from CBC and even rail transport would be difficult especially for lower income households. Road transport is very difficult with main networks serving east – west connectivity rather than to the north, and these are heavily congested.

Neighbouring authorities within the Sussex Coastal HMA in which Arun resides are all struggling with levels of unmet need and infrastructure capacity/viability.

With that in mind, ADC would consider it appropriate for CBC and authorities in the NW HMA to firstly, engage more urgently with the Local Strategic Statement 3 work under the West Sussex & Greater Brighton Strategic Planning Board area (WSGB) before seeking assistance in the Sussex Coastal HMA. For example, work had commenced on the draft Statement of Common Ground for the LSS3 and WSGB area which affords a more strategic process to address significant cross boundary planning issues, unmet needs and infrastructure.

On this basis Arun does not consider that the signed Statement of Common Ground between our two authority's needs updating at this time.

Yours sincerely

4/20

Kevin Owen

Planning Policy Team Leader, Planning Policy and Conservation



City Development & Regeneration

Brighton & Hove City Council 1st Floor, Hove Town Hall

Norton Road

Hove BN3 3BQ

Date: 4 May 2023

Ref: BHCC/

Phone: e-mail:

Dear Councillor Smith,

#### Crawley Borough Submission draft Local Plan 2024–2040: Duty to Cooperate

I write in response to your letter dated 14 April 2023 requesting assistance from Brighton & Hove City Council (BHCC) in meeting Crawley Borough's unmet housing needs under the Duty to Cooperate.

#### Context

Brighton & Hove shares similarities with Crawley Borough in being a predominantly urban area subject to severe physical and environmental constraints. The city is constrained by the sea to the south and the South Downs National Park to the north, east and west of the built-up area. This has led to a shortage of potential development sites and a substantial unmet housing need. It should also be noted that Brighton & Hove is a considerable distance from Crawley (over 20 miles) and falls within a different housing and functional economic market area, although there is some overlap between the Greater Brighton and northern West Sussex market areas.

BHCC is committed to engaging positively with its neighbours to address strategic planning matters through the Duty to Cooperate and to ensure that any 'larger than local' issues are highlighted and addressed. Both BHCC and Crawley Borough Council (CBC) are members of the West Sussex and Greater Brighton Strategic Planning Board and have committed to working towards preparing a third revision of the Local Strategic Statement (LSS3) which will explore options for meeting the area's unmet needs for housing and employment, and identify the strategic infrastructure required to support planned growth.

I note that your updated draft Duty to Cooperate Statement sets out a detailed record of discussion and joint working carried out with neighbouring authorities, including Brighton & Hove, during preparation of the draft Submission Local Plan.

#### Housing needs

I note your assessment in Topic Paper 1 identifies housing land supply sufficient to meet only 42% of the borough's assessed housing need over the Plan period to 2040, leaving a remaining unmet housing need of approximately 7,050 dwellings. In addition the

Telephone: 01273 290000 www.brighton-hove.gov.uk

Printed on recycled, chlorine-free paper

assessment identifies substantial unmet needs with regard to affordable housing and self and custom build homes.

As you may be aware, Brighton & Hove has a very substantial housing shortfall. The city is subject to major physical and environmental constraints which severely limit the potential to meet identified needs within our own boundaries. The City Plan Part One (CPP1) adopted in March 2016 set a housing provision target to deliver a minimum of 13,200 net dwellings over the period 2010- 2030 (660 net dwellings per year). However, this figure accounted for only 44% of the city's objectively assessed housing needs (OAN) which were assessed in 2015 as 30,120 net dwellings (1,506 net dwellings per year).

The current assessed housing need for Brighton & Hove based on the Government standard methodology is higher than the figure estimated in 2015. Applying the standard method now gives an initial assessed housing need of 1,728 homes per year for Brighton & Hove. Following amendment to national planning practice guidance in June 2021, it is now necessary to apply a further 35% uplift as one of the top 20 urban centres. This adjustment increases the city's assessed housing need still further to 2,333 homes per year (2023 figures). As such, the city faces a continuing and very substantial shortfall in attempting to meet its own identified housing needs going forward.

The city has similar large shortfalls with respect to affordable housing. The 2015 housing assessment also identified a net need across the city for 810 affordable homes per year (representing 61% of the total OAN). Taking account of land availability and viability considerations, the affordable housing policy in CPP1 seeks 40% affordable housing on sites of 15 or more dwellings, with lower percentages sought for smaller housing developments. Reflecting this, the CPP1 Implementation and Monitoring Plan sets a target to achieve approximately 30% of all housing delivery as affordable housing. Again this falls well short of the city's assessed requirement.

The City Council has also fallen short of meeting the demand for self- or custom-build homes identified on the council's housebuilding register. This reflects the very limited scope for meeting this form of demand within the city, as there are very few greenfield housing opportunities with the vast majority of housing development comprising high density development on brownfield urban sites.

#### **BHCC Plan progress**

The current Brighton & Hove City Plan covers the period up to 2030. Following the adoption of CPP1 in March 2016, the City Council in October 2022 formally adopted City Plan Part Two (CPP2) which includes site allocations and detailed development management policies. The Council has now commenced work on a City Plan Review which will involve updating the overall development strategy and key strategic policies, including updating existing housing targets. However, due to the city's constraints, addressing our own identified housing needs is likely to continue to be very challenging.



City Development & Regeneration

Brighton & Hove City Council 1st Floor, Hove Town Hall Norton Road Hove BN3 3BQ

For the reasons set out above, the City Council is not able to help meet any of Crawley's unmet housing needs.

We do not consider it necessary to prepare a specific Statement of Common Ground, but will continue to work jointly with CBC through the Strategic Planning Board and other subregional level groups,

Yours sincerely

Liz Hobden

Head of Planning

Ciz Hil

City Development and Regeneration

**Brighton & Hove City Council** 

Telephone: 01273 290000 www.brighton-hove.gov.uk

Printed on recycled, chlorine-free paper

### **Chichester District Council**



Strategic Planning
Crawley Borough Council
Town Hall
The Boulevard
Crawley
RH10 1UZ

If calling please ask for: Tony Whitty

Our ref:

Your ref:

19 June 2023

Dear Sir/Madam

# Crawley Local Plan Review - Regulation 19 and response to Duty to Cooperate request

Thank you for consulting Chichester District Council (CDC) on the Regulation 19 Crawley Borough Submission draft Local Plan 2024 - 2040, published 9 May 2023. This letter sets out our formal response to the consultation, and our formal response to your request (14 April 2023) that CDC consider assisting Crawley Borough Council (CBC) in addressing unmet development needs under the Duty to Cooperate provisions of 7,050 dwellings and particular housing types needed to meet the needs of specific communities.

In our 7 March 2021 response to the January 2021 Regulation 19 consultation, we:

- welcomed the continued recognition given to the ongoing work of the West Sussex and Greater Brighton Strategic Planning Board in addressing cross-boundary and sub-regional matters to ensure that the strategic development and infrastructure needs of the overall area are met as far as possible within the context of the provision of the National Planning Policy Framework (NPPF) (as set out in Topic Paper 1: Unmet needs and Duty to Cooperate).
- noted the position of Crawley Borough Council (CBC) as being unable to meet its OAHN and that CBC needs to look to other authorities in the wider area.
- recognised that there was a significant shortfall over the plan period of 6,680 dwellings, as a result of 5,320 dwellings being the maximum which could sustainably be delivered at that time.
- set out that we would encourage CBC to further investigate all potential opportunities to increase housing provision within its plan area to ensure that no

- stone is left unturned by the Council in maximising the potential of the existing urban areas to regenerate and be intensified, where appropriate to do so.
- committed to continuing to engage constructively, actively and on an ongoing basis
  with other local authorities and organisations to address sub-regional issues,
  including through the West Sussex and Greater Brighton Strategic Planning Board.

In response to the Regulation 19 Crawley Borough Submission draft Local Plan 2024 - 2040, published 9 May 2023, CDC:

- understands that the objectively assessed housing needs figure for CBC is 12,080 dwellings (755 dpa) and that the draft Local Plan provides for 5,030 dwellings (314dpa), which results in an unmet need of 7,050 dwellings (as set out in Table 1 of Topic Paper 1: Unmet Needs and Duty to Cooperate, May 2023). This also results in an unmet affordable housing need of 9,812 dwellings (613 dpa) and an unquantified potential unmet need for self and custom build housing.
- recognises the additional work that has been carried out to seek additional sites and to reassess sites as well as density levels.
- supports the recognition in Policy H1 and paragraph 12.38 that the supply figure is a minimum.
- supports paragraph 1.31 which recognises the ongoing role of the West Sussex and Greater Brighton Strategic Planning Board in discussing strategic issues (including the preparation of the Local Strategic Statement) and the partnership working to resolve the water supply constraint to development within the Sussex North Water Resource Zone.
- supports the approach to housing provision set out in Policy H1 and the commitment to continue to work closely with neighbouring authorities, particularly those which form the Northern West Sussex Housing Market Area to explore opportunities for meeting unmet need. CDC agree that the Northern West Sussex Housing Market Area authorities are best placed to fulfil this role.
- supports the introduction of high-density targets for the Town Centre and accessible locations (Policy CL4) and the housing typology policies (Policy H3, H3a – H3f) which will help to maximise capacity and positively influence development opportunities.
- supports the acknowledgement in paragraphs 12.17 12.23 of the draft Local Plan that, in the longer term, well planned urban extensions could form an important way to meet Crawley's unmet housing needs, through informing discussions with neighbouring authorities within the Northern West Sussex Housing Market Area.

• supports the approach taken to water neutrality and Policy SDC4 Water Neutrality. This has resulted from joint working by Chichester District Council, Horsham District Council and Crawley Borough Council to produce technical evidence to support the approach. We will welcome continued joint working with CBC on the delivery of the implementation scheme to ensure proposed new development demonstrates water neutrality and meets the requirements of the Habitats Regulations.

In response to your Duty to Cooperate request dated 14 April 2023:

- CDC recently published our Proposed Submission Local Plan 2021 2039 for Regulation 19 consultation. The position set out in the Plan is that following the completion of evidence work, we will be providing a supply of 575dpa; a total of 10,350 dwellings over the plan period. This is below our objectively assessed need figure of 638dpa due to the significant constraint of A27 junction capacity. Therefore, CDC are also generating an unmet housing need which we have been engaging with neighbouring authorities on under the Duty to Cooperate. This also means that we are unable to assist the South Downs National Park Authority with their unmet needs (arising from the part of the SDNP within Chichester District) as was previously proposed in the Preferred Approach draft of the Local Plan (2018).
- As a result of not being able to meet our own needs, we cannot agree to meet any unmet needs arising from Crawley Borough currently. If we were able to take unmet need, we would first have to consider assisting authority areas more directly related to the Chichester Plan area, particularly the South Downs National Park Authority.
- Similarly, like CBC, CDC will have an unmet affordable housing need over the plan period, compounded by pressures on the viability, which restrict the affordable housing thresholds which can be required in relation to new development. Consequently, CDC is not able to accommodate any unmet affordable housing need from neighbouring authorities.
- In relation to self and custom build, CDC is proposing to make provision for those on its register with a preference to live in the plan area via requirements to provide plots on the strategic housing allocations. However, these will be primarily around Chichester and hence unlikely to be suitable for self-builders on CBC register owing to the geographical separation. There is the possibility that some opportunities will become available via neighbourhood planning in the northern part of the CDC plan area, though it is presumed that this will be focused on local needs, and hence it is presumed that there will be no scope to formally meet the needs from elsewhere via this process. Nevertheless, there may be the potential

for some plots to become available on an ad hoc basis, but it is unlikely that the CDC can commit to accommodating a specific level of self and custom build need from CBC.

If you have any queries concerning this letter, please do not hesitate to contact me or Claire Potts, Planning Policy Team Manager (<a href="mailto:cpotts@chichester.gov.uk">cpotts@chichester.gov.uk</a>).

Yours sincerely

**Tony Whitty** 

**Divisional Manager Planning Policy** 



Via email

Town Hall
The Parade
Epsom
Surrey
KT18 5BY
Main Number (01372) 732000
www.epsom-ewell.gov.uk
DX 30713 Epsom

Date 27 April 2023 Contact Susie Legg

Direct line 01372 732393

Email localplan@epsom-ewell.gov.uk

Dear Elizabeth Brigden

Re: Crawley Borough Local Plan: Duty to Cooperate

Thank you for your email dated 14 April 2023 seeking assistance in meeting Crawley's unmet development needs and opinion on Crawley's emerging Duty to Cooperate Statement. As acknowledged in your email, we are currently in the pre-election period, so this response is an officer's opinion.

Epsom and Ewell Borough Council is in the process of preparing its new Local Plan and consulted on a regulation 18 draft in February/March 2023. Epsom & Ewell is in a similar position to Crawley, having a significant shortfall of land to meet our development needs. We are also a constrained borough, with land mostly being either urban or designated as Green Belt. Our evidence demonstrates that urban sites within the borough could deliver approximately 36% of the need identified through the standard method, although there is currently uncertainty as to the availability of some of the sites. We have explored alternative options to increase supply, which included writing to neighbouring authorities and some further afield (including Crawley Borough Council), to ask for assistance in meeting out unmet needs. To date, no authority has indicated they are able to assist. Our draft Local Plan also considers the potential release of a limited amount of Green Belt land which we estimate would boost supply to approximately 56% of our identified need.

As such, we are in a position where meeting our own needs is proving exceptionally challenging and are therefore unable to assist with meeting any of Crawley's unmet needs.

With regards to your emerging Duty to Cooperate Statement, we have not identified any issues beyond those already mentioned. Crawley and Epsom & Ewell both face

challenges in meeting their identified developments needs and we will continue to engage on this matter, where relevant, via the channels already in place (e.g. through the Gatwick Diamond meetings and/or direct engagement via the Duty to Cooperate).

Should you have any questions in relation to the above, please do not hesitate to contact me and I wish you all the best with your forthcoming regulation 19 consultation.

Yours Sincerely

Justin Turvey

Interim Head of Place Development

From: RE: Crawley Borough Local Plan: Duty to Cooperate - Guildford Borough Council [UNC]

To: 19 April 2023 10:03:41

Cc: Subject: Date:

Dear Elizabeth,

Thank you for your letter and request regarding whether Guildford borough is able to assist Crawley in meeting its unmet needs.

By means of context in terms of our authority's position, Guildford adopted the Local Plan: strategy and sites in April 2019. This plan allocates sufficient homes to meet Guildford's full OAN with an appropriate level of supply over and above the minimum requirement to ensure that the OAN can actually be delivered over the plan period and a rolling five year land supply can be maintained. The provision of headroom that is included in the plan has been tested through the High Court and found to be justified. It is important to stress that this is not surplus supply and cannot therefore contribute towards meeting unmet needs from elsewhere.

If it can be successfully demonstrated that the constraints within Crawley are such that OAN cannot be met within your borough, then duty to cooperate should be used to explore the extent to which unmet needs can be met elsewhere.

In the context of the above, and your request, Guildford borough is unable to meet any unmet housing need from Crawley. In any case, our Strategic Housing Market Assessment finds limited, if any, functional links between Guildford and Crawley and concludes we sit within different housing market areas. We consider that if unmet needs do need to be met elsewhere then in the first instance this should be directed to local authorities within your housing market area.

We wish you well with your upcoming consultation.

Kind regards,

Riaan van Eeden MRTPI Principal Policy Officer Planning Policy

**Guildford Borough Council** 

<u>Twitter | Facebook | Instagram</u>

### **Register for MyGuildford**

To get your personalised access to a range of our services in one place <u>register for your MyGuildford account on our website</u>

#### Work for us!

Find all of our jobs and volunteering roles on our website

#### What's on in Guildford and list your event for FREE

Plan your visit to Guildford and list your events for free on the Visit Surrey website

**Sent:** 14 April 2023 10:42

To: Planning Policy < Planning Policy@guildford.gov.uk >

Subject: Crawley Borough Local Plan: Duty to Cooperate - Guildford Borough Council

Dear Sir/Madam,

You will be aware that the Crawley Borough Local Plan 2024-2040 was recently approved at Full Council for its Publication Consultation (Regulation 19) and Submission for Examination. The formal public consultation is scheduled to commence on Tuesday 9 May 2023.

Please find attached the emerging Duty to Cooperate Statement which has been updated to support the Local Plan consultation. I would be grateful if you are able to check through this document and let me know if there are any factual corrections you would like me to make before it is made publicly available. Please do also let me know if it contains anything which is of concern to you. For your information, I have also attached a draft Unmet Needs Topic Paper, which will also be published to support the Local Plan consultation. Similarly, please do let me know if you have any comments or changes you need me to make.

For both of these documents, I will need any comments back by **Friday 28 April 2023** at the latest, to be able to take it into account for the consultation versions.

In addition, please find attached a letter from Crawley Borough Council to your authority setting out Crawley's unmet needs, and requesting a response in relation to the potential for meeting these needs. A formal response to this letter, along with any formal detailed comments you have on the above mentioned documents, can occur any time until the close of the Regulation 19 consultation, either for a further conversation/agreement as part of the Duty to Cooperate or as your formal representations (consultation is due to close on 20 June 2023).

I look forward to hearing from you. Please do not hesitate to contact me for any clarification on the above or attached.

Kind Regards Elizabeth

Elizabeth Brigden Planning Policy Manager

Crawley Borough Council

www.crawley.gov.uk/planning

\*



Elizabeth Brigden Planning Policy Manager, CBC Via email only

Our ref: DTC/CBC Your ref: CBLP/DTC

19 April 2023

Dear Elizabeth,

# Crawley Borough Local Plan: Duty to Cooperate - Horsham District Council

Thank you for your email dated 14<sup>th</sup> April 2023 in relation to the Crawley Borough Local Plan (CBLP) and the Duty to Cooperate.

As you allude to in your email, HDC is in its pre-election period and therefore at this time it is not possible for the authority to provide a formal response to the matters raised in the email and related documentation. As such, this is an officer-level response. A more comprehensive response will be provided on your Regulation 19 Local Plan during the publication period. Additionally, some of the documents submitted are very detailed and it is not possible for us to thoroughly review in such a short time period. Therefore, further comments may be made upon further review as part of the Regulation 19 response.

### Unmet overall housing needs

Firstly, though we have commented on previous drafts of the CBLP that CBC should undertake work to look at whether it can increase the amount of planned development to occur within its urban area (which we shall review during the upcoming Regulation 19 publication), we recognise that CBC is a constrained authority. Therefore, and in the context of rising housing needs in CBC and across the region, we accept that it is very unlikely that CBC could be in a position to meet its own needs in full.

We therefore note the request for HDC to assist in meeting CBC's unmet needs through the Horsham District Local Plan. You will know that meeting unmet needs has been a regular theme in discussions, both on a bilateral basis and during work done at a wider scale – such as at the North West Sussex (NWS) Housing Market Area (HMA) level. You will also know, as is recognised in the documentation, that the Horsham District Planning Framework's housing requirement was increased by 150 homes per year to assist with unmet needs in Crawley.

We have engaged positively with yourselves during the preparation of our respective new Local Plans to understand your position and to assist in addressing unmet needs. As a consequence of this engagement, we indicated in our draft Regulation 19 Local Plan (July 2021) that was considered by our Cabinet, that we would look to meet half of your reported (at that time) unmet overall housing needs – equating to 193 homes per year.

However, you are aware that July 2021 of the Local Plan did not progress to a Regulation 19 publication period. Initially this was because of an unexpected alteration to the NPPF necessitating immediate changes to strategic site policies. More fundamentally, the implications of the September 2021 Natural England Position Statement on water neutrality

has meant that HDC has not been able to make available a Local Plan for a Regulation 19 publication period.

In relation to water neutrality, we have worked very effectively together and developed a joint evidence base with partner authorities, drafted a joint policy and are working closely to set up a water offsetting scheme which developers could access to demonstrate water neutrality in new development. All of this work, as well a shared commitment to future joint working, will be outlined in the Joint Water Neutrality Topic Paper and the Water Neutrality Statement of Common Ground that we both wish to see finalised and published in short order.

As part of the joint water neutrality work, we have shared with you details of our emerging housing trajectory for our Local Plans, which reflects the impact of the water neutrality constraint and takes account of the reduction in permissions granted in the last 18 months. You therefore are aware that the current water neutrality evidence base indicates that we could deliver a Local Plan that averages 800 homes per year when accounting for development elsewhere in the Sussex North Water Resource Zone, including within Crawley Borough. Given that the standard method indicates that the starting point for our Local Plan should be 911 homes per year, if we were to deliver a Local Plan on the basis of an average of 800 homes per year, we would be unable to meet our needs in full. Accordingly, based on the circumstances that HDC find ourselves in, we can therefore not commit to meeting any part of the unmet overall housing needs of CBC at this time.

Despite the above, we recognise that we share a common primary housing market and, alongside Mid Sussex District Council (MSDC), we will continue to explore meeting unmet needs across the NWSHMA, recognising that the situation in relation to water neutrality is expected to be resolved in the future. In addition, a Statement of Common Ground is expected to be finalised soon between the NWSHMA authorities in relation to housing, which will make clear our collective desire to ensuring that needs in the NWSHMA are fully addressed.

### **Edge of Crawley sites**

We note mention of sites on the edge of Crawley in your documentation and their potential ability to accommodate Crawley's unmet needs in relation to overall unmet housing needs and affordable housing.

To make clear, whilst HDC is considering a large site on the edge of Crawley (known either as West of Crawley or West of Ifield), no formal decision has been made as to whether propose this site as an allocation in our emerging Local Plan. However, as the development of the site could have cross boundary impacts, we have worked with yourselves and shared information relating to the proposal.

Should the proposal come forward as an allocation in our Local Plan, we will continue with this ongoing engagement to ensure that impacts of development and the needs of Crawley Borough (including consideration of affordable housing needs) can be considered. However, as no decision has been made to allocate this site, we cannot comment more specifically on this issue at the current time.

As stated earlier in this letter, HDC cannot demonstrate that it can meet its own overall housing needs in full. At this stage therefore we would not expect to be able to apportion part or all of the amount of development that could potentially be delivered at West of Ifield (or indeed any other proposed allocation) to meeting Crawley's unmet overall housing needs. This is in line with the prioritisation that will be set out in the NWSHMA Statement of Common Ground on housing. We will however keep this matter under review taking account of the impacts and solutions to water neutrality.

#### **Other Matters**

We are happy to discuss self and custom building housing as part of future duty to cooperate discussions. As with other elements, we are not however in a position to commit to meeting needs of other authorities as we may not be in a position to meet our own unmet needs.

The table relating to paragraph 3.1.7 of Topic Paper 1: Unmet Needs identifies that our new Local Plan period will be 2024-2040. Given the recent delay to our Local Plan preparation, we do not currently have a specified plan period and thus, this should be recorded as unknown. If there are other references to our plan period in the rest of the documentation, this should similarly be recorded as unknown. We will of course advise you of our plan dates once these are confirmed.

As officers, we recognise that the close and constructive working between authorities have been beneficial and can confirm that we will seek to maintain this relationship as our Local Plans advance towards adoption. It is unfortunate that we are not able to provide certainty in our response to the matters identified in your letter at this time. We are hopeful that, following the upcoming elections and in response to your formal Regulation 19 publication period, the Council will be in a better position to provide a more detailed reply.

I hope that the letter is clear. If you require clarification, please contact Tal Kleiman, Senior Planning Policy Officer on 01403 215213 or tal.kleiman@horsham.gov.uk in the first instance.

Yours sincerely,

Catherine Howe

Head of Strategic Planning



18 April 2023

Clem Smith
Head of Economy and Planning
Crawley Borough Council
Town Hall
The Boulevard
Crawley
West Sussex RH10 1UZ

Dear Mr Smith,

Thank you for your letter of 14 April 2023. Please find below answers to your specific questions.

Can Mole Valley District Council take Crawley Borough Council's unmet housing need? Mole Valley District Council (MVDC) submitted its Local Plan in February 2022 and so has been under examination for over a year. In December 2022, the Inspector issued her post-hearing comments and advised MVDC that it could progress the plan to a Main Modifications consultation. For the time being, however, the examination is paused until the national policy picture is clearer with regard to Green Belt release. Therefore, at this time in the plan preparation cycle, MVDC would be unable to take any unmet need from any other authority.

Even if MVDC were at an earlier stage in the plan preparation cycle, it would be unable to meet unmet housing need from other authorities. 77% of MVDC's area is designated as either Green Belt or Area of Outstanding Natural Beauty. The built-up area only comprises 11% of the area and the two principal towns, Leatherhead and Dorking, are historic market towns with significant and extensive heritage constraints limiting development to little more than very gentle densification. As a result of these constraints, MVDC's draft local plan, as submitted, is only meeting 75% of its own need before it considers need from outside its borders.

# Can Mole Valley District Council take Crawley Borough Council's unmet affordable housing and self and custom-build house need?

MVDC's stage in the plan-making cycle precludes it from being able to take unmet need.

As regards affordable housing in particular, on its submitted plan, MVDC can only just meet its affordable housing need and that relies on a number of 100% schemes. In respect of self- and custom-build housing, MVDC has permitted sufficient one-bedroom properties to meet its need with little leeway.

Finally, MVDC considers that the Statement of Common Ground, as signed on 25 January 2021, remains valid and is not in need of updating.

I hope this sets out MVDC's position clearly and I am sorry MVDC cannot be of more assistance.

Yours sincerely,

D Clarke

Duncan Clarke Planning Policy Manager Mole Valley District Council

# **Planning Policy**

Date: 28/04/2023

Dear Strategic Planning,

# Crawley Borough Submission draft Local Plan 2024 - 2040: Duty to Cooperate

Thank you for your letter dated 14 April 2023 and for presenting the opportunity to comment on your Draft Duty to Cooperate Statement (May 2023), and the Draft Unmet Needs and Duty to Cooperate Topic Paper (May 2023).

It is understood that the Crawley Borough Local Plan 2024-2040 Reg 19 will commence formal consultation on May 9<sup>th</sup> which Reigate & Banstead wish to be consulted on. The comments presented here are strictly on the Draft Duty to Cooperate Statement and the Draft Unmet Needs and Duty to Cooperate Topic Paper.

Within the Draft Unmet Needs and DtC Topic Paper, paras 2.1.3 – 2.1.4 state that Crawley function in the identified housing market area of Northern West Sussex (NWS) which extends northwards to Reigate and Banstead to a lesser degree, in Horley. It is important to note that Reigate and Banstead Borough Council (RBBC) as a whole, operate in the East Surrey housing market and differ to functioning wholly in the NWS housing market area and would like to see that reflected in the wording.

We fully appreciate Crawley Borough Council (CBC) developing the Statement of Common Ground with us in 2021 and our position has not notably altered since this agreement. RBBC are dedicated to assist CBC in the strategic cross boundary issues including unmet housing need, although as our adopted Local Plan states, RBBC does not seek to meet a specified quantum of CBC's unmet need. This is reflected in the Statement of Common Ground agreed by both parties in 2021, with note to RBBC not in a position to meet any of CBCs unmet housing need. It's also understood that both authorities will each seek to meet their own need for additional Traveller provision.

The Crawley Draft Duty to Cooperate Statement correctly identifies RBBC in the numerous groups and partnerships, including Gatwick Diamond Local Authorities group. It is appreciated that our duty to cooperate exists outside of these groups on a bespoke basis. RBBC's Development Management



Plan (DMP) allocation HOR9, Horley Strategic Business Park, is committed to meet strategic

employment needs, which is identified by CBC to meet a significant proportion of Crawley's identified

office needs. RBBC remain committed to working with Crawley on this basis but would like to

emphasise the allocation is for B1a purposes with limited B1b, B1c, B8, and non-B Class uses

including appropriate airport-related Sui Generis uses. As part of the Gatwick Diamond Local

Authorities group, RBBC is committed to providing jobs for the wider area as stated in para 1.4.11 of

the Crawley Draft Duty to Cooperate Statement, however it fails to mention that RBBC's priority must

be the needs of the borough.

Just a minor amendment within the Draft Duty to Cooperate Statement that you may want to consider

in para 3.3.11 where it is perhaps missing the word 'supply', after the words 'anticipated to', when

referring to the HOR9 employment floor space.

On matters of flooding, in particular to the cross-boundary flooding issues, RBBC will continue to work

cooperatively to resolve the water stress constraints our two authorities face. The output of the

Gatwick Sub-Region Water Cycle Study jointly commissioned in 2020 being one example of how we

can successfully work together to assess the water impacts.

As part of the Gatwick Joint Local Authorities Group and Gatwick Officers Group, RBBC will continue

to work with CBC in coordinating responses to Gatwick Airport DCO, including issues around:

landscape, housing, infrastructure, noise pollution, flooding, employment, etc. The implications of the

DCO have considerable constraints to both our boroughs and so RBBC are happy to continue

working with CBC in a cooperative way.

Overall, RBBC do not find any significant conflict or errors in both the Draft Duty to Cooperate

Statement and the Draft Unmet Needs and Duty to Cooperate Topic Paper. We look forward to

engaging in your upcoming Borough Local Plan 2024-2040 Reg 19 consultation after May 9th, and we

look forward to our continuing duty to cooperate.

Yours Sincerely,

Anheu Bason

**Andrew Benson** 

Head of Planning

Reigate & Banstead Borough Council 28 April 2023

2



05 May 2023

Elizabeth Brigden
Planning Policy
Crawley Borough Council

By email only

Dear Elizabeth

# Crawley Borough Submission draft Local Plan 2024 - 2040: Duty to Cooperate

Thank you for your letter dated 14 April 2023 about the progression of your Local Plan and identified unmet needs for homes.

The SDNPA is at the earliest stages of starting its Local Plan Review (LPR). The timetable for the Local Plan Review was most recently agreed at our full National Park Authority meeting on 14 December 2022. An evidence study of development need has been commissioned. In addition, a call-for-sites for development, biodiversity net gain offsetting, nutrient offsetting and renewable energy was carried out in Summer 2022; assessments of these sites are underway.

Paragraph 176 of the NPPF states that national parks have the highest status of protection in relation to landscape and scenic beauty. The NPPF also states that the scale and extent of development within all these designated areas should be limited. The PPG also says national parks "are unlikely to be suitable areas for accommodating unmet needs from adjoining (non-designated) areas" (Paragraph: 041 Reference ID: 8-041-20190721). Paragraph 28 of the National Parks Vision and Circular 2010 says the Authorities' primary responsibility is to deliver their statutory purposes, and in achieving sustainable development, helping rural communities in particular to thrive. Furthermore, Section 62 of the Environment Act 1995 requires all relevant authorities, including Crawley Borough Council, to have regard to the purposes of the National Park. It is therefore unlikely that the South Downs National Park will be able to accommodate any unmet need arising in Crawley Borough outside the National Park.

We can confirm that we are committed to continued liaison and joint working towards achieving effective outcomes and we wish you well with the progression of your Local Plan. If you have any questions about the content of this letter, please do not hesitate to contact me.

Yours sincerely

Claire Tester

Planning Policy Manager

Claire.Tester@southdowns.gov.uk



Ms Elizabeth Brigden By email

Nichola Watters Head Of Planning Policy, Economy & Climate Change

Dear Ms Brigden,

# Re: Crawley Borough Submission draft Local Plan 2024 - 2040: Duty to Cooperate

Thank you for your letter dated 14 April 2023 in relation to the Crawley Borough Local Plan 2024 -2040 that was approved for publication and submission at its Full Council meeting held on 22 February 2023. It is noted that the public consultation is taking place for a 6-week period and commenced on Tuesday 9 May until Tuesday 20 June 2023. In addition, within this letter, there was a formal request as to whether Wealden District Council (WDC) could play a role in assisting Crawley Borough Council (CBC) in addressing identified unmet development needs under the Duty to Cooperate provisions.

The formal request set out in your letter refers to WDC accommodating some, or all of CBCs unmet housing needs, which amounts to 7,050 dwellings over the proposed Plan period (2024 - 2040). It was stated in your letter that you estimate at the time of writing that there is sufficient land within CBCs administrative boundaries to build a minimum of 5,030 dwellings, or approximately 42% of CBCs housing need within the borough. Our response to this request is set out below.

## **Background**

Following a letter from the Planning Inspectorate relating to stage one of the Examination in Public (EiP) process in 2019, WDC withdrew the Draft Wealden Local Plan (January, 2019) following a Full Council meeting held on 19 February 2020. The Council has since adopted an updated Local Development Scheme (LDS)<sup>1</sup> in July 2020 and has commenced work on a new local plan, including undertaking an eightweek early consultation<sup>2</sup>, which concluded on 18 January 2021. The next formal stage in the plan making process will be the Regulation 18 consultation on a



<sup>1</sup> WDC Local Development Scheme 2020-2023

<sup>2</sup> Wealden Local Plan - Direction of Travel Consultation

Draft Local Plan. The Regulation 18 consultation has been delayed in part due to the confirmation that Government was to consult on the 'Levelling-up and Regeneration Bill: reforms to national planning policy', which it did in December 2022. The Council responded to this<sup>3</sup> and the Government has indicated that it would respond to this consultation feedback by spring 2023, publishing the NPPF revisions as part of this. WDC feels it is prudent to plan for the basis of an updated NPPF in later spring. Given the above, we are likely to publish our Regulation 18 Local Plan for consultation in late summer/early autumn 2023, which will cover both proposed site allocations and development management policies. The Council has not formally updated its LDS as this is subject to the actual timing of the NPPF updates and extent of what may be proposed and so at this point the exact timing remains uncertain.

As part of our early work on a new local plan, we have progressed work on the Strategic Housing and Economic Land Availability Assessment (SHELAA) and have undertaken a 'call for sites'. The 'call for sites' ran from 1 June 2020 to 10 August 2020, however, we have continued to accept new sites to our SHELAA throughout the plan-making process. We have mapped these sites and we have made all of the sites submitted publicly available via our online mapping system. However, we have not yet finalised the review of our existing SHELAA sites. We cannot therefore confirm the suitability or capacity of the sites submitted for growth at this stage. This means that we are not able to confirm whether we have the land available to deliver our own housing growth or indeed any unmet needs from other local authorities including CBC.

Wealden District is a highly constrained authority with over 53%<sup>4</sup> of the district being located within the High Weald Area of Outstanding Natural Beauty (AONB), predominantly in the northern part of the district. The district also contains part of the South Downs National Park (SDNP), with over 7% of the district falling within the National Park area. Thus together, the High Weald AONB and the SDNP cover some 60% of the district, in formal recognition of its landscape quality<sup>5</sup>. The local authority area also contains the Ashdown Forest Special Area of Conservation (SAC) and Special Protection Area (SPA) and the Pevensey Levels SAC and Ramsar site that are European / internationally designated biodiversity sites. Almost 10% of the district is covered by these sites alongside other Sites of Special Scientific Interest (SSSI)<sup>6</sup>. There are a number of other notable constraints in the district such as infrastructure provision (particularly major highway constraints and required improvements), Ancient Woodland and land that falls within Flood Zones 2 and 3.

In terms of the Council's own housing needs requirement, under the current 'standard method' described in paragraph 61 of the National Planning Policy Framework (NPPF) (July, 2021), this equates to 1,200 dwellings per annum (dpa). Over a twenty-year plan period, this equates to a total of 24,000 dwellings to be delivered, excluding any potential unmet housing needs of other neighbouring local

<sup>3</sup> Wealden District Council Response to the 'Levelling-up and Regeneration Bill: reforms to national planning policy', March 2023

<sup>4</sup> The High Weald AONB Management Plan 2019-2024

<sup>5</sup> WDC Core Strategy Local Plan. Adopted February 2013

<sup>6</sup> It is noted that the some of these SSSIs are located within the High Weald AONB also.

authorities. The Council will aim to meet its own housing needs through its new local plan, but given the constraints listed above, whether we can meet our own needs will need to be tested through the Council's local plan process, including its evidence base that we are still progressing. We are part way through this process, and we are therefore unable to confirm at this time whether we can meet our own housing needs. A key element of our local plan evidence will be transport modelling and testing options to assess the capacity of different locations for growth, which we are undertaking in partnership with all East Sussex local authorities.

# Consideration of Unmet Housing Need from Crawley Borough Council (CBC)

# Housing Market Area (HMA)

The Wealden Local Housing Needs Assessment (LHNA)<sup>7</sup> was published in August 2021. The previous Wealden Strategic Housing Market Assessment<sup>8</sup> (August 2016) took a Wealden centric view of the Housing Market Area (HMA), and identified one large HMA which covered Wealden, Mid-Sussex District Council, Lewes District Council, Eastbourne Borough Council, Rother District Council and Tunbridge Wells Borough Council.

However, the latest LHNA report for WDC (August, 2021) concludes that Wealden is instead overlapped by a number of different HMAs, which cross and fall within the district boundary in several locations. The Wealden LHNA confirms that the migration analysis undertaken identified that Wealden has close links to Eastbourne and to a lesser degree with Tunbridge Wells and Lewes. In terms of the commuting analysis, this illustrates the main commuting routes for Wealden residents are to Eastbourne, Tunbridge Wells, Lewes and Mid Sussex. In terms of the LHNA conclusions, it is only suggested that a small, predominantly rural part of Wealden (incorporating Forest Row) to the northwest of the district overlaps with the Northern West Sussex HMA and this HMA only incorporates 6% of Wealden's own population or around 2% of the overall HMA population.

The latest information on the HMA for Crawley Borough Council was identified in the Northern West Sussex Strategic Housing Market Assessment (November, 2019)<sup>9</sup> that confirms that evidence continues to support the definition of a Northern West Sussex HMA which is comprised, as a best fit to local authority boundaries, of Crawley, Horsham and Mid Sussex. It is recognised however that there is some evidence of an overlap with other local authorities, albeit Wealden is not specifically defined in this study, and this more relates to Surrey authorities to the north and the Coastal West Sussex HMA (that incorporates parts of Lewes District and Mid Sussex District).

Given the above, the evidence shows a limited interaction between Wealden and Crawley in terms of those linkages. In addition, the administrative boundary of CBC is not shared with WDC and it is considered that the linkages shown in Wealden's LHNA with the Northern West Sussex HMA are likely to stem from Mid Sussex District (particularly, East Grinstead) rather than Crawley.

<sup>7</sup> Wealden Local Housing Needs Assessment. August 2021.

<sup>8</sup> WDC Strategic Housing Market Assessment (SHMA), August 2016

<sup>9</sup> Northern West Sussex Strategic Housing Market Assessment (November, 2019)

As noted above, the overlap with Northern West Sussex HMA in Wealden is limited to a rural area that includes Forest Row, and whilst not wishing to pre-empt the Local Plan process, it is considered that there will likely be only very limited opportunities for further growth, given the constraints in that location that includes the High Weald AONB, flood risk and the Ashdown Forest SPA. The growth of other sustainable settlements within the south of Wealden District, such as Uckfield, Hailsham or other settlements on the outskirts of Eastbourne (i.e. Polegate, Stone Cross, Willingdon, Westham) also fall outside of the Northern West Sussex HMA. Given this, any growth in these locations are unlikely to fulfil the housing needs of CBC specifically.

Wealden is influenced by a number of larger towns close/adjacent to its administrative boundaries. In particular, the evidence shows that the southern part of Wealden has a particularly strong relationship with Eastbourne. Eastbourne Borough has a number of constraints including flood risk, heritage and significantly their administrative boundaries that tightly surround the existing urban area and we have entered into early discussions as to whether it will be possible to meet some, or all of Eastbourne's housing/employment needs. Eastbourne Borough Council have formally requested whether WDC is able to take some or all of their housing and employment needs. These discussions will be progressed as we progress through the respective local plan productions.

# Sustainability of New Development

Paragraph 73 of the NPPF (July, 2021) states that 'the supply of large numbers of new homes can often be best achieved through planning for larger scale development, such as new settlements or significant extensions to existing villages and towns, provided they are well located and designed, and supported by the necessary infrastructure and facilities (including a genuine choice of transport modes)'. Paragraph 105 of the NPPF (July, 2021) states that 'significant development should be focused on locations which are or can be made sustainable, through limiting the need to travel and offering a genuine choice of transport modes'. Given our comments earlier regarding the constraints of Forest Row (which is located within the Northern West Sussex HMA), it is considered, on sustainability grounds alone, it would be better to address unmet development needs of CBC within and/or adjacent to large regional centres, where jobs, sustainable transport links and retail are largely located. This would be in line with national planning policy on this matter. Substantial development away from these areas, particularly within the High Weald AONB designation, in a rural area, would be considerably less sustainable and may exacerbate existing out-commuting patterns from Wealden District.

## Infrastructure

WDC, as part of its local plan process will also need to consider its existing infrastructure constraints and to test how and where we can accommodate growth, including the strategic road network. It is not yet known whether WDCs own development needs can be met through its existing infrastructure and/or what new infrastructure is required to deliver growth in the longer term.

As part of our local plan production, we are working with East Sussex County Council and other local authority partners (Eastbourne, Rother, the South Downs National Park Authority, Lewes and Hastings) to test growth options, specifically in relation to existing road networks. A countywide transport model has been devised for this purpose. We will also need to consider as part of our growth strategy whether an offline A27 and indeed whether other mitigation at key junctions or roundabouts will be required to support growth. RIS2 was published in March 2020 and identifies further work that will be undertaken in order to progress developing proposals for the A27 between Lewes and Polegate as a potential pipeline scheme for construction between 2025 and 2030. We will need further clarification as to the potential of this scheme in order to inform housing delivery and options for delivery. In the meantime, we are waiting to hear the outcome of a Major Road Network (MRN) bid to support the delivery of a number of junction improvements for the A22/A27 to facilitate growth. We hope to know more on this shortly.

#### Conclusions

WDC has identified a number of issues above that demonstrate that meeting our own housing requirement will be challenging and this will need to be tested through the local plan process. Once we have understood this, we will then be in a position to consider whether we can meet any unmet needs from adjacent local authorities.

Paragraph 24 of the NPPF (July, 2021) confirms that 'local planning authorities are under a duty to cooperate with each other, and with other prescribed bodies, on a strategic matter that *cross administrative boundaries*' (our emphasis). Furthermore, paragraphs 11 and 35(a) of the NPPF (July, 2021) talks directly to the unmet needs from 'neighbouring areas'. As noted elsewhere, WDC does not share an administrative boundary with CBC and we are therefore under no obligation to consider such matters between the authorities.

However, turning to your specific request, we are clear that given the geography of the Northern West Sussex HMA and the physical distance from Crawley, the options for WDC to take some or all of this need would be less sustainable than the alternative of delivering this growth either within the CBC area or its adjoining authorities. Put simply, any solution would either be to build in a rural part of WDC in an unsustainable location, within the High Weald AONB, or to seek to build outside the small, shared element of the HMA, thereby not meeting the needs of CBC residents.

Given the above, WDC would not be able to commit at this stage of its plan-making process that it could deliver the suggested amount of unmet housing needs of CBC. However, the Council is developing its evidence base for its new Local Plan and will naturally consider any changes to its evidence base as it progresses through the relevant plan-making stages.

I trust that the above comments are helpful and clear at this stage. If you have any further queries, then please do not hesitate to contact us.

Yours sincerely,

**Nichola Watters** 

Head of Planning Policy, Economy and Climate Change